## BOARD OF TRUSTEES OF THE COULTHARD LEVEE DRAINAGE DISTRICT LOCATED IN POTTAWATTAMIE AND HARRISON COUNTY IOWA BOARD OF SUPERVIORS' HEARING ROOM POTTAWATTAMIE COUNTY COURTHOUSE 227 SOUTH 6TH STREET COUNCIL BLUFFS, IOWA 51501

**Please note:** 

You may participate in this meeting via: - In person: Limited number of attendees allowed in Board Hearing Room due to Governor's self-distancing order - YouTube, at: <u>https://www.youtube.com/channel/UCeP9ZQIBgMpuSyOprlyMl6g</u> - Telephone Conference call: (712) 328-5848

## Tuesday, October 5, 2021

### **Agenda**

9:55 A.M. – Approval of minutes regarding Coulthard Levee District meeting from August 31, 2021.

Coulthard Levee-Board of Trustees of the Coulthard Levee Drainage District to approve and authorize the current deadline for construction of the Coulthard Levee is December 31, 2021. Due to delays resulting from negotiations with the Fish & Wildlife Service regarding levee height, that completion date is not achievable. The Coulthard Levee District therefore requests that the completion deadline be extended to November 1, 2022.

# Consent Agenda

#### September 28, 2021

#### MET IN REGULAR SESSION

The Board of Supervisors met in regular session at 10:00 A.M. All members present. Chairman Belt presiding.

#### PLEDGE OF ALLEGIANCE

#### 1. CONSENT AGENDA

After discussion was held by the Board, a Motion was made by Wichman, and second by Schultz, to approve:

- A. September 21, 2021, Minutes as read.
- B. Jail Employment of Hunter Dysart and Logan Melby as Detention Officer
- C. Veteran Affairs Employment of Randall L. Markel as part time Case Worker I.
- D. Medical Examiner Employment of Kristin Aliano as Part Time Medical Examiner Investigator.

#### UNANIMOUS VOTE. Motion Carried.

#### 2. SCHEDULED SESSIONS

Motion made by Shea, second by Grobe, to approve Project Agreement 2022-P-007 with the Iowa DOT for Bridge Reconstruction at G12 (DeSoto Avenue) over I29 and the associated approach pavement. UNANIMOUS VOTE. Motion Carried

County Engineer John Rasmussen appeared before the Board to discuss the Petitions received for Leisure Avenue Secondary Roads Assessment District and Honeysuckle Road Secondary Roads Assessment District. Discussion only. No action taken.

Motion by Shea, second by Grobe, to appoint Dr. Tana Perry to the Board of Health to serve out remainder of vacated term. UNANIMOUS VOTE. Motion Carried

Motion by Shea, second by Grobe, to approve and authorize Board to sign Architect Agreement with Alley-Poyner for new Public Health Facility. UNANIMOUS VOTE. Motion Carried

After discussion was held by the Board, motion by Schultz, second by Shea, to approve and authorize Chairman to sign Access Agreement for City of Council Bluffs Brownfield Assessments. UNANIMOUS VOTE. Motion Carried

#### **3. OTHER BUSINESS**

Motion made by Schultz, second by Shea, to approve and authorize Board to sign **Resolution No. 103-2021**, a Resolution to Approve Pottawattamie County's amendment to current county budget for FY2021-22.

#### **RESOLUTION NO. 103-2021**

WHEREAS, there were necessary expenses incurred in several county departments, causing the budget of that department to exceed 100% of costs; and

WHEREAS, the Auditor, Secondary Roads, Board of Supervisors, and Nondepartmental have exceeded their Budget due to said necessary expenditures; and

**WHEREAS**, the Amendment to the Fiscal Year 2021/22 Budget for the Auditor, Secondary Roads, Board of Supervisors, and Nondepartmental shall be substantially as follows:

DEPT #	<b>Revenue Amount</b>	Expense Amount
99	\$ 1,905,000	\$ 1,905,000
99	\$ 12,000,000	\$ 12,000,000
99	\$ 5,955,000	\$ 5,955,000
99	\$ 86,639	\$ -
99	\$ 491,080	\$ -
99	\$ -	\$ 254,951
99	\$ -	\$ 838,667

Total	\$ 20,437,719	\$ 20,953,618
01	\$ 4,172,805	5,920,644
01		7,500,000
Total	\$ 4,172,805	13,420,644
20		1,200,000
20		1,150,000
Total		2,350,000
02		62,379
Total		\$ 62,379
	\$ 24,610,524	\$ 36,786,641

WHEREAS, the Board of Supervisors desires to allow those expenditures, and no tax increase will occur due to these expenditures; and

**WHEREAS**, the public had due notice of the Budget Amendment Hearing held on September 21,2021, and at the hearing, due time was allowed for objections to any and all portions of the amended budget.

**NOW, THEREFORE BE IT RESOLVED**, that the Board of Supervisors of Pottawattamie County, hereby amends the Fiscal Year 2021/22 budget.

#### Dated this 28th day of September, 2021.

ROLL CALL VOTE			
	AYE NAY	ABSTAI	N ABSENT
0	0	0	0
0	0	0	0
0	0	0	0
0	0	0	0
0	0	0	0
	0 0 0	AYE         NAY           O         O           O         O           O         O           O         O           O         O           O         O	AYENAYABSTAINOOOOOOOOOOOOOOO

Roll Call Vote: AYES: Belt, Wichman, Grobe, Schultz, Shea. Motion Carried.

Motion made by Wichman, second by Shea, to approve and authorize Board to sign **Resolution No. 104-2021** entitled: Resolution Appointing Paying Agent, Bond Registrar, and Transfer Agent, Approving the Paying Agent and Bond Registrar and Transfer Agent Agreement and Authorizing the Execution of the Agreement.

#### **RESOLUTION NO. 104-2021**

#### RESOLUTION APPOINTING UMB BANK, N.A. OF WEST DES MOINES, IOWA, TO SERVE AS PAYING AGENT, BOND REGISTRAR, AND TRANSFER AGENT, APPROVING THE PAYING AGENT AND BOND REGISTRAR AND TRANSFER AGENT AGREEMENT AND AUTHORIZING THE EXECUTION OF THE AGREEMENT

**WHEREAS**, \$5,955,000 General Obligation Local Option Sales and Services Tax Bonds, Series 2021C, dated October 12, 2021, have been sold and action should now be taken to provide for the maintenance of records, registration of certificates and payment of principal and interest in connection with the issuance of the Bonds; and

**WHEREAS**, this Board has deemed that the services offered by UMB Bank, N.A. of West Des Moines, Iowa, are necessary for compliance with rules, regulations, and requirements governing the registration, transfer and payment of registered bonds; and

**WHEREAS**, a Paying Agent, Bond Registrar and Transfer Agent Agreement (hereafter "Agreement") has been prepared to be entered into between the County and UMB Bank, N.A.

## NOW, THEREFORE, BE IT RESOLVED BY THE BOARD OF SUPERVISORS OF POTTAWATTAMIE COUNTY, STATE OF IOWA:

1. That UMB Bank, N.A. of West Des Moines, Iowa, is hereby appointed to serve as Paying Agent, Bond Registrar and Transfer Agent in connection with the issuance of \$5,955,000 General Obligation Local Option Sales and Services Tax Bonds, Series 2021C, dated October 12, 2021.

2. That the Agreement with UMB Bank, N.A. of West Des Moines, Iowa, is hereby approved and that the Chairperson and Auditor are authorized to sign the Agreement on behalf of the County.

#### Dated this 28th Day of September, 2021.

	ROLL CALL VOTE				
		AYE	NAY	ABSTAIN	ABSENT
Scott A. Belt, Chairman	_	0	0	0	0
Tim Wichman	_	0	0	0	0
Lynn Grobe	_	0	0	0	0
Justin Schultz	_	0	0	0	0
Brian Shea	_	0	0	0	0
ATTEST:					

Melvyn Houser, County Auditor

#### Roll Call Vote: AYES: Belt, Wichman, Grobe, Schultz, Shea. Motion Carried.

Motion made by Schultz, second by Shea, to approve and authorize Board to sign **Resolution No. 105-2021** entitled: Resolution authorizing and providing for the issuance, and levying a tax to pay the Bonds; Approval of the Tax Exemption Certificate and Continuing Disclosure Certificate.

#### **RESOLUTION NO. 105-2021**

#### RESOLUTION AUTHORIZING AND PROVIDING FOR THE ISSUANCE OF \$5,955,000 GENERAL OBLIGATION LOCAL OPTION SALES AND SERVICES TAX BONDS, SERIES 2021C, AND LEVYING A TAX TO PAY SAID BONDS; APPROVAL OF THE TAX EXEMPTION CERTIFICATE AND CONTINUING DISCLOSURE CERTIFICATE

WHEREAS, the Issuer is a political subdivision, organized and exists under and by virtue of the laws and Constitution of the State of Iowa; and

WHEREAS, pursuant to notice published as required by Section 423B.9(4) of the Code of Iowa, this Board has held a public meeting and hearing upon the proposal to institute proceedings for the issuance of not to exceed \$8,000,000 of General Obligation Local Option Sales and Services Tax Bonds, and no petition for an election thereon was received, and the Council is therefore now authorized to proceed with the issuance of \$5,955,000 of General Obligation Local Option Sales and Services Tax Bonds, Series 2021C (the "Bonds"); and

WHEREAS, pursuant to the provisions of Chapter 75 of the Code of Iowa, the above mentioned Bonds were heretofore sold at public sale and action should now be taken to issue said Bonds conforming to the terms and conditions of the best bid received at the advertised public sale.

## NOW, THEREFORE, BE IT RESOLVED BY THE BOARD OF SUPERVISORS OF POTTAWATTAMIE COUNTY, STATE OF IOWA:

Section 1. Definitions. The following terms shall have the following meanings in this Resolution unless the text expressly or by necessary implication requires otherwise:

- "Authorized Denominations" shall mean \$5,000 or any integral multiple thereof.
- "Beneficial Owner" shall mean, whenever used with respect to a Bond, the person in whose name such Bond is recorded as the beneficial owner of such Bond by a Participant on the records of such Participant or such person's subrogee.
- "Blanket Issuer Letter of Representations" shall mean the Representation Letter from the Issuer to DTC, with respect to the Bonds.
- "Bond Fund" Shall mean the fund created in Section 3 of this Resolution.
- "Bonds" shall mean \$5,955,000 General Obligation Local Option Sales and Services Tax Bonds, Series 2021C, authorized to be issued by this Resolution.
- "Cede & Co." shall mean Cede & Co., the nominee of DTC, and any successor nominee of DTC with respect to the Bonds.

- "Continuing Disclosure Certificate" shall mean that certain Continuing Disclosure Certificate approved under the terms of this Resolution and to be executed by the Issuer and dated the date of issuance and delivery of the Bonds, as originally executed and as it may be amended from time to time in accordance with the terms thereof.
- "Depository Bonds " shall mean the Bonds as issued in the form of one global certificate for each maturity, registered in the Registration Books maintained by the Registrar in the name of DTC or its nominee.
- "Designated Project Portion" shall mean that portion of the Local Option Tax Receipts, being equal to 70% received by the County allocated under Section 15 hereof.
- "DTC" shall mean The Depository Trust Company, New York, New York, which will act as security depository for the Bond pursuant to the Representation Letter.
- "Issuer" and "County" shall mean Pottawattamie County, State of Iowa.
- "Local Option Tax" shall mean all of the tax receipts collected by the County from the local option sales and services tax imposed in accordance with Chapter 423B of the Code of Iowa and Ordinance No. 95-2, duly adopted by the Board of Supervisors of Pottawattamie County, Iowa with respect thereto, as authorized pursuant to the special election held on November 8, 1994.
- "Participants" shall mean those broker-dealers, banks and other financial institutions for which DTC holds Bonds as securities depository.
- "Paying Agent" shall mean UMB Bank, N.A., or such successor as may be approved by Issuer as provided herein and who shall carry out the duties prescribed herein as Issuer's agent to provide for the payment of principal of and interest on the Bonds as the same shall become due.
- "Project" shall mean the costs of acquisition of land and construction and equipping of county shops to service secondary roads.
- "Project Fund" shall mean the fund required to be established by this Resolution for the deposit of the proceeds of the Bonds.
- "Rebate Fund" shall mean the fund so defined in and established pursuant to the Tax Exemption Certificate.
- "Registrar" shall mean UMB Bank, N.A. of West Des Moines, Iowa, or such successor as may be approved by Issuer as provided herein and who shall carry out the duties prescribed herein with respect to maintaining a register of the owners of the Bonds. Unless otherwise specified, the Registrar shall also act as Transfer Agent for the Bonds.
- "Resolution" shall mean this resolution authorizing the Bonds.
- "Tax Exemption Certificate" shall mean the Tax Exemption Certificate approved under the terms of this Resolution and to be executed by the Treasurer and delivered at the time of issuance and delivery of the Bonds.
- "Treasurer" shall mean the County Treasurer or such other officer as shall succeed to the same duties and responsibilities with respect to the recording and payment of the Bonds issued hereunder.

Section 2. Levy and Certification of Annual Tax; Other Funds to be Used.

a) <u>Local Option Tax Receipts.</u> As set forth in Section 15 hereof, there is hereby established a Local Option Sales and Services Tax Bond Principal and Interest Fund (the "Sinking Fund") as a separate and special fund to pay principal of and interest on the Bonds and any other bonds or notes issued under Chapter 423B of the Code of Iowa. All amounts collected by the Issuer in each fiscal year as part of the Designated Project Portion of the Local Option Tax Receipts or otherwise derived therefrom shall be deposited into the Sinking Fund until the amount on deposit therein shall be equal to the total principal and interest falling due in said year on the Bonds and any other bonds or notes payable from the Local Option Tax Receipts. Money in the Sinking Fund shall be used solely for the purpose of paying principal of and interest on said Bonds.

b) <u>Levy of Annual Tax.</u> For the purpose of providing funds to pay the principal and interest of the Bonds hereinafter authorized to be issued in the event that the Designated Project Portion of the Local Option Tax Receipts are insufficient to do so, there is hereby appropriated to the Sinking Fund and levied for each future year the following direct annual tax on all of the taxable property in Pottawattamie County, State of Iowa, to-wit:

	FISCAL YEAR (JULY 1 TO JUNE 30
AMOUNT	YEAR OF COLLECTION)
\$400,760.83*	2021/2022
\$397,600.00	2022/2023
\$391,900.00	2023/2024
\$391,200.00	2024/2025
\$385,400.00	2025/2026
\$384,600.00	2026/2027
\$378,700.00	2027/2028
\$377,800.00	2028/2029
\$376,800.00	2029/2030
\$600,700.00	2030/2031
\$600,000.00	2031/2032
\$604,100.00	2032/2033
\$602,900.00	2033/2034
\$601,500.00	2034/2035
\$504,900.00	2035/2036

\* Payable from cash on hand.

c) <u>Resolution to be Filed With County Auditor</u>. A certified copy of this Resolution shall be filed with the Auditor of Pottawattamie County, Iowa and the Auditor is hereby instructed in and for each of the years as provided, to levy and assess the tax hereby authorized in Section 2 of this Resolution, in like manner as other taxes are levied and assessed, and such taxes so levied in and for each of the years aforesaid be collected in like manner as other taxes of the County are collected, and when collected be used for the purpose of paying principal and interest on said Bonds issued in anticipation of the tax, and for no other purpose whatsoever.

d) <u>Additional County Funds Available</u>. Principal and interest coming due at any time when the proceeds of said tax on hand shall be insufficient to pay the same shall be promptly paid when due from current funds of the County available for that purpose and reimbursement shall be made from such special fund in the amounts thus advanced.

Section 3. <u>Pledge of Sinking Fund.</u> Said Designated Project Portion of the Local Option Tax Receipts shall be collected each year at the same time and in the same manner as, and in addition to, all other sales taxes in and for the County, and when collected they shall be deposited into the Sinking Fund, which is hereby pledged for and shall be used only as set forth herein; and also there shall be apportioned to said fund any property taxes levied under Section 2 of this Resolution and, as a part thereof, the applicable proportion of taxes received by the County from railway, express, telephone and telegraph companies and other taxes assessed by the Iowa State Department of Revenue.

Section 4. <u>Application of Bond Proceeds</u>. Proceeds of the Bonds, other than accrued interest except as may be provided below, shall be credited to the Project Fund and expended therefrom for the purposes of issuance. Any amounts on hand in the Project Fund shall be available for the payment of the principal of or interest on the Bonds at any time that other funds shall be insufficient to the purpose, in which event such funds shall be repaid to the Project Fund at the earliest opportunity. Any balance on hand in the Project Fund and not immediately required for its purposes may be invested not inconsistent with limitations provided by law or this Resolution.

Section 5. <u>Investment of Bond Fund Proceeds</u>. All moneys held in the Bond Fund, provided for by Section 3 of this Resolution shall be invested in investments permitted by Chapter 12B, Code of Iowa, as amended, or deposited in financial institutions which are members of the Federal Deposit Insurance Corporation and the deposits in which are insured thereby and all such deposits exceeding the maximum amount insured from time to time by FDIC or its equivalent successor in any one financial institution shall be continuously secured in compliance with Chapter 12C of the Code of Iowa, as amended, or otherwise by a valid pledge of direct obligations of the United States Government having an equivalent market value. All such interim investments shall mature before the date on which the moneys are required for payment of principal of or interest on the Bonds as herein provided.

#### Section 6. Bond Details, Execution and Redemption.

a) <u>Bond Details.</u> General Obligation Local Option Sales and Services Tax Bonds of the County in the amount of \$5,955,000, shall be issued pursuant to the provisions of Section 423B.9(4) of the Code of Iowa for the aforesaid purposes. The Bonds shall be designated "GENERAL OBLIGATION LOCAL OPTION SALES AND SERVICES TAX BOND, SERIES 2021C", be dated October 12, 2021, and bear interest from the date thereof, until payment thereof, at the office of the Paying Agent, said interest payable on June 1, 2022, and semiannually thereafter on the 1st day of June and December in each year until maturity at the rates hereinafter provided.

The Bonds shall be executed by the manual or facsimile signature of the Chairperson and attested by the manual or facsimile signature of the Auditor, and impressed or printed with the seal of the County and shall be fully registered as to both principal and interest as provided in this Resolution; principal, interest and premium, if any, shall be payable at the office of the Paying Agent by mailing of a check to the registered owner of the Bond. The Bonds shall be in the denomination of \$5,000 or multiples

thereof. The Bonds shall mature and bear interest as follows:

Principal Amount	Interest Rate	Maturity June 1st
\$ 325,000	2.000%	2022
\$ 285,000	2.000%	2023
\$ 285,000	2.000%	2024
\$ 290,000	2.000%	2025
\$ 290,000	2.000%	2026
\$ 295,000	2.000%	2027
\$ 295,000	2.000%	2028
\$ 300,000	2.000%	2029
\$ 305,000	2.000%	2030
\$ 535,000	2.000%	2031
\$ 545,000	2.000%	2032
\$ 560,000	2.000%	2033
\$ 570,000	2.000%	2034
\$ 580,000	2.000%	2035
\$ 495,000	2.000%	2036

#### b) <u>Redemption.</u>

i. <u>Optional Redemption</u>. Bonds maturing after June 1, 2028, may be called for optional redemption by the Issuer on that date or any date thereafter, from any funds regardless of source, in whole or from time to time in part, in any order of maturity and within an annual maturity by lot. The terms of redemption shall be par, plus accrued interest to date of call.

Thirty days' written notice of redemption shall be given to the registered owner of the Bond. Failure to give written notice to any registered owner of the Bonds or any defect therein shall not affect the validity of any proceedings for the redemption of the Bonds. All Bonds or portions thereof called for redemption will cease to bear interest after the specified redemption date, provided funds for their redemption are on deposit at the place of payment. Written notice will be deemed completed upon transmission to the owner of record.

If selection by lot within a maturity is required, the Registrar shall designate the Bonds to be redeemed by random selection of the names of the registered owners of the entire annual maturity until the total amount of Bonds to be called has been reached.

If less than all of a maturity is called for redemption, the Issuer will notify DTC of the particular amount of such maturity to be redeemed prior to maturity. DTC will determine by lot the amount of each Participant's interest in such maturity to be redeemed and each Participant will then select by lot the beneficial ownership interests in such maturity to be redeemed. All prepayments shall be at a price of par plus accrued interest.

#### Section 7. Issuance of Bonds in Book-Entry Form; Replacement Bonds.

a) Notwithstanding the other provisions of this Resolution regarding registration, ownership, transfer, payment and exchange of the Bonds, unless the Issuer determines to permit the exchange of Depository Bonds for Bonds in Authorized Denominations, the Bonds shall be issued as Depository Bonds in denominations of the entire principal amount of each maturity of Bonds (or, if a portion of said principal amount is prepaid, said principal amount less the prepaid amount). The Bonds must be registered in the name of Cede & Co., as nominee for DTC. Payment of semiannual interest for any Bonds registered in the name of Cede & Co. will be made by wire transfer or New York Clearing House or equivalent next day funds to the account of Cede & Co. on the interest payment date for the Bonds at the address indicated or in the Representation Letter.

b) The Bonds will be initially issued in the form of separate single authenticated fully registered bonds in the amount of each stated maturity of the Bonds. Upon initial issuance, the ownership of the Bonds will be registered in the registry books of the UMB Bank, N.A. kept by the Paying Agent and Registrar in the name of Cede & Co., as nominee of DTC. The Paying Agent and Registrar and the Issuer may treat DTC (or its nominee) as the sole and exclusive owner of the Bonds registered in its name for the purposes of payment of the principal or redemption price of or interest on the Bonds, selecting the Bonds or portions to be redeemed, giving any notice permitted or required to be given to registered owners of Bonds under the Resolution of the Issuer, registering the transfer of Bonds, obtaining any consent or other action to be taken by registered owners of the Bonds and for other purposes. The Paying Agent, Registrar and the Issuer have no responsibility or obligation to any Participant or Beneficial Owner of the Bonds under or through DTC with respect to the accuracy of records maintained by DTC or any Participant; with respect to the payment by DTC or Participant of an amount of principal or redemption price of or interest on the Bonds; with respect to any notice given to owners of Bonds under the Resolution; with respect to the Participant(s) selected to receive payment in the event of a partial redemption of the Bonds, or a consent given or other action taken by DTC as registered owner of the Bonds. The Paying Agent and Registrar shall pay all principal of and premium, if any, and interest on the Bonds only to Cede & Co. in accordance with the Representation Letter, and all payments are valid and effective to fully satisfy and discharge the Issuer's obligations with respect to the principal of and premium, if any, and interest on the Bonds to the extent of the sum paid. DTC must receive an authenticated Bond for each separate stated maturity evidencing the obligation of the Issuer to make payments of principal of and premium, if any, and interest.

Upon delivery by DTC to the Paying Agent and Registrar of written notice that DTC has determined to substitute a new nominee in place of Cede & Co., the Bonds will be transferable to the new nominee in accordance with this Section.

c) In the event the Issuer determines that it is in the best interest of the Beneficial Owners that they be able to obtain Bonds certificates, the Issuer may notify DTC and the Paying Agent and Registrar, whereupon DTC will notify the Participants, of the availability through DTC of Bonds certificates. The Bonds will be transferable in accordance with this Section. DTC may determine to discontinue providing its services with respect to the Bonds at any time by giving notice to the Issuer and the Paying Agent and Registrar and discharging its responsibilities under applicable law. In this event, the Bonds will be transferable in accordance with this Section.

d) Notwithstanding any other provision of the Resolution to the contrary, so long as any Bond is registered in the name of Cede & Co., as nominee of DTC, all payments with respect to the principal of and premium, if any, and interest on the Bond and all notices must be made and given, respectively to DTC as provided in the Representation letter.

e) In connection with any notice or other communication to be provided to Bondholders by the Issuer or the Paying Agent and Registrar with respect to a consent or other action to be taken by Bondholders, the Issuer or the Paying Agent and Registrar, as the case may be, shall establish a record date for the consent or other action and give DTC notice of the record date not less than 15 calendar days in advance of the record date to the extent possible. Notice to DTC must be given only when DTC is the sole Bondholder.

f) The Representation Letter is on file with DTC and sets forth certain matters with respect to, among other things, notices, consents and approvals by Bondholders and payments on the Bonds. The execution and delivery of the Representation Letter to DTC by the Issuer is ratified and confirmed.

g) In the event that a transfer or exchange of the Bonds is permitted under this Section, the transfer or exchange may be accomplished upon receipt by the Registrar from the registered owners of the Bonds to be transferred or exchanged and appropriate instruments of transfer. In the event Bond certificates are issued to holders other than Cede & Co., its successor as nominee for DTC as holder of all the Bonds, or other securities depository as holder of all the Bonds, the provisions of the Resolution apply to, among other things, the printing of certificates and the method or payment of principal of and interest on the certificates. Any substitute depository shall be designated in writing by the Issuer to the Paying Agent. Any such substitute depository shall be a qualified and registered "clearing agency" as provided in Section 17A of the Securities Exchange Act of 1934, as amended. The substitute depository shall provide for (i) immobilization of the Depository Bonds, (ii) registration and transfer of interests in Depository Bonds by book entries made on records of the depository or its nominee and (iii) payment of principal of, premium, if any, and interest on the Bonds in accordance with and as such interests may appear with respect to such book entries.

h) The officers of the Issuer are authorized and directed to prepare and furnish to the purchaser, and to the attorneys approving the legality of Bonds, certified copies of proceedings, ordinances, resolutions and records and all certificates and affidavits and other instruments as may be required to evidence the legality and marketability of the Bonds, and all certified copies, certificates, affidavits and other instruments constitute representations of the Issuer as to the correctness of all stated or recited facts.

#### Section 8. <u>Registration of Bonds; Appointment of Registrar; Transfer; Ownership; Delivery; and</u> <u>Cancellation.</u>

a) <u>Registration</u>. The ownership of Bonds may be transferred only by the making of an entry upon the books kept for the registration and transfer of ownership of the Bonds, and in no other way. UMB Bank, N.A. is hereby appointed as Bond Registrar under the terms of this Resolution and under the provisions of a separate agreement with the Issuer filed herewith which is made a part hereof by this reference. Registrar shall maintain the books of the Issuer for the registration of ownership of the Bonds for the payment of principal of and interest on the Bonds as provided in this Resolution. All Bonds shall be negotiable as provided in Article 8 of the Uniform Commercial Code and Section 331.446 of the Code of Iowa, subject to the provisions for registration and transfer contained in the Bonds and in this Resolution.

b) <u>Transfer</u>. The ownership of any Bond may be transferred only upon the Registration Books kept for the registration and transfer of Bonds and only upon surrender thereof at the office of the Registrar together with an assignment duly executed by the holder or his duly authorized attorney in fact in such form as shall be satisfactory to the Registrar, along with the address and social security number or federal employer identification number of such transferee (or, if registration is to be made in the name of multiple individuals, of all such transferees). In the event that the address of the registered owner of a Bond (other than a registered owner which is the nominee of the broker or dealer in question) is that of a broker or dealer, there must be disclosed on the Registration Books the information pertaining to the registered owner required above. Upon the transfer of any such Bond, a new fully registered Bond, of any denomination or denominations permitted by this Resolution in aggregate principal amount equal to the unmatured and unredeemed principal amount of such transferred fully registered Bond, and bearing interest at the same rate and maturing on the same date or dates shall be delivered by the Registrar.

c) <u>Registration of Transferred Bonds</u>. In all cases of the transfer of the Bonds, the Registrar shall register, at the earliest practicable time, on the Registration Books, the Bonds, in accordance with the provisions of this Resolution.

d) <u>Ownership</u>. As to any Bond, the person in whose name the ownership of the same shall be registered on the Registration Books of the Registrar shall be deemed and regarded as the absolute owner thereof for all purposes, and payment of or on account of the principal of any such Bonds and the premium, if any, and interest thereon shall be made only to or upon the order of the registered owner thereof or his legal representative. All such payments shall be valid and effectual to satisfy and discharge the liability upon such Bond, including the interest thereon, to the extent of the sum or sums so paid.

e) <u>Cancellation</u>. All Bonds which have been redeemed shall not be reissued but shall be cancelled by the Registrar. All Bonds which are cancelled by the Registrar shall be destroyed and a certificate of the destruction thereof shall be furnished promptly to the Issuer; provided that if the Issuer shall so direct, the Registrar shall forward the cancelled Bonds to the Issuer.

f) <u>Non-Presentment of Bonds</u>. In the event any payment check, wire, or electronic transfer of funds representing payment of principal of or interest on the Bonds is returned to the Paying Agent or if any bond is not presented for payment of principal at the maturity or redemption date, if funds sufficient to pay such principal of or interest on Bonds shall have been made available to the Paying Agent for the benefit of the owner thereof, all liability of the Issuer to the owner thereof for such interest or payment of such Bonds shall forthwith cease, terminate and be completely discharged, and thereupon it shall be the duty of the Paying Agent to hold such funds, without liability for interest thereon, for the benefit of the owner of such Bonds who shall thereafter be restricted exclusively to such funds for any claim of whatever nature on his part under this Resolution or on, or with respect to, such interest or Bonds. The Paying Agent's obligation to hold such funds shall continue for a period equal to two years and six months following the date on which such interest or principal became due, whether at maturity, or at the date fixed for redemption thereof, or otherwise, at which time the Paying Agent shall surrender any remaining funds so held to the Issuer, whereupon any claim under this Resolution by the Owners of such interest or Bonds of whatever nature shall be made upon the Issuer.

g) <u>Registration and Transfer Fees.</u> The Registrar may furnish to each owner, at the Issuer's expense, one bond for each annual maturity. The Registrar shall furnish additional Bonds in lesser denominations (but not less than the minimum denomination) to an owner who so requests.

Section 9. Reissuance of Mutilated, Destroyed, Stolen or Lost Bonds. In case any outstanding Bond shall become mutilated or be destroyed, stolen or lost, the Issuer shall at the request of Registrar authenticate and deliver a new Bond of like tenor and amount as the Bond so mutilated, destroyed, stolen or lost, in exchange and substitution for such mutilated Bond to Registrar, upon surrender of such mutilated Bond, or in lieu of and substitution for the Bond destroyed, stolen or lost, upon filing with the Registrar evidence satisfactory to the Registrar and Issuer that such Bond has been destroyed, stolen or lost and proof of ownership thereof, and upon furnishing the Registrar and Issuer with satisfactory indemnity and complying with such other reasonable regulations as the Issuer or its agent may prescribe and paying such expenses as the Issuer may incur in connection therewith.

Section 10. <u>Record Date</u>. Payments of principal and interest, otherwise than upon full redemption, made in respect of any Bond, shall be made to the registered holder thereof or to their designated agent as the same appear on the books of the Registrar on the 15th day of the month preceding the payment date. All such payments shall fully discharge the obligations of the Issuer in respect of such Bonds to the extent of the payments so made. Upon receipt of the final payment of principal, the holder of the Bond shall surrender the Bond to the Paying Agent.

Section 11. <u>Execution, Authentication and Delivery of the Bonds.</u> Upon the adoption of this Resolution, the Chairperson and Auditor shall execute the Bonds by their manual or authorized signature and deliver the Bonds to the Registrar, who shall authenticate the Bonds and deliver the same to or upon order of the Purchaser. No Bond shall be valid or obligatory for any purpose or shall be entitled to any right or benefit hereunder unless the Registrar shall duly endorse and execute on such Bond a Certificate of Authentication substantially in the form of the Certificate herein set forth. Such Certificate upon any Bond executed on behalf of the Issuer shall be conclusive evidence that the Bond so authenticated has been duly issued under this Resolution and that the holder thereof is entitled to the benefits of this Resolution.

No Bonds shall be authenticated and delivered by the Registrar unless and until there shall have been provided the following:

- 1. A certified copy of the Resolution of Issuer authorizing the issuance of the Bonds;
- 2. A written order of Issuer signed by the Treasurer of the Issuer directing the authentication and delivery of the Bonds to or upon the order of the Purchaser upon payment of the purchase price as set forth therein;
- 3. The approving opinion of Ahlers & Cooney, P.C., Bond Counsel, concerning the validity and legality of all the Bonds proposed to be issued.

Section 12. <u>Right to Name Substitute Paying Agent or Registrar</u>. Issuer reserves the right to name a substitute, successor Registrar or Paying Agent upon giving prompt written notice to each registered bondholder.

Section 13. Form of Bond. Bonds shall be printed substantially in the form as follows:

#### "STATE OF IOWA" "COUNTY OF POTTAWATTAMIE" "GENERAL OBLIGATION LOCAL OPTION SALES AND SERVICES TAX BOND" "SERIES 2021C"

Rate: \_\_\_\_\_ Maturity: \_\_\_\_\_ Bond Date: October 12, 2021 CUSIP No.: \_\_\_\_\_ "Registered" Certificate No. \_\_\_\_\_ Principal Amount: \$

Pottawattamie County, State of Iowa, a political subdivision organized and existing under and by virtue of the Constitution and laws of the State of Iowa (the "Issuer"), for value received, promises to pay from the source and as hereinafter provided, on the maturity date indicated above, to

(Registration panel to be completed by Registrar or Printer with name of Registered Owner).

or registered assigns, the principal sum of (enter principal amount in long form) THOUSAND DOLLARS in lawful money of the United States of America, on the maturity date shown above, only upon presentation and surrender hereof at the office of UMB Bank, N.A., Paying Agent of this issue, or its successor, with interest on the sum from the date hereof until paid at the rate per annum specified above, payable on June 1, 2022, and semiannually thereafter on the 1st day of June and December in each year.

Interest and principal shall be paid to the registered holder of the Bond as shown on the records of ownership maintained by the Registrar as of the 15th day of the month preceding such interest payment date. Interest shall be computed on the basis of a 360-day year of twelve 30-day months.

This Bond is issued pursuant to the provisions of Sections 423B.9(4) of the Code of Iowa, for the purpose of paying costs of acquisition of land and construction and equipping of county shops to service secondary roads, in conformity to a Resolution of the Board of said County duly passed and approved.

Unless this certificate is presented by an authorized representative of The Depository Trust Company, a limited purpose trust company ("DTC"), to the Issuer or its agent for registration of transfer, exchange or payment, and any certificate issued is registered in the name of Cede & Co. or such other name as requested by an authorized representative of DTC (and any payment is made to Cede & Co. or to such other Issuer as is requested by an authorized representative of DTC), ANY TRANSFER, PLEDGE OR OTHER USE HEREOF FOR VALUE OR OTHERWISE BY OR TO ANY PERSON IS WRONGFUL inasmuch as the registered owner hereof, Cede & Co., has an interest herein.

Bonds maturing after June 1, 2028, may be called for optional redemption by the Issuer and paid before maturity on said date or any date thereafter, from any funds regardless of source, in whole or from time to time in part, in any order of maturity and within an annual maturity by lot. The terms of redemption shall be par, plus accrued interest to date of call.

Thirty days' written notice of redemption shall be given to the registered owner of the Bond. Failure to give written notice to any registered owner of the Bonds or any defect therein shall not affect the validity of any proceedings for the redemption of the Bonds. All bonds or portions thereof called for redemption will cease to bear interest after the specified redemption date, provided funds for their redemption are on deposit at the place of payment. Written notice will be deemed completed upon transmission to the owner of record.

If selection by lot within a maturity is required, the Registrar shall designate the Bonds to be redeemed by random selection of the names of the registered owners of the entire annual maturity until the total amount of Bonds to be called has been reached.

If less than all of a maturity is called for redemption, the Issuer will notify DTC of the particular amount of such maturity to be redeemed prior to maturity. DTC will determine by lot the amount of each Participant's interest in such maturity to be redeemed and each Participant will then select by lot the beneficial ownership interests in such maturity to be redeemed. All prepayments shall be at a price of par plus accrued interest

Ownership of this Bond may be transferred only by transfer upon the books kept for such purpose by UMB Bank, N.A., the Registrar. Such transfer on the books shall occur only upon presentation and surrender of this Bond at the office of the Registrar as designated below, together with an assignment duly executed by the owner hereof or his duly authorized attorney in the form as shall be satisfactory to the Registrar. Issuer reserves the right to substitute the Registrar and Paying Agent but shall, however, promptly give notice to registered Bondholders of such change. All bonds shall be negotiable as provided in Article 8 of the Uniform Commercial Code and Section 331.446 of the Code of Iowa, subject to the provisions for registration and transfer contained in the Bond Resolution.

And it is hereby represented and certified that all acts, conditions and things requisite, according to the laws and Constitution of the State of Iowa, to exist, to be had, to be done, or to be performed precedent to the lawful issue of this Bond, have been existent, had, done and performed as required by law; that a local option sales and services tax has been duly authorized, levied and will be maintained in full force for the payment of principal and interest on the Bonds of which this Bond is one; that in the event that the Designated Project Portion of the Local Option Sales and Services Tax Receipts (as such terms are defined in the Resolution) shall be insufficient in any year to pay the Bonds and interest thereon, provision has been made for the levy of a sufficient continuing annual tax on all the taxable property within the territory of the Issuer for the payment of the principal and interest of this Bond as the same will respectively become due; that the faith, credit, revenues and resources and all the real and personal property of the Issuer are irrevocably pledged for the prompt payment hereof, both principal and interest; and the total indebtedness of the Issuer including this Bond, does not exceed the constitutional or statutory limitations.

IN TESTIMONY WHEREOF, the Issuer by its Board, has caused this Bond to be signed by the manual or facsimile signature of its Chairperson and attested by the manual or facsimile signature of its County Auditor, with the seal of the County printed or impressed hereon, and to be authenticated by the manual signature of an authorized representative of the Registrar, UMB Bank, N.A., West Des Moines, Iowa.

Date of authentication: \_\_\_\_\_\_ This is one of the Bonds described in the within mentioned Resolution, as registered by UMB Bank, N.A.

UMB BANK, N.A., Registrar West Des Moines, Iowa 50266

By: \_

Authorized Signature

Registrar and Transfer Agent:UIPaying Agent:UI

UMB Bank, N.A. UMB Bank, N.A.

#### SEE REVERSE FOR CERTAIN DEFINITIONS

(Seal) (Signature Block)

POTTAWATTAMIE COUNTY, STATE OF IOWA

By: \_\_\_\_\_(manual or facsimile signature)\_\_\_\_\_ Chairperson

ATTEST:

By: \_\_\_\_\_(manual or facsimile signature)\_\_\_\_\_ County Auditor

(Information Required for Registration)

#### ASSIGNMENT

For value received, the undersigned hereby sells, assigns and transfers unto \_\_\_\_\_\_\_(Social Security or Tax Identification No. \_\_\_\_\_\_) the within Bond and does hereby irrevocably constitute and appoint \_\_\_\_\_\_\_ attorney in fact to transfer the said Bond on the books kept for registration of the within Bond, with full power of substitution in the premises.

Dated:

(Person(s) executing this Assignment sign(s) here)

SIGNATURE ) GUARANTEED)

#### IMPORTANT - READ CAREFULLY

The signature(s) to this Power must correspond with the name(s) as written upon the face of the certificate(s) or bond(s) in every particular without alteration or enlargement or any change whatever. Signature guarantee must be provided in accordance with the prevailing standards and procedures of the Registrar and Transfer Agent. Such standards and procedures may require signature to be guaranteed by certain eligible guarantor institutions that participate in a recognized signature guarantee program.

INFORMATION REQUIRED FOR REGISTRATION OF TRANSFER

Name of Transferee(s)		_
Address of Transferee(s)		
Social Security or Tax Identification		
Number of Transferee(s)		
Transferee is a(n):		
Individual*	Corporation	
Partnership	Trust	

\*If the Bond is to be registered in the names of multiple individual owners, the names of all such owners and one address and social security number must be provided.

The following abbreviations, when used in the inscription on the face of this Bond, shall be construed as though written out in full according to applicable laws or regulations:

TEN COM - as tenants in common TEN ENT - as tenants by the entireties JT TEN - as joint tenants with rights of survivorship and not as tenants in common IA UNIF TRANS MIN ACT - ...... Custodian ......

(Cust) (Minor)

Under Iowa Uniform Transfers to Minors Act.....

(State)

## ADDITIONAL ABBREVIATIONS MAY ALSO BE USED THOUGH NOT IN THE ABOVE LIST

#### (End of form of Bond)

Section 14. <u>Equality of Lien</u>. The timely payment of principal of and interest on the Bonds and Parity Bonds shall be secured equally and ratably by the Designated Project Portion of the Local Option Tax Receipts without priority by reason of number or time of sale or delivery; and the Designated Project Portion of the Local Option Tax Receipts is hereby irrevocably pledged to the timely payment of both principal and interest as the same become due.

Section 15. <u>Allocation of Local Option Tax Receipts</u> From and after the delivery of the Bonds, and as long as any of the Bonds or other bonds or notes payable from the Local Option Tax Receipts shall be outstanding and unpaid either as to principal or as to interest, or until the Bonds and other such bonds or notes then outstanding shall have been discharged and satisfied in the manner provided in this Resolution, the Local Option Tax Receipts shall be deposited as collected in a fund to be known as the Local Option Sales and Services Tax Revenue Fund (the "Revenue Fund") and shall be allocated and applied as follows:

- (a) <u>Sinking Fund</u>. There is hereby established and shall be maintained within the Revenue Fund a special account from which interest and principal on the Bonds will be paid. The fund shall be known as the Local Option Sales and Services Tax Bond Principal and Interest Fund (the "Sinking Fund"). The Designated Project Portion of the Local Option Tax Receipts shall be deposited into the Sinking Fund until the amount on deposit therein shall be equal to the total interest and principal coming due on the Bonds and any other Parity Bonds or notes payable from the Local Option Tax Receipts during the fiscal year. Money in the Sinking Fund shall be pledged for and used solely for the purpose of paying the principal of and interest on the Bonds and any other Parity Bonds that are payable from the Designated Project Portion of the Local Option Tax Receipts, as the same shall become due and payable. The Sinking Fund shall be comprised of a separate account for each issue outstanding from time to time, and amounts within the Sinking Fund shall be allocated to each such account, pro-rata, in proportion to the annual principal and interest of each issue or series in the fiscal year. The proceeds of any tax levies made as provided in Section 2(b) of this Resolution also shall be deposited in the Sinking Fund as required.
- (b) <u>Tax Levy Repayment Fund.</u> There is hereby established a special account within the Revenue Fund to be known as the Local Option Property Tax Levy Replacement Fund, into which any remaining Designated Project Portion of the Local Option Tax Receipts shall be deposited to the extent necessary to repay the Issuer for any funds advanced from property taxes levied in Section 2 of this Resolution, with such amounts to be applied to the reduction of property taxes as required by Section 423B.9(4) of the Code of Iowa.
- (c) <u>Subordinate Obligations</u>. The Designated Project Portion of the Local Option Tax receipts may thereafter be used to pay principal and interest of any obligations for which the Designated Project Portion of the Local Option Tax receipts have been pledged on a subordinate basis.
- (d) <u>Surplus Revenues.</u> The Designated Project Portion of the Local Option Tax Receipts thereafter may be used for any lawful purpose of the County as determined by the Board of Supervisors.

The provisions of this Section shall not be construed to require the Issuer to maintain separate bank accounts for the funds created by this Section; except the Sinking Fund and Tax Levy Replacement Fund shall be maintained as separate accounts but may be invested in conjunction with other funds of the Issuer but designated as a trust fund on the books and records of the Issuer.

Section 16. <u>Prior Lien and Parity Bonds.</u> The Issuer will issue no other Bonds or obligations of any kind or nature payable from or enjoying a lien or claim on the Designated Project Portion of the Local Option Tax Receipts having priority over the Bonds or Parity Bonds.

Additional Bonds may be issued on a parity and equality of rank with the Bonds with respect to the lien and claim of such Additional Bonds to the Designated Project Portion of the Local Option Tax Receipts and the money on deposit in the funds adopted by this Resolution, for the following purposes and under the following conditions,

#### but not otherwise:

(a) For the purpose of refunding any of the Bonds or Parity Bonds which shall have matured or which shall mature not later than three months after the date of delivery of such refunding Bonds and for the payment of which there shall be insufficient money in the Sinking Fund;

(b) For the purpose of refunding any Bonds, Parity Bonds or general obligation bonds outstanding, or undertaking additional projects allowable under the Designated Project Portion of the Local Option Tax Receipts if all of the following conditions shall have been met:

(i) before any such Additional Bonds ranking on a parity are issued, there will have been procured and filed with the County Auditor, a statement of an Independent Auditor, Independent Financial Consultant or a Consulting Engineer, not a regular employee of the Issuer, reciting the opinion based upon necessary investigations that the Designated Project Portion of the Local Option Tax Receipts for the preceding Fiscal Year (with adjustments as hereinafter provided) were equal to at least 1.00 times the maximum amount that will be required in any Fiscal Year prior to the longest maturity of any of the Bonds or Parity Bonds for both principal of and interest on all Bonds or Parity Bonds then outstanding which are payable from the Designated Project Portion of the Local Option Tax Receipts and the Additional Bonds then proposed to be issued.

(ii) the Additional Bonds must be payable as to principal and as to interest on the same month and day as the Bonds herein authorized.

(iii) for the purposes of this Section, principal and interest falling due on the first day of a Fiscal Year shall be deemed a requirement of the immediately preceding Fiscal Year.

(iv) for purposes of this Section, "preceding Fiscal Year" shall be the most recently completed Fiscal Year for which audited financial statements prepared by a certified public accountant are issued and available, but in no event a Fiscal Year which ended more than eighteen months prior to the date of issuance of the Additional Bonds.

Section 17. <u>Discharge and Satisfaction of Bonds.</u> Subject to the provisions of Section 423B.9 of the Code of Iowa, which shall control in the event of any conflict herewith, the covenants, liens and pledges entered into, created or imposed pursuant to this Resolution may be fully discharged and satisfied with respect to the Bonds, in any one or more of the following ways:

(a) By paying the Bonds when the same shall become due and payable; and

(b) By depositing in trust with the County Treasurer or with a corporate trustee designated by the Governing Body for the payment of said obligations and irrevocably appropriated exclusively to that purpose an amount in cash or direct obligations of the United States the maturities and income of which shall be sufficient to retire at maturity, or by redemption prior to maturity on a designated date upon which said obligations may be redeemed, all of such obligations outstanding at the time, together with the interest thereon to maturity or to the designated redemption date, premiums thereon, if any that may be payable on the redemption of the same; provided that proper notice of redemption of all such obligations to be redeemed shall have been previously published or provisions shall have been made for such publication.

Upon such payment or deposit of money or securities, or both, in the amount and manner provided by this Section, all liability of the Issuer with respect to the Bonds shall cease, determine and be completely discharged, and the holders thereof shall be entitled only to payment out of the money or securities so deposited.

Section 18. <u>Non-Arbitrage Covenants.</u> The Issuer reasonably expects and covenants that no use will be made of the proceeds from the issuance and sale of the Bonds issued hereunder which will cause any of the Bonds to be classified as arbitrage bonds within the meaning of Sections 148(a) and (b) of the Internal Revenue Code of the United States, as amended, and that throughout the term of the Bonds it will comply with the requirements of statutes and regulations issued thereunder.

To the best knowledge and belief of the Issuer, there are no facts or circumstances that would materially change the foregoing statements or the conclusion that it is not expected that the proceeds of the Bonds will be used in a manner that would cause the Bonds to be arbitrage bonds. Without limiting the generality of the foregoing, the Issuer hereby agrees to comply with the provisions of the Tax Exemption Certificate and the provisions of the Tax Exemption Certificate are hereby incorporated by reference as part of this Resolution. The Treasurer is hereby directed to make and insert all calculations and determinations necessary to complete the Tax Exemption Certificate in all respects and to execute and deliver the Tax Exemption Certificate at issuance of the Bonds to certify as to the reasonable expectations and covenants of the Issuer at that date.

Section 19. <u>Closing Documents.</u> The Chairperson and County Auditor are authorized and directed to execute, attest, seal and deliver for and on behalf of the County any other additional certificates, documents, or other papers and perform all other acts, including without limitation the execution of all closing documents, as they may deem necessary or appropriate in order to implement and carry out the intent and purposes of this Resolution.

Section 20. <u>Contract Between Issuer and Purchaser</u>. This Resolution constitutes a contract between said County and the purchaser of the Bonds.

Section 21. <u>Non-Arbitrage Covenants.</u> The Issuer reasonably expects and covenants that no use will be made of the proceeds from the issuance and sale of the Bonds issued hereunder which will cause any of the Bonds to be classified as arbitrage bonds within the meaning of Sections 148(a) and (b) of the Internal Revenue Code of the

United States, as amended, and that throughout the term of the Bonds it will comply with the requirements of statutes and regulations issued thereunder. To the best knowledge and belief of the Issuer, there are no facts or circumstances that would materially change the foregoing statements or the conclusion that it is not expected that the proceeds of the Bonds will be used in a manner that would cause the Bonds to be arbitrage bonds.

Section 22. <u>Approval of Tax Exemption Certificate</u>. Attached hereto is a form of Tax Exemption Certificate stating the Issuer's reasonable expectations as to the use of the proceeds of the Bonds. The form of Tax Exemption Certificate is approved. The Issuer hereby agrees to comply with the provisions of the Tax Exemption Certificate and the provisions of the Tax Exemption Certificate are hereby incorporated by reference as part of this Resolution. The County Treasurer is hereby directed to make and insert all calculations and determinations necessary to complete the Tax Exemption Certificate at issuance of the Bonds to certify as to the reasonable expectations and covenants of the Issuer at that date.

Section 23. <u>Continuing Disclosure</u>. The Issuer hereby covenants and agrees that it will comply with and carry out all of the provisions of the Continuing Disclosure Certificate, and the provisions of the Continuing Disclosure Certificate are hereby incorporated by reference as part of this Resolution and made a part hereof. Notwithstanding any other provision of this Resolution, failure of the Issuer to comply with the Continuing Disclosure Certificate shall not be considered an event of default under this Resolution; however, any holder of the Bonds or Beneficial Owner may take such actions as may be necessary and appropriate, including seeking specific performance by court order, to cause the Issuer to comply with its obligations under the Continuing Disclosure Certificate. For purposes of this section, "Beneficial Owner" means any person which (a) has the power, directly or indirectly, to vote or consent with respect to, or to dispose of ownership of, any Bond (including persons holding Bonds through nominees, depositories or other intermediaries), or (b) is treated as the owner of any Bonds for federal income tax purposes.

Section 24. <u>Additional Covenants, Representations and Warranties of the Issuer</u>. The Issuer certifies and covenants with the purchasers and holders of the Bonds from time to time outstanding that the Issuer through its officers, (a) will make such further specific covenants, representations and assurances as may be necessary or advisable; (b) comply with all representations, covenants and assurances contained in the Tax Exemption Certificate, which Tax Exemption Certificate shall constitute a part of the contract between the Issuer and the owners of the Bonds; (c) consult with Bond Counsel (as defined in the Tax Exemption Certificate); (d) pay to the United States, as necessary, such sums of money representing required rebates of excess arbitrage profits relating to the Bonds; (e) file such forms, statements and supporting documents as may be required and in a timely manner; and (f) if deemed necessary or advisable by its officers, to employ and pay fiscal agents, financial advisors, attorneys and other persons to assist the Issuer in such compliance.

Section 25. <u>Amendment of Resolution to Maintain Tax Exemption</u>. This Resolution may be amended without the consent of any owner of the Bonds if, in the opinion of Bond Counsel, such amendment is necessary to maintain tax exemption with respect to the Bonds under applicable Federal law or regulations.

Section 26. <u>Repeal of Conflicting Resolutions or Ordinances</u>. All ordinances and resolutions and parts of ordinances and resolutions in conflict herewith are hereby repealed.

Section 27. <u>Severability Clause</u>. If any section, paragraph, clause or provision of this Resolution be held invalid, such invalidity shall not affect any of the remaining provisions hereof, and this Resolution shall become effective immediately upon its passage and approval.

	ROLL CALL VOTE				
		AYE	NAY	ABSTAIN	ABSENT
Scott A. Belt, Chairman	_	0	0	0	0
Tim Wichman	_	0	0	0	0
Lynn Grobe	_	0	0	0	0
Justin Schultz	_	0	0	0	0
Brian Shea	-	0	0	0	0
ATTEST:					

#### Dated this 28th Day of September, 2021.

Melvyn Houser, County Auditor

#### Roll Call Vote: AYES: Belt, Wichman, Grobe, Schultz, Shea. Motion Carried.

Motion made by Schultz, second by Shea, to approve and authorize Board to sign **Resolution No. 106-2021** entitled: RESOLUTION FOR TRANSFERS TO WEST SWCD/POTT CO STRUCTURES FUND AND EAST SWCD/POTT CO STRUCTURES FUND.

#### **RESOLUTION NO. 106-2021**

## **RESOLUTION FOR TRANSFERS TO WEST SWCD/POTT CO STRUCTURES FUND AND EAST SWCD/POTT CO STRUCTURES FUND.**

**WHEREAS**, it is desired to transfer money from the Gaming Fund to West SWCD/Pott Co Structures Fund, and from the Gaming Fund to East SWCD/Pott Co Structures Fund; and

WHEREAS, said transfers are in accordance with Section 331.432, Code of Iowa.

**NOW THEREFORE BE IT RESOLVED**, that the Pottawattamie County Board of Supervisors authorizes the following transfers:

**SECTION 1:** The sum of \$15,000.00 is ordered to be transferred from the Gaming Fund to the West SWCD/Pott Co Structures Fund;

**SECTION 2:** The sum of \$10,000.00 is ordered to be transferred from the Gaming Fund to the East SWCD/Pott Co Structures Fund;

**SECTION 3**: The Auditor is directed to correct his/her book accordingly and to notify the Treasurer of these operating transfers.

#### Dated this 28th Day of September, 2021.

		ROLL CALL VOTE			
		AYE	NAY	ABSTAIN	ABSENT
Scott A. Belt, Chairman	-	0	0	0	0
Tim Wichman	-	0	0	0	0
Lynn Grobe	-	0	0	0	0
Justin Schultz	-	0	0	0	0
Brian Shea	-	0	0	0	0

ATTEST: \_\_\_\_\_\_\_\_\_ Melvyn Houser, County Auditor

Roll Call Vote: AYES: Belt, Wichman, Grobe, Schultz, Shea. Motion Carried.

#### 4. **RECEIVED/FILED**

A. Salary Actions

1) Juvenile Detention– Payroll Status Change for Kasie Callinan, Makenzie Ayers.

- 2) Sheriff Payroll Status Change for Rob Ambrose, Ryan Avis, Brian Miller.
- B. Reports
  - 1) Sheriff's Report of Fees Collected and Disbursed
- C. Petitions
  - 1) Petition for Secondary Road Assessment District on Leisure Avenue from Old Lincoln Highway to Lookout Lane.
  - 2) Petition for Secondary Road Assessment District on Leisure Avenue from Old Lincoln Highway from Lookout Lane to Chalet Lane.
  - 3) Petition for Secondary Road Assessment District on Honeysuckle Road.
- D. Out of State Travel Notification
  - 1) Roads Out of State Travel Notification for Craig Jensen.

#### 5. ADJOURN

Motion by Wichman, second by Shea , to adjourn meeting. UNANIMOUS VOTE. Motion Carried.

THE BOARD ADJOURNED SUBJECT TO CALL AT 11:15 A.M.

Scott A. Belt, Chairman

ATTEST:

Melvyn Houser, Pottawattamie County Auditor

APPROVED: October 5, 2021 PUBLISH: X



## State of Iowa

0.

Alcoholic Beverages Division

## Applicant

NAME OF LEGAL ENTITY	NAME OF BUSINESS(DBA)	BUSINESS	
PIONEER TRAIL ORCHARD & PUMPKIN PATCH L.L.C.	Pioneer Trail Orchard and Pumpkin Patch L.L.C	(712) 366-1505	
ADDRESS OF PREMISES	CITY	COUNTY	ZIP
21534 Chestnut Road	Council Bluffs	Pottawattamie	51503
MAILING ADDRESS	CITY	STATE	ZIP
21534 Chestnut Road	Council Bluffs	Iowa	51503

## **Contact Person**

NAME	PHONE	EMAIL
Tarry Hempel	(712) 366-1505	tarry@ptapples.com

## **License Information**

LICENSE NUMBER	LICENSE/PERMIT TYPE	TERM
BB0038035	Class B Beer Permit	12 Month
TENTATIVE EFFECTIVE DATE	TENTATIVE EXPIRATION DATE	
Oct 1, 2020	Sep 30, 2021	

#### SUB-PERMITS/PRIVILEGES

Class B Beer Permit, Class C Native Wine Permit, Outdoor Service, Sunday Service



## State of Iowa

· · ·

Alcoholic Beverages Division

## **Status of Business**

**BUSINESS TYPE** 

Limited Liability Company

## Ownership

NAME	СІТҮ	STATE	ZIP	POSITION	% OF OWNERSHIP	U.S. CITIZEN
Tarry Hempel	Council Bluffs	lowa	51503	Owner	100.00	Yes

## **Insurance Company Information**

INSURANCE COMPANY	POLICY EFFECTIVE DATE	POLICY EXPIRATION DATE
Illinois Casualty Co	Oct 1, 2020	Sep 30, 2021
DRAM CANCEL DATE	OUTDOOR SERVICE EFFECTIVE DATE	OUTDOOR SERVICE EXPIRATION DATE
BOND EFFECTIVE DATE	TEMP TRANSFER EFFECTIVE DATE	TEMP TRANSFER EXPIRATION DATE

744315201001 9/20/21, 3:25 PM Find Property Res Sales Comm/Ind Sales 7443 15 201 001 --- Permanent Property Address -------- Mailing Address ------HEMPEL, TARRY A HEMPEL, TARRY A 21534 CHESTNUT RD 21498 CHESTNUT RD COUNCIL BLUFFS, IA 51503 COUNCIL BLUFFS, IA 51503 \_\_\_\_\_ District: 049 LEWIS TWP/LEWIS CENTRAL District: 049 LEWIS TWP/LEWIS CENTRAL Go to: https://www.municipalonlinepayments.com/pottawattamiecoia/tax/search/detail/744315201001 \* Not to be used on legal documents LEWIS TWP 15-74-43 NW NE EXC E335.87' & E16' NE NW (PARCELS E OF B & F OF D) \* Class is for Assessment purposes only - Not Zoning Current Value Agri. Land Dwelling Improvement Total Ag Acres Class 2021 29.600 Full Value \$26,000 \$271,800 \$3,400 \$301,200 A/AD \$0 A/AD \$0 \$0 \$0 0 Exempt \$271,800 \$3,400 \$301,200 29.600 A/AD Net Total \$26,000 Prior Year Value Agri. Land Dwelling Improvement Total Ag Acres Class 2020 ------ - - - - - - - -29.600 \$271,800 \$3,400 \$301,200 A/AD Full Value \$26,000 0 \$0 \$0 \$0 \$0 A/AD Exempt \$301,200 29.600 Net Total \$26,000 \$271,800 \$3,400 A/AD 2020 AGLAND 2020 HOMESTEAD 2020 MILITARY 2021 HOMESTEAD 2021 MILITARY \_\_\_\_\_ OWNERS \_\_\_\_\_\_ \* Book/Page LINKS TO RECORDER'S WEBPAGE 1 D HEMPEL, TARRY A book/page: 106/24582 D D SHANAHAN, JANICE M 2 Book/Page Amount Code Sale Date D009 0106/24580 06/05/2006 1 06/05/2006 1 D009 0106/24581 05/04/1995 0 D038 0095/28558 C019 0095/14183 12/01/1994 88000 PDF: 27 MAP: LEWIS TWP Date Reviewed: 10/14/19 LMR LAND.....1289376 sqFt 29.6 acres Residence 1 of 1 -- Single-Family BUILDING.....1 Story Frame 7/0 Rooms Above/Below 3/0 Bedrooms Above/Below 2880 SF Base AC Built:1996 Normal Bsmt: Full Bsmt Finish: None Attic Finish: None FINISH.....Foundation: C Blk Exterior: Wd Lap Roof: Asph / Hip Interior: Drwl Flooring: Carpet / Laminate 1 Lavatory 1 Shower Stall/Tub 1 Whirlpool Bathroom PLUMBING....1 Full Bath BUILT INS....1 Dishwasher

No Bsmt

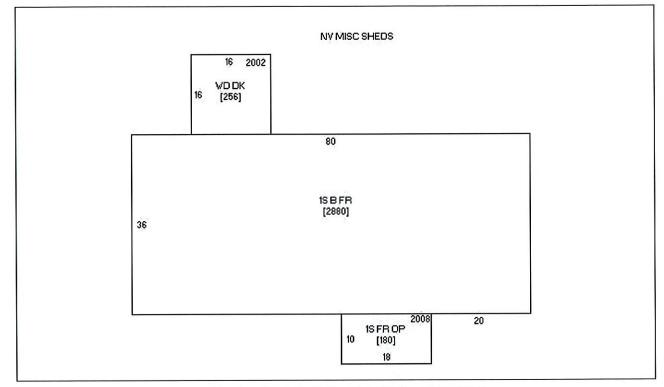
www.pottco.org/cgi/card?map=on&parcel=744315201001

1S Frame Open

PORCHES.....180 SF

9/20/21, 3:25 PM	74431520	1001	
DECK/PATIOS256 SF Wood Deck-Med			
GARAGES(2)1 Detached 1 Bsmt Stall			
Garage 1: 324 SF Det Frame 18x18	Built: 192	.0	
YARD EXTRASNV DWLG Quantity=781.00 Square Feet	, Height=0		
## Outbuilding Type / Description	Dimension	Cap/Area	Year
1 Barn - Flat/FR	20 x 40	800 SF	1900
2 Lean-To/FR TO #1	16 x 40	640 SF	1920
3 Steel Utility Building/POLE/FR	30 x 70	2100 SF	2006

,



### 21498 CHESTNUT RD, HEMPEL, TARRY A



21498 CHESTNUT RD, HEMPEL, TARRY A, 1 10/14/2019

744315201001



2400ft x 2400ft Click any parcel to go to its web page See more maps at the <u>County GIS Department</u>.

As of: On Web 🗸

Get Card

Find Property Res Sales Comm/Ind Sales

то:	Lea Voss, County Treasurer Andrew Brown, County Sheriff Matt Wyant, County Planning Director
FROM:	Gina Hatcher
	Request for County Department Comments
DATE:	September 20 <sup>th</sup> , 2021
ESTABLISHMENT:	RENEWAL- PIONEER TRAIL ORCHARD & PUMPKIN

OWNER: see attached

3

**LEGAL DESCRIPTION:** See attached property record.

The Auditor has received the attached request for the above class permits/sales/services. Please supply the following information for the Board of Supervisors within five (5) working days. Additional explanation may be given in the form of comments below and/or attachments.

DEPARTMENT	COMMENTS	YES	NO
TREASURER	Free from certified taxes and special assessments	~	
PLANNING	Properly zoned		
	Nuisance violations		
	Septic system violations		
SHERIFF	Complaints received		
	Citations issued at this establishment		
	Owner convicted of a felony within the last 5 years		
COMMENTS	Signature Str. Q	Vas	A
	\$ )		

то:	Lea Voss, County Treasurer Andrew Brown, County Sheriff Matt Wyant, County Planning Director
FROM:	Gina Hatcher
	Request for County Department Comments
DATE:	September 20 <sup>th</sup> , 2021
ESTABLISHMENT:	RENEWAL- PIONEER TRAIL ORCHARD & PUME

PKIN PAICH

see attached OWNER:

**LEGAL DESCRIPTION:** See attached property record.

The Auditor has received the attached request for the above class permits/sales/services. Please supply the following information for the Board of Supervisors within five (5) working days. Additional explanation may be given in the form of comments below and/or attachments.

DEPARTMENT	COMMENTS	YES	NO
TREASURER	Free from certified taxes and special assessments		
PLANNING	Properly zoned		
	Nuisance violations		
	Septic system violations		
SHERIFF	Complaints received		X
	Citations issued at this establishment		X
	Owner convicted of a felony within the last 5 years		X
	1		
COMMENTS	Signature AT	n	78-1

то:	Lea Voss, County Treasurer Andrew Brown, County Sheriff Matt Wyant, County Planning Director
FROM:	Gina Hatcher
	Request for County Department Comments
DATE:	September 20 <sup>th</sup> , 2021
ESTABLISHMENT:	RENEWAL- PIONEER TRAIL ORCHARD & PUMPKIN

OWNER: see attached

**LEGAL DESCRIPTION:** See attached property record.

The Auditor has received the attached request for the above class permits/sales/services. Please supply the following information for the Board of Supervisors within five (5) working days. Additional explanation may be given in the form of comments below and/or attachments.

DEPARTMENT	COMMENTS	YES	NO
TREASURER	Free from certified taxes and special assessments		
PLANNING	Properly zoned		
	Nuisance violations		V
	Septic system violations		
SHERIFF	Complaints received		
	Citations issued at this establishment		
	Owner convicted of a felony within the last 5 years		
COMMENTS	Signature	K	alt
		)	

I, Melvyn Houser, Auditor of Pottawattamie County, verify the following to be a correct copy of all claims allowed by the Pottawattamie County Board of Supervisors for the month of September 2021.

Vendor Name	Payable Description	Total Baymanta
3312 WEST BROADWAY PROPERTIES LLC	RENT - PUBLIC HEALTH	Total Payments 4,590.00
3RD DEGREE SCREENING INC	PROF SVC - CONSERVATION	1,395.00
4IMPRINT INC	SUPPLIES - PUBLIC HEALTH	1,925.78
911 CUSTOM LLC	SUPPLIES - SHERIFF	5,795.00
A AND L HYDRAULICS INC	ROADS/PARTS	568.00
AA WHEEL & TRUCK SUPPLY INC	ROADS/SUPPLIES	22.55
ABBIE ASHCRAFT	REIMB EXP - SWIA MHDS REGION	73.81
ABBY ROBINSON	REIMB EXP - MED EXAMINER	43.12
ACCURATE CONTROL INC	PROF SVC - NON DEPARTMENTAL	65,618.41
ACCURATE LAWN & IRRIGATION LLC	PROF SVC - B&G	2,845.00
ACME RESTORATIONS INC	PROF SVC - B&G	178.00
	PROF SVC - SHERIFF	35.00
	ROADS/PARTS	814.80
AHLERS & COONEY PC AIRGAS INC	LEGAL SVC - BOARD ROADS/RENT	41,893.21 65.78
ALBERTSON BROTHERS GLASS LLC	ROADS/REPAIR - 334	534.00
ALEGENT CREIGHTON CLINIC	MED SVC - JAIL	204.40
ALEGENT CREIGHTON HEALTH	MED SVC - BOARD	3,077.82
ALEGENT HEALTH BERGAN MERCY HEALTH SYSTEM	MED SVC - JAIL	3,096.00
ALEGENT HEALTH PSYCHIATRIC ASSOCIATES	MED SVC - SWIA MHDS REGION	219.18
ALICIA GEHRMANN	REIMB EXP - CO ATTORNEY	8.98
ALLISON SUNDEEN	REIMB EXP - MED EXAMINER	94.64
AMAZON CAPITAL SERVICES INC	ROADS/SUPPLIES	4,782.01
AMERICAN NATIONAL BANK	MO BILL - B&G	18,994.91
ANCHOR HOMES INC	SUPPORT SVC - SWIA MHDS REGION	810.00
ANDREA C FREENY	TRANSCRIPTS - CO ATTORNEY	87.50
ANDREW BROWN	REIMB EXP - SHERIFF	119.92
ANN JOHNK	MEETING - BOARD	20.00
ARIC PING	REIMB EXP - BOARD	885.00
B&R STORES INC	SUPPLIES - SWI JUV	526.24
BARBARA BONER	REIMB EXP - JAIL	59.50
BARBARA CHENEY	REIMB EXP - SWIA MHDS REGION	122.64
BAUER BUILT INC	PROF SVC - SHERIFF	592.28
		219.94
BIG RED CONCRETE PUMPING INC	ROADS/MATERIALS	1,221.25
BILLS WATER CONDITIONING INC BISHOP BUSINESS EQUIPMENT COMPANY	MO BILL - JAIL PROF SVC - COMMUNICATIONS	603.40 2,770.29
BLACK HILLS UTILITY HOLDING	MO BILL - B&G	6,399.14
BLUFFS TAXI AND COURIER INC	TRANSPORT - JAIL	13.75
BOARD OF REGENTS OF THE UNIVERSITY OF NEBRASKA (THE)	PROF SVC - CO ATTORNEY	875.00
BOB BARKER COMPANY INC	SUPPLIES - JAIL	1,125.78
BODE DUE INC	ROADS/TIRES - 612	1,717.96
BOMGAARS SUPPLY INC	ROADS/TOOLS	732.37
BOO INC	PROF SVC - CONSERVATION	522.89
BP ENTERPRISES INC	PROF SVC - SHERIFF	1,177.36
BRADLEY POWELL	MEETING - VA	51.79
BRANDON ALLEN	REIMB EXP - SHERIFF	85.59
BRANDON RAMSEY	PROF SVC - CONSERVATION	600.00
BRANDON VORTHMANN	MEETING - BOARD	20.00
BREDA TELEPHONE CORPORATION	MO BILL - COMMUNICATIONS	734.00
BRENDA DAU	MEETING - BOARD	40.00
BRIAN MILLER	REIMB EXP - SHERIFF	17.74
BRIAN MCMILLIN	PROF SVC - IT	3,275.00
BRIAN SHEA	REIMB EXP - BOARD	261.28
BRITTANY ROCKWELL BUCKLEY POWDER CO		54.37
C & J INDUSTRIAL SUPPLY INC	ROADS/PROJECT PROF SVC - JAIL	5,670.00 156.50
CALHOUN COUNTY (IA)	SVC FEES - BOARD	31.00
CAPITAL ONE NA	MO BILL - DHS	53.48
CARLOS RAMIREZ	TRAINING - SHERIFF	1,500.00
CELLCO PARTNERSHIP	MO BILL - SHERIFF	11,990.71
CENTURY LINK COMMUNICATIONS LLC	MO BILL - IT	539.10
CENTURYLINK INC	MO BILL - COMMUNICATIONS	8,004.85
CHAD FREEBERG	REIMB EXP - SHERIFF	199.61
CHARLES W KOZIOL INC	SVC FEES - CO ATTORNEY	101.00
CHASITY CHRISTIE	MED SVC - SWI JUV	55.00
CHASITY KEPHART	REIMB EXP - SWIA MHDS REGION	130.14
CHRISTIAN HOME ASSOCIATION	PROF SVC - DHS	685.52
	REIMB EXP - CO ATTORNEY	2,272.91
CHRISTOPHER JON ELLIOTT	MED SVC - MED EXAMINER	6,666.67
CHRISTOPHER SIMS	SUPPLIES - SHERIFF	5,600.00
CHS INC	FUEL - EMA	200.70
CINTAS CORPORATION NO 2	ROADS/SUPPLIES	967.48
CITIBANK NA		83.34 325 72
	MO BILL - B&G	325.72 63.94
CITY OF AVOCA CITY OF CARSON	ROADS/UTILITIES ROADS/UTILITIES	63.94 176.69
		170.09

CITY OF COUNCIL BLUFFS	PROF SVC - BOARD	223,846.10
CITY OF COUNCIL BLUFFS	PROF SVC - CO ATTORNEY	2,000.00
	MO BILL - CONSERVATION	475.12
CITY OF MISSOURI VALLEY CITY OF OAKLAND	RENT ASSIST - SWIA MHDS REGION MO BILL - ENV HEALTH	55.12 16.00
CITY OF SHELBY	REIMB GRANT - BOARD	500.00
CITY OF WALNUT	ROADS/UTILITIES	42.00
CLIFFORD KILLPACK	MEETING - BOARD	20.00
CODY PANE	REIMB EXP - MED EXAMINER	108.08
COMMERCIAL FARM INDUSTRIAL TIRE SERVICE INC	ROADS/TIRES - 389	220.00
CONCERNED INC	PROF SVC - SWIA MHDS REGION	1,320.00
CONVERGEONE INC	PROF SVC - IT	6,299.10
CORNHUSKER INTERNATIONAL TRUCKS INC	ROADS/PARTS	108.52
COTT SYSTEMS INC	PROF SVC - AUDITOR	300.00
COUNCIL BLUFFS CHAMBER OF COMMERCE	WORKFORCE - BOARD	25,000.00
COUNCIL BLUFFS WATER WORKS	MO BILL - JAIL	5,501.48
COUNTRY CARE CENTER CORPORATION	RCF - SWIA MHDS REGION	42,049.60
COX COMMUNICATIONS INC CREDIT BUREAU OF COUNCIL BLUFFS INC	MO BILL - IT PROF SVC - JAIL	11,138.07 34.50
CREXENDO BUSINESS SOLUTIONS INC	PROF SVC - SWIA MHDS REGION	70.76
CRYSTAL CLEAR WATER INC	MO BILL - RECORDER	49.25
CYBERGENETICS CORP	PROF SVC - CO ATTORNEY	2,500.00
D DAVID CASSON	MEETING - BOARD	40.00
D PUTNAM ENTERPRISES LLC	AWARDS - VA	25.00
DALE SCHMITZ	RENT ASSIST - GA	600.00
DANELLE BRUCE	REIMB EXP - SWIA MHDS REGION	796.52
DARRELL STAMP	MEETING - BOARD	20.00
DARYL CATES	REIMB EXP - CONSERVATION	100.00
DATA POWER TECHNOLOGY LLC	PROF SVC - B&G	232.00
DAVID DAU	MEETING - BOARD	40.00
DAVID HAZLEWOOD	MEETING - VA	58.74
DAVID SANDS	REIMB EXP - COMMUNICATIONS	140.25
DAWES COUNTY (NE)	SVC FEES - BOARD	18.50
DEAN ANDERSON	MEETING - BOARD	20.00
DEK CORP	PROF SVC - JAIL	1,345.71
DELL MARKETING LP	EQUIP - AUDITOR	1,219.29
DENNIS SUPPLY COMPANY	SUPPLIES - COMMUNICATIONS	622.06
DEVAN FEIGENBUTZ	ROADS/REIMB	16.85
DI CENZO PAINTING INC	PROF SVC - B&G	799.44
DIAMOND OIL COMPANY	FUEL - CONSERVATION	1,790.91
	REIMB EXP - PUBLIC HEALTH	174.88
	MEETING - BOARD	20.00
DIXIE RASH	TRANSCRIPTS - CO ATTORNEY	87.50
DIXIE WILSON		63.55
DLR GROUP INC DONALD HENNINGSEN	PROF SVC - SHERIFF REIMB EXP - JAIL	55,535.70
DONALD HEINNINGSEN DONALD NIELSON	PUBLICATIONS - BOARD	53.02 3,228.66
DONALD NIELSON	PUBLICATIONS - BOARD	3,220.00
DONALD W MATHEWS	PROF SVC - BOARD	5,290,40
DORAMAE CASSON	TRANSCRIPTS - CO ATTORNEY	637.50
DOUGLAS COUNTY (NE)	SVC FEES - BOARD	50.00
DULTMEIER SALES LLC	SUPPLIES - CONSERVATION	18.90
DUSTIN AUSDEMORE	ROADS/REIMB	20.60
DUSTIN CEDER	REIMB EXP - JAIL	150.43
DUSTIN CLAYTON	PRESENTER - CONSERVATION	121.56
DUSTIN PEREGRINE	REIMB EXP - IT	30.24
DUSTIN SHELDON	MEETING - SWI JUV	54.88
EBS c/o AMERICAN NATIONAL BANK	EBS RETIREES - JAIL	5,502.66
ECHO GROUP INC	SUPPLIES - JAIL	3,855.87
EDWARDS CHEVROLET CADILLAC INC	PROF SVC - SHERIFF	140.91
EDWARDS MOTORSPORTS LLC	SUPPLIES - CONSERVATION	363.78
ELECTRONIC CONTRACTING COMPANY	PROF SVC - JAIL	2,611.60
ELILLC	RENT ASSIST - GA	1,200.00
ELIOR INC	SUPPLIES - JAIL	49,444.29
ELLEN ROSS	TRANSCRIPTS - CO ATTORNEY	157.50
	MEETING - VA	161.10
EMERGENCY SERVICES MARKETING CORP INC	SUBSCRIPTION - EMA	8,547.00
ENGINEERED CONTROLS INC FARM SERVICE COOPERATIVE	PROF SVC - B&G ROADS/FUEL	478.00 34,041.31
FARM SERVICE COOPERATIVE FARMERS MUTUAL COOPERATIVE TELEPHONE COMPANY	ROADS/FOEL ROADS/UTILITIES	34,041.31 748.69
FARMER'S MUTUAL COOPERATIVE TELEPHONE COMPANY FAST DRAW	LANDSCAPING - WEST POTT SWCD	1,271.25
FAST DRAW FASTENAL COMPANY	SUPPLIES - JAIL	779.26
FERGUSON US HOLDINGS INC	SUPPLIES - JAIL	162.77
FILTER SHOP INC (THE)	SUPPLIES - B&G	389.84
FIREGUARD INC	PROF SVC - B&G	247.50
FIRST INSURANCE GROUP LLC	PROF SVC - BOARD	12,500.00
FIRST NATIONAL BANK OF OMAHA	MO BILL - CONSERVATION	1,563.37
FLEUR DE LIS MOTOR INNS INC	LODGING - SHERIFF	241.92
FMTC SWT INC	ROADS/UTILITIES	130.75
FOX CREEK FUNDRAISING LLC	PROF SVC - PUBLIC HEALTH	2,740.00
FRANK DUNN	ROADS/MATERIALS	1,176.00
FRONTIER COMMUNICATIONS OF IOWA LLC	MO BILL - COMMUNICATIONS	375.54

GALLS LLC	SUP
GARY FORRISTALL	MEE
GARY VANAERNAM	MEE
GBWH OMAHA LLC	TRA
GENEVA SCIENTIFIC INC	SUP
GENIE SERVICES	PRO
GEOCOMM INC	PRO
GEORGIA DENTON	LAN
GIBBS RENTAL & SALES	PRO
GLAXOSMITHKLINE HOLDINGS (AMERICAS) INC	SUP
GLENDALE PARADE STORE LLC	SUP
GOVCONNECTION INC	PRO
GOVERNMENT FORMS & SUPPLIES LLC	SUP
GRAHAM TIRE CO OF LINCOLN LLC	PRO
GRAPHIC COMPUTER SOLUTIONS INC	PRO
GREAT AMERICA FINANCIAL SERVICES CORPORATION	PRO
GREAT PLAINS PEST SERVICES INC	PRO
GREATER OMAHA REFRIGERATION	PRC
GREGORY L DAVIS	MED
GREGORY SOLOTH	MEE
	ADV
GRISWOLD COOPERATIVE TELEPHONE CO	ROA
GRP & ASSOCIATES INC	PRC
GUARDIANS OF NORTHEAST IOWA INC	PRC
HADLEY MIKOVEC	REIN
HAMELE GROUP INC	ROA
HARRISON COUNTY (IA)	TRA
HARRISON COUNTY RURAL ELECTRIC COOPERATIVE	MO
HARRY H WALLAR VIII	PRC
HEARTLAND CO OP	FUE
HEARTLAND FAMILY SERVICE	ACT
HEARTLAND PHOTOS & DESIGN INC	PRC
	EQU
HENRY SCHEIN INC	SUP
HGM ASSOCIATES INC	ROA
HIGHWAY SIGNING INC	ROA
HOLLY COLLINS	MEE
HOLTZ SERVICE & SMALL ENGINE LLC	ROA
HOME DEPOT USA INC	SUP
HOSE & HANDLING INC	ROA
HOTSY EQUIPMENT CO	ROA
HS MEDICAL BILLING SERVICES INC	PRO
HUEBERT FIBERBOARD INC	SUP
ICON SYSTEMS INC	SUP
IMAGE TREND INC	LICE
	SUP
INFOSAFE SHREDDING LLC	PRO
INSIGHT PUBLIC SECTOR	LICE
INTERSTATE POWERSYSTEMS INC	ROA
IOWA ASSOCIATION OF COUNTY COMMISSIONERS AND VETERAN SERVICE	REG
IOWA COMMUNITIES ASSURANCE POOL	INSU
IOWA LAW ENFORCEMENT ACADEMY	TRA
IOWA MUNICIPALITIES WORKERS COMPENSATION ASSOCIATION	WOF
IOWA PRISON INDUSTRIES	SUP
IOWA STATE ASSOCIATION OF COUNTIES	ROA
IOWA STATE SHERIFFS & DEPUTIES ASSOCIATION	REG
IOWA WASTE SERVICES HOLDING INC	PRO
IOWA WASTE SERVICES HOLDINGS INC	PRO
	TRA
IOWA WESTERN COMMUNITY COLLEGE	
	PRO
IVAN DELGADO	MED
J P COOKE COMPANY	SUP
JACKSON SERVICES INC	PRO
JAMCO ABATEMENT SERVICES INC	PRO
JAMES (JIM) CARLSON	MEE
JAMES DAMREAU	REN
JDW MIDWEST LLC	PRO
JEANETTE FOX	REN
JEBRO INCORPORATED	ROA
JEFFREY HUTCHESON	REIN
JEFFREY W ANDERSEN	ROA
JEFFS WASH & GLO	PRC
JENNIFER NELSON	REIN
JEREDITH BRANDS LLC	MO
JERROD NIELSEN	SUP
JESSE SHEA	MEE
JESSE WINDHAM	REIN
JIM HAWK TRUCK TRAILERS INC	ROA
JKL ENTERPRISES INC	PRC
JODI VANDERHEIDEN	TRA
JOEL T NIEBAUM PC	LEG
	LEG
JOHN DEERE FINANCIAL	ROA

	SUPPLIES - SWI JUV	75.39
	MEETING - BOARD	20.00
	MEETING - SWI JUV	80.64
	TRAINING - IT	2,766.00
	SUPPLIES - CONSERVATION	88.51
	PROF SVC - PUBLIC HEALTH	45.00
	PROF SVC - GIS	
		1,900.00
	LANDSCAPING - WEST POTT SWCD	8,985.00
	PROF SVC - CONSERVATION	150.00
	SUPPLIES - PUBLIC HEALTH	8,720.88
	SUPPLIES - SHERIFF	1,517.00
	PROF SVC - IT	14,598.48
	SUPPLIES - TREASURER	1,135.74
	PROF SVC - SHERIFF	614.96
	PROF SVC - CO ATTORNEY	9,500.00
	PROF SVC - SWIA MHDS REGION	111.25
	PROF SVC - B&G	347.00
	PROF SVC - PUBLIC HEALTH	266.58
	MED SVC - JAIL	2,213.33
	MEETING - BOARD	40.00
	ADVERTISEMENT - PUBLIC HEALTH	1,384.00
	ROADS/UTILITIES	36.02
	PROF SVC - PUBLIC HEALTH	639.00
	PROF SVC - SWIA MHDS REGION	300.00
	REIMB EXP - SHERIFF	286.82
	ROADS/TOOLS	21.00
	TRANSPORT - SWIA MHDS REGION	150.96
	MO BILL - COMMUNICATIONS	453.07
	PROF SVC - PUBLIC HEALTH	600.00
	FUEL - SHERIFF	110.50
	ACT/SUPPORT SVC - SWIA MHDS REGION	12.015.00
		,
	PROF SVC - CONSERVATION	471.16
	EQUIP - JAIL	40.00
	SUPPLIES - JAIL	872.06
	ROADS/ROCK PROJECT	62,439.05
	ROADS/PROJECT	85,952.36
	MEETING - VA	160.48
	ROADS/PARTS	96.51
	SUPPLIES - B&G	340.94
	ROADS/PARTS	322.68
	ROADS/SVC - HANCOCK	2,878.04
	PROF SVC - PUBLIC HEALTH	3.70
	SUPPLIES - CONSERVATION	468.00
	SUPPLIES - JAIL	188.69
	LICENSE - EMA	4,005.00
	SUPPLIES - TREASURER	4,179.04
	PROF SVC - DHS	597.00
	LICENSE - SHERIFF	121.93
	ROADS/PARTS	133.72
CE	REGISTRATION - VA	540.00
	INSURANCE - CONSERVATION	10,289.00
	TRAINING - SHERIFF	975.00
	WORK COMP - BOARD	33,545.00
	SUPPLIES - SHERIFF	1,955.56
	ROADS/REGISTRATION	240.00
	REGISTRATION - JAIL	750.00
	PROF SVC - JAIL	2,421.26
	PROF SVC - ENV HEALTH	2,254.09
	TRAINING - SWI JUV	60.00
	PROF SVC - B&G	80.00
	MED SVC - JAIL	5,156.32
	SUPPLIES - B&G	,
		656.75
	PROF SVC - B&G	376.57
	PROF SVC - NON DEPARTMENTAL	39,605.00
	MEETING - BOARD	20.00
	RENT ASSIST - GA	1,000.00
	PROF SVC - PLANNING	2,908.09
	RENT ASSIST - GA	400.00
	ROADS/SUPPLIES	4,868.80
	REIMB EXP - MED EXAMINER	68.88
	ROADS/TIRES - 408	1,369.07
	PROF SVC - SHERIFF	220.00
	REIMB EXP - MED EXAMINER	28.00
	MO BILL - B&G	24,156.98
	SUPPLIES - SHERIFF	100.00
	MEETING - VA	107.17
	REIMB EXP - SHERIFF	196.10
	ROADS/PARTS	1,335.14
	PROF SVC - SWIA MHDS REGION	34.66
	TRANSCRIPTS - CO ATTORNEY	56.00
	LEGAL SVC - SWIA MHDS REGION	936.00
	ROADS/PARTS	2,681.20

JOHN J FISCHER	MEETING - BOARD	20.00
JOHN W GASPARINI INC JON THOMAS	SUPPLIES - JAIL MED SVC - JAIL	2,614.08 6,973.55
JONATHAN HILZ	REIMB EXP - SHERIFF	6,973.55 306.02
JONATHAN POORE	REIMB EXP - JAIL	101.28
JONATHAN FENNER	REINB EXP - CONSERVATION	81.03
JP BORING CO	PROF SVC - ENV HEALTH	5,704.30
JULIE JAMESON	TRANSCRIPTS - CO ATTORNEY	59.50
JUSTIN SCHULTZ	REIMB EXP - BOARD	265.98
KAREN ANDERSON	MEETING - PLANNING	74.64
KAREN FOREMAN	REIMB EXP - MED EXAMINER	93.52
KEAST FORD LINCOLN MERCURY INC	ROADS/REPAIR - 404	147.00
		525.00
KIESLERS POLICE SUPPLY INC KONE INC	SUPPLIES - SHERIFF PROF SVC - JAIL	1,077.60 298.04
KRISTINA M RICHEY	REIMB EXP - SWIA MHDS REGION	751.52
KRONOS SAASHR INC	PROF SVC - IT	1,044.60
LAB SOURCE INC	SUPPLIES - JAIL	3,483.00
LANGUAGE LINE SERVICE INC	PROF SVC - COMMUNICATIONS	133.33
LARSEN SUPPLY CO	SUPPLIES - CONSERVATION	1,578.35
LAWSON PRODUCTS INC	ROADS/SUPPLIES	196.51
LEA A VOSS	REIMB EXP - TREASURER	329.84
LEE BHM CORP	PUBLICATIONS - BOARD	2,921.98
LEROY HANSEN	MEETING - BOARD	20.00
LINDA BURNS LONNIE MAYBERRY	REIMB EXP - WIC MEETING - SWI JUV	29.64
LYMAN RICHEY CORPORATION	ROADS/MATERIALS	19.04 15,466.66
LYNN GROBE	REIMB EXP - BOARD	786.56
LYNN LEADERS	MEETING - PLANNING	101.52
MAIL SERVICES LLC	PROF SVC - TREASURER	3.222.53
MARCO TECHNOLOGIES LLC	MO BILL - SWI JUV	199.00
MARILYN KENNEDY	REIMB EXP - AUDITOR	88.19
MARK SHOEMAKER	REIMB EXP - CONSERVATION	205.28
MARLIN JENSON	MEETING - BOARD	20.00
MARLOW WHITE UNIFORMS INC	PROF SVC - SHERIFF	2,889.30
MASTERS TOUCH LLC (THE)	POSTAGE - TREASURER	7,030.50
MATHESON TRI GAS INC	ROADS/SUPPLIES	148.97
MAURA GOALEY MCKESSON MEDICAL SURGICAL INC	LEGAL SVC - BOARD SUPPLIES - PUBLIC HEALTH	834.50 97.38
MCMULLEN FORD INC	ROADS/REPAIR	6,429.43
MECO-HENNE CONTRACTING INC	PROF SVC - B&G/NON-DEPARTMENTAL	385,000.00
MELVIN LARSEN	ROADS/MOWING	160.00
MENARDS INC	ROADS/SUPPLIES	2,064.05
MERRIMACK COUNTY (NH)	SVC FEES - BOARD	69.00
MICHAEL COPELAND	REIMB EXP - CO ATTORNEY	74.31
MICHAEL GENEREUX	MEETING - PLANNING	106.00
MICHAEL GUTTAU	MEETING - VA	136.96
MICHAEL J OLSON	MEETING - SWI JUV	54.88
MICHAEL TODD & COMPANY INC	ROADS/SUPPLIES	170.64
	MO BILL - JAIL	50,019.25
MIDLANDS HUMANE SOCIETY MIDWEST AUTOMATIC FIRE SPRINKER	CONTRACT - ANIMAL CONTROL PROF SVC - JAIL	7,121.63 2,167.00
MIDWEST CARD & ID SOLUTIONS LLC	PROF SVC - EMA	1,250.00
MIDWEST MEDICAL AND SAFETY INC	SUPPLIES - B&G	367.70
MIDWEST SPECIAL SERVICES INC	TRANSPORT - JAIL	1,090.80
MILLER ORTHOPAEDIC AFFILIATES PC	MED SVC - JAIL	1,950.00
MILLS COUNTY (IA)	SVC FEES - BOARD	46.00
MIRANDA WACHTER	REIMB EXP - SWIA MHDS REGION	43.12
MMB LLC	ROADS/PARTS	1,833.41
MONTGOMERY COUNTY (IA)	TRANSPORT - SWIA MHDS REGION	296.16
	PROF SVC - COMMUNICATIONS	418.68
MUNICIPAL HOUSING AGENCY NATE ECKLEY	RENT ASSIST - GA PROF SVC - PUBLIC HEALTH	50.00 2,665.00
NCH CORPORATION	PROF SVC - POBLIC HEALTH PROF SVC - JAIL	675.20
NEARMAP US INC	PROF SVC - IT	8,000.00
NEBRASKA MACHINERY COMPANY	ROADS/SVC	7,035.32
NEXTAFF GROUP LLC	MED SVC - PUBLIC HEALTH	615.00
NISHNA PRODUCTIONS INC	JOB GRANT - SWIA MHDS REGION	3,012.00
NISHNABOTNA VALLEY RURAL ELECTRIC COOPERATIVE	ROADS/UTILITIES	2,302.42
OAKLAND HISTORICAL SOCIETY (THE)	REIMB GRANT - BOARD	456.41
	SUPPLIES - COMMUNICATIONS	3,599.34
OHALLORAN INTERNATIONAL INC	ROADS/REPAIR - 350	1,351.21
OLSON BROTHERS CONSTRUCTION CO	PROF SVC - SWI JUV	3,457.00
OMAHA COMPOUND COMPANY OMAHA PUBLIC POWER DISTRICT	SUPPLIES - JAIL UTILITY ASSIST - GA	5,262.00 85.00
OMAHA PUBLIC POWER DISTRICT	ROADS/SUPPLIES	362.15
OMAHA TRUCK CENTER COMPANY INC	ROADS/REPAIR - 374	15,361.79
OMG MIDWEST INC	ROADS/MATERIALS	864.70
OMG MIDWEST INC	ROADS/MATERIALS	3,933.75
OMNI CENTRE LLC	RENT - WIC	1,983.00
OPERATION TRIANGLE LLC	PROF SVC - B&G	3,740.00
PAGE COUNTY (IA)	TRANSPORT - SWIA MHDS REGION	264.00

PARALLEL TECHNOLOGIES INC PARTNERSHIP FOR PROGRESS INC PAUL LEES PAUL SMITH PAUL THIES PEGGY DUFFEY PEOPLESERVICE INC PERFORMANCE CHRYSLER JEEP DODGE INC PHILLIP RHODES PITTSBURGH PIPE & SUPPLY CORP POINT OF VIEW STRATEFIES LLC POPCO INC POTTAWATTAMIE COUNTY BOARD OF SUPERVISORS POTTAWATTAMIE ARTS/CULTURE ENTERTAINMENT (PACE) POTTAWATTAMIE COUNTY POTTAWATTAMIE COUNTY AUDITOR POTTAWATTAMIE COUNTY CONSERVATION BOARD POTTAWATTAMIE COUNTY SHERIFF PREMIER TECH INC PREMIER TECH INC PRIDE GROUP INC (THE) PRIME COMMUNICATIONS INC PROFESSIONAL RESEARCH CONSULTANTS INC QUADIENT INC QUADIENT LEASING USA INC **R & S WASTE DISPOSAL LLC** RAFAEL RODRIGUEZ RANDY LEE RAY MARTIN COMPANY OF OMAHA RDG IA INC **RDO TRUCK CENTER CO** RED OAK WELDING SUPPLIES REGIONAL WATER INC **RICHARD C ROSAS** RICHARD DEAN SCHNITKER RIVERBEND APARTMENTS LLC ROBERT YARD ROGER BRANNAN RONALD JAMES CISAR RONALD LAINSON RYAN PENNEY S & B FEEDYARD INC S & L SANITATION ENTERPRISES INC SAFETY & HEALTH COUNCIL OF GREATER OMAHA INC SAINT JOHN LUTHERAN CHURCH SAM ASHER COMPUTING SERVICES INC SANDAU BROTHERS SIGN COMPANY INC SAPP BROS INC SARPY COUNTY (NE) SCHILDBERG CONSTRUCTION COMPANY INC SCOTT BELT SDJD BROWN INC SHELBY COUNTY (IA) SHELLEY WELTER SIOUX COUNTY (IA) SMART WAVE TECHNOLOGIES LLC SNAP ON INCORPORATED SONYA KENNEDY SOUTHWEST IOWA MENTAL HEALTH CENTER SOUTHWEST IOWA PLANNING COUNCIL SPECTECH INC STA BILT CONSTRUCTION CO INC STAPLES INC STAR EQUIPMENT LTD STATE INDUSTRIAL PRODUCTS CORPORATION STATE OF IOWA STATE OF IOWA EDUCATION IOWA PUBLIC BROADCASTING DIVISION STATE OF IOWA, SECRETARY OF STATE STATE OF SOUTH DAKOTA STATE UNIVERSITY OF IOWA STELLA HUERTER STEVEN PIERCE SUNDQUIST ENGINEERING PC SUZANNE WATSON SWI JUVENILE EMERGENCY SYMPHONY DIAGNOSTIC SERVICES NO 1 SYNCHRONY BANK T HALL ABC INC T W ENTERPRISES INC T627 INC TAMMY DEYEAGER TAZEWELL COUNTY (IL)

PROF SVC - NON DEPARTMENTAL	27 022 51
	27,033.51
RCF - SWIA MHDS REGION	43,902.50
MEETING - BOARD	20.00
PROF SVC - B&G	4,951.00
ROADS/UTILITIES - CARSON	179.40
RENT ASSIST - SWIA MHDS REGION	295.00
UTILITY ASSIST - GA	68.72
PROF SVC - SHERIFF	145.00
PROF SVC - CONSERVATION	2,490.00
ROADS/MATERIALS	4,480.00
PROF SVC - PUBLIC HEALTH	2,637.50
MO BILL - PLANNING	115.25
INDRECT COST - WIC	2,731.25
CAPITAL CAMPAIGN - BOARD	25,000.00
DRAINAGE TAXES - CONSERVATION	45.00
ANNUAL BILLING - SWI JUV	15,828.41
PROCESSING FEES - CONSERVATION	1,114.55
TRANSPORT SVC FEES - BOARD	10,812.63
PROF SVC - CONSERVATION	582.00
PROF SVC - CONSERVATION	163.00
RCF - SWIA MHDS REGION	17,262.40
EQUIP - NON-DEPARTMENTAL	1,791.59
PROF SVC - PUBLIC HEALTH	32,000.00
POSTAGE - VARIOUS	2,580.43
PROF SVC - TREASURER	1,549.23
ROADS/UTILITIES	1,294.78
REIMB EXP - IT	36.40
SUPPLIES - SHERIFF	199.50
PROF SVC - B&G	14,195.50
PROF SVC - NON DEPARTMENTAL	5,650.17
ROADS/PARTS - 333	114.96
ROADS/RENT	214.10
MO BILL - CONSERVATION	1,762.40
PROF SVC - JAIL	2,542.00
MEETING - BOARD	20.00
RENT ASSIST - VA	1,740.00
PROF SVC - CONSERVATION	825.00
REIMB EXP - JAIL	160.08
PRESENTER - CONSERVATION	750.00
ROADS/UTILITIES - CENTRAL	195.00
REIMB EXP - CONSERVATION	179.96
PROF SVC - CONSERVATION	265.00
MO BILL - CONSERVATION	218.00
REGISTRATION - HR/RISK	749.00
MO BILL - CONSERVATION	25.00
MO BILL - IT	279.17
PROF SVC - PUBLIC HEALTH	9,211.00
FUEL - SHERIFF	10,793.39
SVC FEES - SHERIFF	24.35
ROADS/ROCK	168,636.08
REIMB EXP - BOARD	236.96
PROF SVC - SHERIFF	6,168.94
REIMB EXP - SWIA MHDS REGION	535.84
REIMB EXP - SWIA MHDS REGION	434.00
MH ADVOCATE - SWIA MHDS REGION	93.09
PROF SVC - IT	622.35
ROADS/TOOLS	180.19
TRANSCRIPTS - CO ATTORNEY	352.50
CRISIS SVC - SWIA MHDS REGION	8,658.00
PROF SVC - PUBLIC HEALTH	592.73
PROF SVC - IT	10.948.14
ROADS/PROJECT	669,510.85
SUPPLIES - CO ATTORNEY	1,127.82
ROADS/PARTS	2,124.27
ROADS/SUPPLIES	705.18
QTRLY BILLING - COMMUNICATIONS	10,897.50
RENT - COMMUNICATIONS	1,105.61
PROF SVC - AUDITOR	11,683.88
ROADS/CONFERENCE REGISTRATION	100.00
PROF SVC - ENV HEALTH	893.50
MEETING - PLANNING	48.52
MEETING - PLANNING	40.52
DRAINAGE - 2019 FLOOD - SOUTH NOBLE - PROF SVC	1,405.00
REIMB EXP - SWIA MHDS REGION	410.52
QTRLY BILL - BOARD	266,405.88
MED SVC - JAIL	536.00
MO BILL - CONSERVATION	361.90
SUPPLIES - B&G	301.00
	107 30
RUADS/REPAIR	107.30 158.49
ROADS/REPAIR PROF SVC - JAIL	158.49
PROF SVC - JAIL	158.49 1,140.00
	158.49

TERRACON CONSULTANTS INC	PROF SVC - BOARD	3,550.50
THERMO KING CHRISTENSEN	ROADS/TOOLS	413.12
THIELE GEOTECH INC	PROF SVC - B&G/NON-DEPARTMENTAL	13,954.50
THINK VIDEO LLC	PROF SVC - CO ATTORNEY	1,269.80
TIMOTHY WICHMAN	REIMB EXP - BOARD	316.72
TONY SMITH	MEETING - SWI JUV	53.76
TORYANN CROZIER	PROF SVC - CONSERVATION	290.00
TRANSUNION RISK AND ALTERNATIVE DATA SOLUTIONS INC	PROF SVC - SHERIFF	75.00
TRAVIS GAYER	MEETING - BOARD	40.00
TREASURER OF STATE OF IOWA	MEETING - BOARD MED SVC - SWIA MHDS REGION	35,472.49
TREASORER OF STATE OF IOWA		,
	PROF SVC - SWI JUV	4,051.12
TRICIA JONES	MED SVC - SWI JUV	330.00
TW VENDING INC	SUPPLIES - JAIL	569.40
ULTEIG ENGINEERS INC	ROADS/SVC	978.50
UNITED CHURCH OF AVOCA	RENT - WIC	50.00
UNITED STATES CELLULAR CORPORATION	MO BILL - COMMUNICATIONS	333.02
UNITED STATES POSTAL SERVICE	CALLER SVC - DHS	1,624.00
US BANK NATIONAL ASSOCIATION	MO BILL - COMMUNICATIONS	28,828.07
US BANK NATIONAL ASSOCIATION	MO BILL - VARIOUS	6,259.00
US POSTAL SERVICE (QUADIENT)	POSTAGE - TREASURER	12,000.00
VAN WALL EQUIPMENT	ROADS/REPAIR	457.78
VERMEER SALES & SERVICE INC	ROADS/PARTS - 602	268.45
VINCE GUYER	REIMB EXP - SHERIFF	89.76
VISUAL EDGE INC	PROF SVC - GIS	698.95
VISUAL EDGE INC	ROADS/SUPPLIES - CENTRAL	55.93
VOCATIONAL DEVELOPMENT CENTER INC	JOB GRANT - SWIA MHDS REGION	5,140.50
VOLANO SOFTWARE LLC	PROF SVC - CO ATTORNEY	700.00
W W GRAINGER INC	SUPPLIES - B&G	2,026.82
WALNUT TELEPHONE COMPANY INC	MO BILL - COMMUNICATIONS	595.49
WELLS FARGO FINANCIAL LEASING INC	PROF SVC - DHS	971.62
WENDELL R HOTZE	PROF SVC - CONSERVATION	1,250.00
WEST PUBLISHING CORPORATION	PROF SVC - CO ATTORNEY	4,598.18
WESTERN ENGINEERING COMPANY INC	PROF SVC - CONSERVATION/NON-DEPARTMENTAL	393,362.00
	SUPPLIES - B&G	,
		203.26
WEX BANK	ROADS/FUEL	27,682.27
WILLIAM DOOLEY	MEETING - VA	120.84
WINDSTREAM HOLDINGS INC	MO BILL - COMMUNICATIONS	423.48
WITT OBRIENS LLC	PROF SVC - PUBLIC HEALTH	25,462.50
YLONDA MAGUIRE	REIMB EXP - SWIA MHDS REGION	451.04
YOUTH & SHELTER SERVICES INC	SHELTER CARE - DHS	4,231.80
ZACHARIE NORMAN	REIMB EXP - SHERIFF	79.06
ZION RECOVERY SERVICES INC	TLP - SWIA MHDS REGION	
		7,440.00
		7,440.00 3,715,268.46
		3,715,268.46
Fund		3,715,268.46 Payment Amount
Fund 0001 - GENERAL BASIC FUND		3,715,268.46 Payment Amount 577,015.14
Fund 0001 - GENERAL BASIC FUND 0002 - GENERAL SUPPLEMENTAL FUND		3,715,268.46 Payment Amount 577,015.14 365,962.27
Fund 0001 - GENERAL BASIC FUND 0002 - GENERAL SUPPLEMENTAL FUND 0003 - GAMBLING RESOURCES FUND		3,715,268.46 Payment Amount 577,015.14 365,962.27 51,103.41
Fund 0001 - GENERAL BASIC FUND 0002 - GENERAL SUPPLEMENTAL FUND 0003 - GAMBLING RESOURCES FUND 0005 - WIC/FEDERAL FUNDING FUND		3,715,268.46 Payment Amount 577,015.14 365,962.27 51,103.41 5,222.63
Fund 0001 - GENERAL BASIC FUND 0002 - GENERAL SUPPLEMENTAL FUND 0003 - GAMBLING RESOURCES FUND 0005 - WIC/FEDERAL FUNDING FUND 0007 - LOST CONSERVATION FUND		3,715,268.46 Payment Amount 577,015.14 365,962.27 51,103.41 5,222.63 5,541.40
Fund 0001 - GENERAL BASIC FUND 0002 - GENERAL SUPPLEMENTAL FUND 0003 - GAMBLING RESOURCES FUND 0005 - WIC/FEDERAL FUNDING FUND		3,715,268.46 Payment Amount 577,015.14 365,962.27 51,103.41 5,222.63
Fund 0001 - GENERAL BASIC FUND 0002 - GENERAL SUPPLEMENTAL FUND 0003 - GAMBLING RESOURCES FUND 0005 - WIC/FEDERAL FUNDING FUND 0007 - LOST CONSERVATION FUND		3,715,268.46 Payment Amount 577,015.14 365,962.27 51,103.41 5,222.63 5,541.40
Fund 0001 - GENERAL BASIC FUND 0002 - GENERAL SUPPLEMENTAL FUND 0003 - GAMBLING RESOURCES FUND 0005 - WIC/FEDERAL FUNDING FUND 0007 - LOST CONSERVATION FUND 0011 - RURAL SERVICES BASIC FUND		3,715,268.46 Payment Amount 577,015.14 365,962.27 51,103.41 5,222.63 5,541.40 24,398.49
Fund 0001 - GENERAL BASIC FUND 0002 - GENERAL SUPPLEMENTAL FUND 0003 - GAMBLING RESOURCES FUND 0005 - WIC/FEDERAL FUNDING FUND 0007 - LOST CONSERVATION FUND 0011 - RURAL SERVICES BASIC FUND 0017 - CO ATTORNEY DEL FINE COLLECT FUN		3,715,268.46 Payment Amount 577,015.14 365,962.27 51,103.41 5,222.63 5,541.40 24,398.49 292.98
Fund 0001 - GENERAL BASIC FUND 0002 - GENERAL SUPPLEMENTAL FUND 0003 - GAMBLING RESOURCES FUND 0005 - WIC/FEDERAL FUNDING FUND 0007 - LOST CONSERVATION FUND 0011 - RURAL SERVICES BASIC FUND 0017 - CO ATTORNEY DEL FINE COLLECT FUN 0019 - PROPERTY ACQUISITION & IMPROVEMENT FUND		3,715,268.46 Payment Amount 577,015.14 365,962.27 51,103.41 5,222.63 5,541.40 24,398.49 292.98 274,564.09 1,144,804.12
Fund 0001 - GENERAL BASIC FUND 0002 - GENERAL SUPPLEMENTAL FUND 0003 - GAMBLING RESOURCES FUND 0005 - WIC/FEDERAL FUNDING FUND 0007 - LOST CONSERVATION FUND 0011 - RURAL SERVICES BASIC FUND 0017 - CO ATTORNEY DEL FINE COLLECT FUN 0019 - PROPERTY ACQUISITION & IMPROVEMENT FUND 0020 - SECONDARY ROADS FUND 0023 - REAP FUND		3,715,268.46 Payment Amount 577,015.14 365,962.27 51,103.41 5,222.63 5,541.40 24,398.49 292.98 274,564.09 1,144,804.12 871.56
Fund 0001 - GENERAL BASIC FUND 0002 - GENERAL SUPPLEMENTAL FUND 0003 - GAMBLING RESOURCES FUND 0005 - WIC/FEDERAL FUNDING FUND 0007 - LOST CONSERVATION FUND 0011 - RURAL SERVICES BASIC FUND 0011 - CO ATTORNEY DEL FINE COLLECT FUN 0019 - PROPERTY ACQUISITION & IMPROVEMENT FUND 0020 - SECONDARY ROADS FUND 0023 - REAP FUND 0027 - CO CONSERV LAND ACQ		3,715,268.46 Payment Amount 577,015.14 365,962.27 51,103.41 5,222.63 5,541.40 24,398.49 292.98 274,564.09 1,144,804.12 871.56 8,463.60
Fund 0001 - GENERAL BASIC FUND 0002 - GENERAL SUPPLEMENTAL FUND 0003 - GAMBLING RESOURCES FUND 0005 - WIC/FEDERAL FUNDING FUND 0007 - LOST CONSERVATION FUND 0011 - RURAL SERVICES BASIC FUND 0017 - CO ATTORNEY DEL FINE COLLECT FUN 0019 - PROPERTY ACQUISITION & IMPROVEMENT FUND 0020 - SECONDARY ROADS FUND 0023 - REAP FUND 0027 - CO CONSERV LAND ACQ 0036 - LOST SOIL CONS WEST FUND		3,715,268.46 Payment Amount 577,015.14 365,962.27 51,103.41 5,222.63 5,541.40 24,398.49 292.98 274,564.09 1,144,804.12 871.56 8,463.60 10,256.25
Fund 0001 - GENERAL BASIC FUND 0002 - GENERAL SUPPLEMENTAL FUND 0003 - GAMBLING RESOURCES FUND 0007 - LOST CONSERVATION FUND 0011 - RURAL SERVICES BASIC FUND 0017 - CO ATTORNEY DEL FINE COLLECT FUN 0019 - PROPERTY ACQUISITION & IMPROVEMENT FUND 0020 - SECONDARY ROADS FUND 0023 - REAP FUND 0027 - CO CONSERV LAND ACQ 0036 - LOST SOIL CONS WEST FUND 1610 - BOND SERIES 2018 CAPITAL FUND		3,715,268.46 Payment Amount 577,015.14 365,962.27 51,103.41 5,222.63 5,541.40 24,398.49 292.98 274,564.09 1,144,804.12 871.56 8,463.60 10,256.25 7,532.94
Fund 0001 - GENERAL BASIC FUND 0002 - GENERAL SUPPLEMENTAL FUND 0003 - GAMBLING RESOURCES FUND 0005 - WIC/FEDERAL FUNDING FUND 0007 - LOST CONSERVATION FUND 0011 - RURAL SERVICES BASIC FUND 0017 - CO ATTORNEY DEL FINE COLLECT FUN 0019 - PROPERTY ACQUISITION & IMPROVEMENT FUND 0020 - SECONDARY ROADS FUND 0023 - REAP FUND 0027 - CO CONSERV LAND ACQ 0036 - LOST SOIL CONS WEST FUND 1610 - BOND SERIES 2018 CAPITAL FUND 1620 - BOND SERIES 2020A CAPITAL FUND		3,715,268.46 Payment Amount 577,015.14 365,962.27 51,103.41 5,222.63 5,541.40 24,398.49 292.98 274,564.09 1,144,804.12 871.56 8,463.60 10,256.25 7,532.94 490,726.49
Fund 0001 - GENERAL BASIC FUND 0002 - GENERAL SUPPLEMENTAL FUND 0003 - GAMBLING RESOURCES FUND 0005 - WIC/FEDERAL FUNDING FUND 0007 - LOST CONSERVATION FUND 0011 - RURAL SERVICES BASIC FUND 0017 - CO ATTORNEY DEL FINE COLLECT FUN 0019 - PROPERTY ACQUISITION & IMPROVEMENT FUND 0020 - SECONDARY ROADS FUND 0023 - REAP FUND 0027 - CO CONSERV LAND ACQ 0036 - LOST SOIL CONS WEST FUND 1610 - BOND SERIES 2018 CAPITAL FUND 1620 - BOND SERIES 2021A CAPITAL FUND		3,715,268.46 Payment Amount 577,015.14 365,962.27 51,103.41 5,222.63 5,541.40 24,398.49 292.98 274,564.09 1,144,804.12 871.56 8,463.60 10,256.25 7,532.94 490,726.49 11,570.14
Fund 0001 - GENERAL BASIC FUND 0002 - GENERAL SUPPLEMENTAL FUND 0003 - GAMBLING RESOURCES FUND 0005 - WIC/FEDERAL FUNDING FUND 0007 - LOST CONSERVATION FUND 0011 - RURAL SERVICES BASIC FUND 0017 - CO ATTORNEY DEL FINE COLLECT FUN 0019 - PROPERTY ACQUISITION & IMPROVEMENT FUND 0020 - SECONDARY ROADS FUND 0023 - REAP FUND 0027 - CO CONSERV LAND ACQ 0036 - LOST SOIL CONS WEST FUND 1610 - BOND SERIES 2018 CAPITAL FUND 1630 - BOND SERIES 2021A CAPITAL FUND 1640 - BOND SERIES 2021B CAPITAL FUND		3,715,268.46 Payment Amount 577,015.14 365,962.27 51,103.41 5,222.63 5,541.40 24,398.49 292.98 274,564.09 1,144,804.12 871.56 8,463.60 10,256.25 7,532.94 490,726.49 11,570.14 473,435.57
Fund 0001 - GENERAL BASIC FUND 0002 - GENERAL SUPPLEMENTAL FUND 0003 - GAMBLING RESOURCES FUND 0005 - WIC/FEDERAL FUNDING FUND 0007 - LOST CONSERVATION FUND 0011 - RURAL SERVICES BASIC FUND 0017 - CO ATTORNEY DEL FINE COLLECT FUN 0019 - PROPERTY ACQUISITION & IMPROVEMENT FUND 0020 - SECONDARY ROADS FUND 0023 - REAP FUND 0027 - CO CONSERV LAND ACQ 0036 - LOST SOIL CONS WEST FUND 1610 - BOND SERIES 2018 CAPITAL FUND 1620 - BOND SERIES 2021A CAPITAL FUND 1640 - BOND SERIES 2021B CAPITAL FUND 1640 - BOND SERIES 2021B CAPITAL FUND 1700 - BIKE TRAIL FUND		3,715,268.46 Payment Amount 577,015.14 365,962.27 51,103.41 5,222.63 5,541.40 24,398.49 292.98 274,564.09 1,144,804.12 871.56 8,463.60 10,256.25 7,532.94 490,726.49 11,570.14 473,435.57 5,650.17
Fund 0001 - GENERAL BASIC FUND 0002 - GENERAL SUPPLEMENTAL FUND 0003 - GAMBLING RESOURCES FUND 0007 - LOST CONSERVATION FUND 0011 - RURAL SERVICES BASIC FUND 0017 - CO ATTORNEY DEL FINE COLLECT FUN 0019 - PROPERTY ACQUISITION & IMPROVEMENT FUND 0020 - SECONDARY ROADS FUND 0023 - REAP FUND 0027 - CO CONSERV LAND ACQ 0036 - LOST SOIL CONS WEST FUND 1610 - BOND SERIES 2018 CAPITAL FUND 1620 - BOND SERIES 2021A CAPITAL FUND 1630 - BOND SERIES 2021B CAPITAL FUND 1640 - BOND SERIES 2021B CAPITAL FUND 1640 - BOND SERIES 2021B CAPITAL FUND 1700 - BIKE TRAIL FUND 4000 - EMER MANAGEMENT SERVICE FUND		3,715,268.46 Payment Amount 577,015.14 365,962.27 51,103.41 5,222.63 5,541.40 24,398.49 292.98 274,564.09 1,144,804.12 871.56 8,463.60 10,256.25 7,532.94 490,726.49 11,570.14 473,435.57 5,650.17 14,730.80
Fund 0001 - GENERAL BASIC FUND 0002 - GENERAL SUPPLEMENTAL FUND 0003 - GAMBLING RESOURCES FUND 0007 - LOST CONSERVATION FUND 0011 - RURAL SERVICES BASIC FUND 0017 - CO ATTORNEY DEL FINE COLLECT FUN 0019 - PROPERTY ACQUISITION & IMPROVEMENT FUND 0020 - SECONDARY ROADS FUND 0023 - REAP FUND 0027 - CO CONSERV LAND ACQ 0036 - LOST SOIL CONS WEST FUND 1610 - BOND SERIES 2018 CAPITAL FUND 1620 - BOND SERIES 2021A CAPITAL FUND 1640 - BOND SERIES 2021B CAPITAL FUND 1640 - BOND SERIES 2021B CAPITAL FUND 1700 - BIKE TRAIL FUND 4000 - EMER MANAGEMENT SERVICE FUND 4010 - E911 FUND		3,715,268.46 Payment Amount 577,015.14 365,962.27 51,103.41 5,222.63 5,541.40 24,398.49 292.98 274,564.09 1,144,804.12 871.56 8,463.60 10,256.25 7,532.94 490,726.49 11,570.14 473,435.57 5,650.17 14,730.80 24,622.96
Fund 0001 - GENERAL BASIC FUND 0002 - GENERAL SUPPLEMENTAL FUND 0003 - GAMBLING RESOURCES FUND 0007 - LOST CONSERVATION FUND 0011 - RURAL SERVICES BASIC FUND 0017 - CO ATTORNEY DEL FINE COLLECT FUN 0019 - PROPERTY ACQUISITION & IMPROVEMENT FUND 0020 - SECONDARY ROADS FUND 0023 - REAP FUND 0027 - CO CONSERV LAND ACQ 0036 - LOST SOIL CONS WEST FUND 1610 - BOND SERIES 2018 CAPITAL FUND 1620 - BOND SERIES 2021A CAPITAL FUND 1630 - BOND SERIES 2021B CAPITAL FUND 1640 - BOND SERIES 2021B CAPITAL FUND 1640 - BOND SERIES 2021B CAPITAL FUND 1700 - BIKE TRAIL FUND 4000 - EMER MANAGEMENT SERVICE FUND		3,715,268.46 Payment Amount 577,015.14 365,962.27 51,103.41 5,222.63 5,541.40 24,398.49 292.98 274,564.09 1,144,804.12 871.56 8,463.60 10,256.25 7,532.94 490,726.49 11,570.14 473,435.57 5,650.17 14,730.80
Fund 0001 - GENERAL BASIC FUND 0002 - GENERAL SUPPLEMENTAL FUND 0003 - GAMBLING RESOURCES FUND 0007 - LOST CONSERVATION FUND 0011 - RURAL SERVICES BASIC FUND 0017 - CO ATTORNEY DEL FINE COLLECT FUN 0019 - PROPERTY ACQUISITION & IMPROVEMENT FUND 0020 - SECONDARY ROADS FUND 0023 - REAP FUND 0027 - CO CONSERV LAND ACQ 0036 - LOST SOIL CONS WEST FUND 1610 - BOND SERIES 2018 CAPITAL FUND 1620 - BOND SERIES 2021A CAPITAL FUND 1640 - BOND SERIES 2021B CAPITAL FUND 1640 - BOND SERIES 2021B CAPITAL FUND 1700 - BIKE TRAIL FUND 4000 - EMER MANAGEMENT SERVICE FUND 4010 - E911 FUND		3,715,268.46 Payment Amount 577,015.14 365,962.27 51,103.41 5,222.63 5,541.40 24,398.49 292.98 274,564.09 1,144,804.12 871.56 8,463.60 10,256.25 7,532.94 490,726.49 11,570.14 473,435.57 5,650.17 14,730.80 24,622.96
Fund 0001 - GENERAL BASIC FUND 0002 - GENERAL SUPPLEMENTAL FUND 0003 - GAMBLING RESOURCES FUND 0007 - LOST CONSERVATION FUND 0011 - RURAL SERVICES BASIC FUND 0017 - CO ATTORNEY DEL FINE COLLECT FUN 0019 - PROPERTY ACQUISITION & IMPROVEMENT FUND 0020 - SECONDARY ROADS FUND 0023 - REAP FUND 0027 - CO CONSERV LAND ACQ 0036 - LOST SOIL CONS WEST FUND 1610 - BOND SERIES 2018 CAPITAL FUND 1620 - BOND SERIES 2021A CAPITAL FUND 1630 - BOND SERIES 2021B CAPITAL FUND 1640 - BOND SERIES 2021B CAPITAL FUND 1700 - BIKE TRAIL FUND 4000 - EMER MANAGEMENT SERVICE FUND 4010 - E911 FUND 4155 - MHDS REGION FUND		3,715,268.46 Payment Amount 577,015.14 365,962.27 51,103.41 5,222.63 5,541.40 24,398.49 292.98 274,564.09 1,144,804.12 871.56 8,463.60 10,256.25 7,532.94 490,726.49 11,570.14 473,435.57 5,650.17 14,730.80 24,622.96 186,361.85
Fund 0001 - GENERAL BASIC FUND 0002 - GENERAL SUPPLEMENTAL FUND 0003 - GAMBLING RESOURCES FUND 0005 - WIC/FEDERAL FUNDING FUND 0007 - LOST CONSERVATION FUND 0011 - RURAL SERVICES BASIC FUND 0017 - CO ATTORNEY DEL FINE COLLECT FUN 0019 - PROPERTY ACQUISITION & IMPROVEMENT FUND 0020 - SECONDARY ROADS FUND 0023 - REAP FUND 0027 - CO CONSERV LAND ACQ 0036 - LOST SOIL CONS WEST FUND 1610 - BOND SERIES 2018 CAPITAL FUND 1620 - BOND SERIES 2020A CAPITAL FUND 1630 - BOND SERIES 2021B CAPITAL FUND 1640 - BOND SER		3,715,268.46 Payment Amount 577,015.14 365,962.27 51,103.41 5,222.63 5,541.40 24,398.49 292.98 274,564.09 1,144,804.12 871.56 8,463.60 10,256.25 7,532.94 490,726.49 11,570.14 473,435.57 5,650.17 14,730.80 24,622.96 186,361.85 27,279.60
Fund 0001 - GENERAL BASIC FUND 0002 - GENERAL SUPPLEMENTAL FUND 0003 - GAMBLING RESOURCES FUND 0005 - WIC/FEDERAL FUNDING FUND 0007 - LOST CONSERVATION FUND 0011 - RURAL SERVICES BASIC FUND 0017 - CO ATTORNEY DEL FINE COLLECT FUN 0019 - PROPERTY ACQUISITION & IMPROVEMENT FUND 0020 - SECONDARY ROADS FUND 0023 - REAP FUND 0027 - CO CONSERV LAND ACQ 0036 - LOST SOIL CONS WEST FUND 1610 - BOND SERIES 2018 CAPITAL FUND 1620 - BOND SERIES 2021A CAPITAL FUND 1630 - BOND SERIES 2021B CAPITAL FUND 1640 - BOND SERIES 2021B CAPITAL FUND 1700 - BIKE TRAIL FUND 4000 - EMER MANAGEMENT SERVICE FUND 4155 - MHDS REGION FUND 5400 - JUVENILE DETENTION		3,715,268.46 Payment Amount 577,015.14 365,962.27 51,103.41 5,222.63 5,541.40 24,398.49 292.98 274,564.09 1,144,804.12 871.56 8,463.60 10,256.25 7,532.94 490,726.49 11,570.14 473,435.57 5,650.17 14,730.80 24,622.96 186,361.85 27,279.60 3,457.00

# Scheduled Sessions

**Grant Anderson/MAPA** 

Discussion and/or decision to approve Cornerstone Commercial Contractors pay request no. 4 for downtown rehab construction work in Carson/Macedonia.



September 29, 2021

Pottawattamie County Board of Supervisors 227 S. 6<sup>th</sup> Street Council Bluffs, IA 51501

RE: Carson / Macedonia Downtown Rehab Cornerstone Commercial Contractors Pay Request no. 4

Dear County Board Members:

Cornerstone Commercial Contractor's pay application of \$77,602.51 is proposed to be paid by the following grant sources:

- Iowa CDBG: \$46,044
- Iowa West CITIES: \$31,558

Carson and Macedonia request payment by the County for the CDBG portion of the pay application, which will be reimbursed by the Iowa Economic Development Authority (IEDA).

Respectfully,

Grant Anderson Community & Economic Development Planner

2222 Cuming Street Omaha, NE 68102-4328 402-444-6866 р 402-342-0949 г www.mapacog.org mapa@mapacog.org

PAY	MENT APPLICA	TION						Page	1
TO: FROM: FOR:	Pottawattamie County, lo 227 South 6th St Council Bluffs, IA 51501 Cornerstone Commercial 401 7th St Corning, Iowa 50841 façade rehablititation		NAME AND LOCATION: ARCHITECT:	CDBG various Maced The Fr 410 Fir	n Macedonia Façade 5 Pottawattamie County, Iowa Façade Re s locations donia, Iowa and Carson, Iowa ranks Design Group rst Street rood, Iowa 51534	APPLICATION PERIOD THRU PROJECT #s: DATE OF CON	I: ( Pott Cour	4 09/21/2021 nty Façade 03/10/2021	OWNER
Applicatio Continua	TRACTOR'S SUMM ion is made for payment as s ation Page is attached. TRACT AMOUNT		\$464,670		Contractor's signature below is his assur that: (1) the Work has been performed as paid to Contractor under the Contract ha and other obligations under the Contract entitled to this payment. CONTRACTOR: Cornerstone Commerce	s required in the ive been used to for Work previou	Contract Docur pay Contractor usly paid for, ar	ments, (2) a 's costs for	all sums previously labor, materials
2. SUM	OF ALL CHANGE ORDERS	3	\$0	0.00	By:		Date:		
4. TOTA (Colui 5. RETA a. (C b. (C	RENT CONTRACT AMOUN AL COMPLETED AND STOP Imn G on Continuation Page AINAGE: 5.00% of Completed Work Columns D + E on Continuati 5.00% of Material Stored Column F on Continuation Pa Retainage (Line 5a + 5b or	RED ) on Page)	\$464,670 \$246,695 11,852.51 \$482.25	5.11	Jason Kentner State of: Iowa County of: Adams Subscribed and sworn to before	eptember 2021	Jason	Digitally sign by Jason Kentner Date: 2021.09 15:42:28 -05'0	9.21
	olumn I on Continuation Pag		\$12,334		ARCHITECT'S CERTIFICA	TION			
(Line 7. LESS	AL COMPLETED AND STO 4 minus Line 5 Total) 5 PREVIOUS PAYMENT AP MENT DUE		\$234,360 \$156,757 <b>\$77,602</b>	7.84	Architect's signature below is his assurar that: (1) Architect has inspected the Wor completed to the extent indicated in this conforms with the Contract Documents, ( of Work completed and payment due the should not be made.	k represented by Application, and (3) this Applicatio	y this Applicatio the quality of w on for Payment	n, (2) such orkmanship accurately of no reason	Work has been o and materials states the amount
9. BALA	ANCE TO COMPLETION				CERTIFIED AMOUNT				'
(Line	3 minus Line 6)	\$230,309.	.65		(If the certified amount is different from the figures that are changed to match the			ach an expl	anation. Initial all
	RY OF CHANGE ORDERS	ADDITIONS	DEDUCTIONS	S	ARCHITECT: TMATPeter	G. Franks, AIA,	NCAPR		
11	changes approved in us months	\$0.00	\$C	0.00	By:	G. Franks, AIA,	INCARB	Date:	21/2021.
	approved this month	\$0.00		0.00	Neither this Application nor payment ap	onlied for herein i	is assignable o		Payment shall be
	TOTALS	\$0.00	\$0	0.00	made only to Contractor, and is without				
	NET CHANGES	\$0.00			Contract Documents or otherwise.				

PAYMENT APPLICATION

Quantum Software Solutions, Inc. Document

#### **CONTINUATION PAGE**

#### Page 2 of 5

PROJECT:

Carson Macedonia Façade CDBG Pottawattamie County, Iowa Façade Rehab Project-Macedonia and Carson, Iowa APPLICATION #: DATE OF APPLICATION: PERIOD THRU:

PROJECT #s:

4 09/21/2021 09/21/2021 Pott County Façade

Payment Application containing Contractor's signature is attached.

A	В	С	D	E	F	G		Н	I
			COMPLETED WORK		STORED	TOTAL %		BALANCE	
ITEM #	WORK DESCRIPTION	SCHEDULED AMOUNT	AMOUNT PREVIOUS PERIODS	AMOUNT THIS PERIOD	MATERIALS (NOT IN D OR E)	COMPLETED AND STORED (D + E + F)	COMP. (G / C)	TO COMPLETION (C-G)	RETAINAGE (If Variable)
- 1	The Painted Camel 320 Main St	\$0.00	\$0.00	\$0.00	\$0.00	\$0.00		\$0.00	
1a	Carpentry	\$4,500.00	\$0.00	\$3,600.00 •	\$0.00	\$3,600.00	80%	\$900.00	
1b	Aluminum storefront	\$8,952.00	\$0.00	\$3,133.20 -	\$0.00	\$3,133.20	35%	\$5,818.80	
1c	Paint	\$2,694.00	\$0.00	\$0.00	\$0.00	\$0.00	0%	\$2,694.00	
1d	Misc materials	\$1,000.00	\$0.00	\$500.00 -	\$0.00	\$500.00	50%	\$500.00	
1e	Performance bond	\$1,000.00	\$1,000.00	\$0.00	\$0.00	\$1,000.00	100%	\$0.00	
1f	General conditions, overhead and	\$4,161.00	\$124.83	\$2,122.11	\$0.00	\$2,246.94	54%	\$1,914.06	
1g	Allowance #1	\$8,000.00	\$0.00	\$8,000.00 -	\$0.00	\$8,000.00	100%	\$0.00	
- 2	Pioneer Trail Museum Annex 318	\$0.00	\$0.00	\$0.00	\$0.00	\$0.00		\$0.00	
2a	Masonry	\$5,882.00	\$5,293.80	\$588.20 •	\$0.00	\$5,882.00	100%	\$0.00	
2b	Carpentry	\$3,500.00	\$0.00	\$2,625.00 •	\$0.00	\$2,625.00	75%	\$875.00	
2c	Aluminum storefront	\$8,200.00	\$0.00	\$6,560.00 •	\$0.00	\$6,560.00	80%	\$1,640.00	
2d	Paint	\$2,679.00	\$0.00	\$803.70 -	\$0.00	\$803.70	30%	\$1,875.30	
2e	Misc materials	\$1,000.00	\$0.00	\$500.00 -	\$0.00	\$500.00	50%	\$500.00	
2f	Performance bond	\$1,000.00	\$1,000.00	\$0.00	\$0.00	\$1,000.00	100%	\$0.00	
2g	General condtions, overhead and	\$4,984.00	\$1,146.32	\$2,043.44 -	\$0.00	\$3,189.76	64%	\$1,794.24	
- 3	Pioneer Trail Museum Storage	\$0.00	\$0.00	\$0.00	\$0.00	\$0.00		\$0.00	
3a	Carpentry	\$2,000.00	\$0.00	\$2,000.00	\$0.00	\$2,000.00	100%	\$0.00	
3b	Paint	\$3,579.00	\$0.00	\$0.00	\$0.00	\$0.00	0%	\$3,579.00	
3c	Door Rehab	\$900.00	\$0.00	\$0.00	\$0.00	\$0.00	0%	\$900.00	
3d	Misc materials	\$1,000.00	\$0.00	\$750.00 -	\$0.00	\$750.00	75%	\$250.00	
3e	Performance bond	\$1,000.00	\$1,000.00	\$0.00	\$0.00	\$1,000.00	100%	\$0.00	
3f	General condtions, overhead and	\$2,227.00	\$66.81	\$712.64 •	\$0.00	\$779.45	35%	\$1,447.55	
- 4	314 Bulding 314 Main St	\$0.00	\$0.00	\$0.00	\$0.00	\$0.00		\$0.00	
4a	Masonry	\$8,640.00	\$6,480.00	\$2,160.00 -	\$0.00	\$8,640.00	100%	\$0.00	
4b	Carpentry	\$3,500.00	\$0.00	\$0.00	\$0.00	\$0.00	0%	\$3,500.00	
4c	Paint	\$4,739.00	\$0.00	\$0.00	\$0.00	\$0.00	0%	\$4,739.00	
4d	Storm windows	\$2,700.00	\$0.00	\$0.00	\$0.00	\$0.00	0%	\$2,700.00	
4e	Misc materials	\$1,000.00	\$0.00	\$0.00	\$0.00	\$0.00	0%	\$1,000.00	
	SUB-TOTALS	\$88,837.00	\$16,111.76	\$36,098.29	\$0.00	\$52,210.05	59%	\$36,626.95	

CONTINUATION PAGE

Quantum Software Solutions, Inc. Document

#### **CONTINUATION PAGE**

Page 3 of 5

PROJECT:

Carson Macedonia Façade CDBG Pottawattamie County, Iowa Façade Rehab Project-Macedonia and Carson, Iowa APPLICATION #: DATE OF APPLICATION: PERIOD THRU:

PROJECT #s:

4 09/21/2021 09/21/2021 Pott County Façade

Payment Application containing Contractor's signature is attached.

А	В	С	D	E	F	G		Н	1
			COMPLE	FED WORK	STORED	TOTAL	%	BALANCE	
ITEM #	WORK DESCRIPTION	SCHEDULED AMOUNT	AMOUNT PREVIOUS PERIODS	AMOUNT THIS PERIOD	MATERIALS (NOT IN D OR E)	COMPLETED AND STORED (D + E + F)	COMP. (G / C)	TO COMPLETION (C-G)	RETAINAGE (If Variable)
4f	Performance bond	\$1,000.00	\$1,000.00	\$0.00	\$0.00	\$1,000.00	100%	\$0.00	
4g	General condtions, overhead and	\$4,847.00	\$1,357.16	\$387.76 •	\$0.00	\$1,744.92	36%	\$3,102.08	
5	312 Building 312 Main St	\$0.00	\$0.00	\$0.00	\$0.00	\$0.00		\$0.00	
5a	Masonry	\$13,680.00	\$10,260.00	\$3,420.00 -	\$0.00	\$13,680.00	100%	\$0.00	
5b	Carpentry	\$3,500.00	\$0.00	\$0.00	\$0.00	\$0.00	0%	\$3,500.00	
5c	Paint	\$4,739.00	\$0.00	\$0.00	\$0.00	\$0.00	0%	\$4,739.00	
5d	Storm windows	\$2,700.00	\$0.00	\$0.00	\$0.00	\$0.00	0%	\$2,700.00	
5e	Glazing	\$400.00	\$0.00	\$0.00	\$0.00	\$0.00	0%	\$400.00	
5f	Misc materials	\$1,000.00	\$0.00	\$0.00	\$0.00	\$0.00	0%	\$1,000.00	
5g	Performance bond	\$1,000.00	\$1,000.00	\$0.00	\$0.00	\$1,000.00	100%	\$0.00	
5h	General condtions, overhead and	\$5,935.00	\$2,017.90	\$652.85	\$0.00	\$2,670.75	45%	\$3,264.25	
- 6	Treynor State Bank 310 Main St	\$0.00	\$0.00	\$0.00	\$0.00	\$0.00		\$0.00	
6a	Masonry	\$9,240.00	\$6,930.00	\$2,310.00	\$0.00	\$9,240.00	100%	\$0.00	
6b	Carpentry	\$500.00	\$0.00	\$0.00	\$0.00	\$0.00	0%	\$500.00	
6c	Paint	\$2,719.00	\$0.00	\$0.00	\$0.00	\$0.00	0%	\$2,719.00	
6d	Misc materials	\$1,000.00	\$0.00	\$0.00	\$0.00	\$0.00	0%	\$1,000.00	
6e	Performance bond	\$1,000.00	\$1,000.00	\$0.00	\$0.00	\$1,000.00	100%	\$0.00	
6f	General condtions, overhead and	\$3,423.00	\$1,540.35	\$410.76	\$0.00	\$1,951.11	57%	\$1,471.89	
7	Stempl Bird Museum 311 Main St	\$0.00	\$0.00	\$0.00	\$0.00	\$0.00		\$0.00	
7a	Masonry	\$6,800.00	\$6,800.00	\$0.00	\$0.00	\$6,800.00	100%	\$0.00	
7b	Window rehab	\$600.00	\$0.00	\$600.00	\$0.00	\$600.00	100%	\$0.00	
7c	Door rehab	\$900.00	\$0.00	\$900.00 •	\$0.00	\$900.00	100%	\$0.00	
7d	Paint	\$1,241.00	\$0.00	\$1,241.00 •	\$0.00	\$1,241.00	100%	\$0.00	
7e	Carpentry	\$500.00	\$0.00	\$500.00 •	\$0.00	\$500.00	100%	\$0.00	
7f	Misc materials	\$1,000.00	\$0.00	\$1,000.00.	\$0.00	\$1,000.00	100%	\$0.00	
7g	Performance bond	\$1,000.00	\$1,000.00	\$0.00	\$0.00	\$1,000.00	100%	\$0.00	
7h	General condtions, overhead and	\$2,940.00	\$1,528.80	\$1,411.20 <b>*</b>	\$0.00	\$2,940.00	100%	\$0.00	
- 8	The Barn 106-110 Broadway St	\$0.00	\$0.00	\$0.00	\$0.00	\$0.00		\$0.00	
8a	Masonry	\$20,934.00	\$19,887.30	\$0.00	\$0.00	\$19,887.30	95%	\$1,046.70	
	SUB-TOTALS	\$181,435.00	\$70,433.27	\$48,931.86	\$0.00	\$119,365.13	66%	\$62,069.87	

CONTINUATION PAGE

Quantum Software Solutions, Inc. Document

#### **CONTINUATION PAGE**

Page 4 of 5

PROJECT:

\$48,960.00

\$3,750.00

\$1,619.00

\$9,645.00

\$3,426.00

\$380.695.00

\$48,960.00

\$141,728.70

\$0.00

\$0.00

\$0.00

\$0.00

Carson Macedonia Façade CDBG Pottawattamie County, Iowa Façade Rehab Project-Macedonia and Carson, Iowa APPLICATION #: DATE OF APPLICATION: PERIOD THRU:

PROJECT #s:

4 09/21/2021 09/21/2021 Pott County Façade

Payment Application containing Contractor's signature is attached.

А	В	С	D	E	F	G		Н	1
		SCHEDULED	COMPLET	ED WORK	STORED	TOTAL	%	BALANCE	
ITEM #	WORK DESCRIPTION	AMOUNT	AMOUNT PREVIOUS PERIODS	AMOUNT THIS PERIOD	MATERIALS (NOT IN D OR E)	COMPLETED AND STORED (D + E + F) (G / C)		TO COMPLETION (C-G)	RETAINAGE (If Variable)
8b	Carpentry	\$7,500.00	\$0.00	\$6,000.00	\$0.00	\$6,000.00	80%	\$1,500.00	
8c	Aluminum storefront/door	\$12,000.00	\$0.00	\$4,800.00	\$0.00	\$4,800.00	40%	\$7,200.00	
8d	Paint	\$1,419.00	\$0.00	\$0.00	\$0.00	\$0.00	0%	\$1,419.00	
8e	Misc materials	\$1,000.00	\$0.00	\$500.00 •	\$0.00	\$500.00	50%	\$500.00	
8f	Performance bond	\$1,000.00	\$1,000.00	\$0.00	\$0.00	\$1,000.00	100%	\$0.00	
8g	General condtions, overhead and	\$9,302.00	\$3,720.80	\$2,418.52 •	\$0.00	\$6,139.32	66%	\$3,162.68	
8h	Alternate #1	\$2,804.00	\$0.00	\$0.00	\$0.00	\$0.00	0%	\$2,804.00	
9	124 Cenpro 124 Broadway St	\$0.00	\$0.00	\$0.00	\$0.00	\$0.00		\$0.00	
9a	Masonry	\$13,080.00	\$13,080.00	\$0.00	\$0.00	\$13,080.00	100%	\$0.00	
9b	Aluminum storefront	\$10,329.00	\$0.00	\$3,098.70 -	\$0.00	\$3,098.70	30%	\$7,230.30	
9c	Carpentry	\$4,500.00	\$0.00	\$3,600.00 -	\$0.00	\$3,600.00	80%	\$900.00	
9d	Paint	\$1,164.00	\$0.00	\$0.00	\$0.00	\$0.00	0%	\$1,164.00	
9e	Misc materials	\$1,000.00	\$0.00	\$0.00	\$0.00	\$0.00	0%	\$1,000.00	
9f	Performance bond	\$1,000.00	\$1,000.00	\$0.00	\$0.00	\$1,000.00	100%	\$0.00	
9g	General condtions, overhead and	\$6,746.00	\$2,496.02	\$1,214.28	\$0.00	\$3,710.30	55%	\$3,035.70	
10	The Lodge 126 Broadway St	\$0.00	\$0.00	\$0.00	\$0.00	\$0.00		\$0.00	
10a	Painting	\$1,779.00	\$0.00	\$0.00	\$0.00	\$0.00	0%	\$1,779.00	
10b	Misc materials	\$1,000.00	\$0.00	\$0.00	\$0.00	\$0.00	0%	\$1,000.00	
10c	Performance bond	\$1,000.00	\$1,000.00	\$0.00	\$0.00	\$1,000.00	100%	\$0.00	
10d	General condtions, overhead and	\$1,287.00	\$38.61	\$0.00	\$0.00	\$38.61	3%	\$1,248.39	
10e	Allowance #2	\$46,500.00	\$0.00	\$0.00	\$0.00	\$0.00	0%	\$46,500.00	
10f	Allowance #3	\$3,650.00	\$0.00	\$0.00	\$0.00	\$0.00	0%	\$3,650.00	
10g	Alternate #2	\$3,800.00	\$0.00	\$0.00	\$0.00	\$0.00	0%	\$3,800.00	
• 11	126 Building East 126 Broadway	\$0.00	\$0.00	\$0.00	\$0.00	\$0.00		\$0.00	

\$0.00

\$0.00

\$0.00

\$0.00

\$0.00

\$70,563.36

\$0.00

\$0.00

\$0.00

\$0.00

\$9,645.00

\$9,645.00

\$48,960.00

\$9,645.00

\$221,937.06

\$0.00

\$0.00

\$0.00

100%

0%

0%

0%

58%

100%

CONTINUATION PAGE

SUB-TOTALS

Wood windows

Wood door

Masonry

Paint

Carpentry

11a

11b

11c

11d

11e

Quantum Software Solutions, Inc. Document

\$0.00

\$0.00

\$3,750.00

\$1,619.00

\$3,426.00

\$158,757.94

#### **CONTINUATION PAGE**

Page 5 of 5

PROJECT: Car

Carson Macedonia Façade CDBG Pottawattamie County, Iowa Façade Rehab Project-Macedonia and Carson, Iowa APPLICATION #: DATE OF APPLICATION: PERIOD THRU:

PROJECT #s:

4 09/21/2021 09/21/2021 Pott County Façade

Payment Application containing Contractor's signature is attached.

A	В	С	D	E	F	G		Н	1
			COMPLE	TED WORK	STORED	TOTAL	%	BALANCE	
ITEM #	WORK DESCRIPTION	SCHEDULED AMOUNT	AMOUNT PREVIOUS PERIODS	AMOUNT THIS PERIOD	MATERIALS (NOT IN D OR E)	COMPLETED AND STORED (D + E + F)	COMP. (G / C)	TO COMPLETION (C-G)	RETAINAGE (If Variable)
11f	Door rehab	\$900.00	\$0.00	\$0.00	\$0.00	\$0.00	0%	\$900.00	
11g	Misc materials	\$1,000.00	\$0.00	\$0.00	\$0.00	\$0.00	0%	\$1,000.00	
11h	Performance Bond	\$1,000.00	\$1,000.00	\$0.00	\$0.00	\$1,000.00	100%	\$0.00	
11i	General condtions, overhead and	\$14,785.00	\$8,723.15	\$1,478.50 -	\$0.00	\$10,201.65	69%	\$4,583.35	
12	US Bank 113 Broadway St	\$0.00	\$0.00	\$0.00	\$0.00	\$0.00	1	\$0.00	
12a	Masonry	\$9,840.00	\$9,840.00	\$0.00	\$0.00	\$9,840.00	100%	\$0.00	
12b	Glass	\$1,000.00	\$0.00	\$0.00	\$0.00	\$0.00	0%	\$1,000.00	
12c	Misc materials	\$1,000.00	\$0.00	\$0.00	\$0.00	\$0.00	0%	\$1,000.00	
12d	Performance bond	\$1,000.00	\$1,000.00	\$0.00	\$0.00	\$1,000.00	100%	\$0.00	
12e	General condtions, overhead and	\$2,452.00	\$1,716.40	\$0.00	\$0.00	\$1,716.40	70%	\$735.60	
13	119 Building 119 Broadway St	\$0.00	\$0.00	\$0.00	\$0.00	\$0.00		\$0.00	
13a	Masonry	\$16,200.00	\$0.00	\$0.00	\$0.00	\$0.00	0%	\$16,200.00	
13b	Aluminum storefront/door	\$12,400.00	\$0.00	\$0.00	\$0.00	\$0.00	0%	\$12,400.00	
13c	Carpentry	\$8,500.00	\$0.00	\$0.00	\$0.00	\$0.00	0%	\$8,500.00	
13d	Paint	\$3,199.00	\$0.00	\$0.00	\$0.00	\$0.00	0%	\$3,199.00	
13e	Misc materials	\$1,000.00	\$0.00	\$0.00	\$0.00	\$0.00	0%	\$1,000.00	
13f	Performance bond	\$1,000.00	\$1,000.00	\$0.00	\$0.00	\$1,000.00	100%	\$0.00	
13g	General condtions, overhead and	\$8,699.00	\$0.00	\$0.00	\$0.00	\$0.00	0%	\$8,699.00	
							$\mathcal{O}$		
	TOTALS	\$464,670.00	\$165,008.25	\$72,041.86	\$9,645.00	\$246,695.11	53%	\$217,974.89	

CONTINUATION PAGE

Quantum Software Solutions, Inc. Document

## STATE OF IOWA

	BUD	GET F	Y		G	iene	ral A		:0	un	ting E	-		ure	9	[	000	UMENT I	NUM	BER
						ate 2021						G PERIOD (1 10/2021								
			VENDOR CO	DDE	10/0	/2021						10/2021	AGENC	y nan	1E					
		VENDO	R NAME ANI	D ADDRES	SS			BII	L TO	ADDR	ESS (ORDERI	NG AGENCY	<b>`</b> )			SI	HIP TO	ADDRESS		
	wattami									nt of	Economic	: Develop	oment							
	South 6t cil Bluff						1963 E Des M			wa 51	0315									
Cour		5, IA J	1001				Des IVI	Unica	, io	wa J	0010									
		TERMS	6		F	ОВ					ORDER AF	PROVED BY	Y				GOO	DS RECEIVED	SERVI	JES
																		PERFORM		
											VENDOR'S IN	VOICE NUM	BER				ATE	INITIT	ALS	
	QU.	ANTITY								Rep	oort Nu	mber:	6							
ORE	ERED	REC	EIVED		IT OF SURE											UNIT PRICE		ΤΟΤΑ	L PRICI	E
						Requ	est fo	r CI	DB	GΡ	ayment	No. 6								
						Contr	act N	umb	ber	: 18	-DTR-0	04								
								MAP	A #4	- Invo	oice No	18-D <sup>-</sup>	TR-004-	181						
							Corners	stone	Con	nm. C	Contractors	#4 - 18-D <sup>-</sup>	TR-004-	116					46,04	44.00
													[		UN		AL		46.04	44.00
						RTIFIC										CY CERTIF		TION		
			IS FOR WHI									CORRECT	AND SHO	UD BE	PAI	XPENSE WERE I D FROM THE FU				ITS ARE
PROP		ORRECT,	AND NO PA	RT OF TH	IS CLAIM F	IAS BEEN F	PAID.					CODE O	R CHAI	PTER	SE	ECTION(S)				
	ANT'S SIG	NATURE			IIILE							AUTHORIZ	ED SIGNA	TURE						
	_	_	_	_	_	TUE					R STATE ACC									_
	TYPE		DOC NU	JMBER			C DATE			G PRD	BUDGET	ACTIO	N PO	SHIP	GA		1	NT SELLER		ELLER
	AX) AX										FY	NEVV/MC		STR	TYF	PE IND		FUND	A	GCY
	VEND	OR CODE		ADDR C	VERRIDE	F/A IND	ICATOR	EFTIN	ND -	TEXT -	po's only (Y/N)					TEXT (po's or	ıly)			
		-	DEE 0/			055.0	00105	Y		1		(0105 #							. OT	
KEI	DOC TYP	'E	REF DU	DC NUMBE	Ξĸ	REF D	OC LINE	CO	MLN		VEND IN\	/UICE #		COMIN	IODI	TY CODE		GS CONTR/	ACT	
LINE	FUND	AGCY	ORG	SUB ORG	ACTV	FUNC	OBJT	SUB OBJ		JOB	NUMBER	REP CAT	QUANT		I/D	DESCRIPTIC	ON	AMOUN	т	I/D P/F
01	0340	269	4710	OKG			4125	UBJ	Т					3						
02																				
03									+					-+					-+	_
04 05									+					-+	_				-+	
05									+						_					
07									+				<u> </u>	-+					-+	+
												DOCI		IL T	ТО	TAL				
	GA	V		WARR	ANT #					AUDI	ITED BY			-			DATE			

i i								
		Beginning			l	Beginning	E	Beginning
	G	rant Budget	Beg	inning Local		CDBG		CITIES
Carson	\$	614,494.80	\$	30,169.80	\$	310,200.00	\$	274,125.00
Macedonia	\$	385,014.84	\$	19,014.84	\$	159,800.00	\$	206,200.00
MAPA	\$	30,000.00	\$	-	\$	30,000.00	\$	-
TOTAL	\$	1,029,509.64	\$	49,184.64	\$	500,000.00	\$	480,325.00
		Current						
	E	kpenditures	Cu	irrent Local	Cι	irrent CDBG	Cu	rrent CITIES
Carson	\$	184,205.40	\$	5,564.28	\$	104,289.99	\$	74,351.13
Macedonia	\$	145,601.01	\$	3,576.38	\$	88,256.37	\$	53,768.26
MAPA	\$	27,000.00	\$	-	\$	27,000.00	\$	-
TOTAL	\$	356,806.41	\$	9,140.66	\$	219,546.36	\$	128,119.39
		Remaining	R	Remaining	l	Remaning	F	Remaining
		Balance		Local		CDBG		CITIES
Carson	\$	430,289.40	\$	24,605.52	\$	205,910.01	\$	199,773.87
Macedonia	\$	239,413.83	\$	15,438.46	\$	71,543.63	\$	152,431.74
MAPA	\$	3,000.00	\$	-	\$	3,000.00	\$	-
TOTAL	\$	672,703.23	\$	40,043.98	\$	280,453.64	\$	352,205.61

								CDBG -	CITIES -		CITIES -	Property ner Match -		Property mer Match -	CDB	G - General
Claim #	Vendor	Invoice Date	Tot	tal Claim	CD	BG - Carson	N	lacedonia	Carson	N	/lacedonia	Carson	N	lacedonia		Admin
1	Franks Design #1	8/15/2019	\$	46,221.42	\$	23,110.71	\$	23,110.71	\$ -	\$	-	\$ -	\$	-	\$	-
2	Franks Design #2	10/31/2019	\$	26,585.64	\$	-	\$	-	\$ 13,292.82	\$	13,292.82	\$ -	\$	-	\$	-
	Franks Design #3	7/24/2020	\$	20,289.00	\$	10,144.50	\$	10,144.50	\$ -	\$	-	\$ -	\$	-	\$	-
3	MAPA #1	11/12/2019	\$	15,684.52	\$	-	\$	-	\$ -	\$	-	\$ -	\$	-	\$	15,684.52
	MAPA #2	3/18/2020	\$	8,648.68	\$	-	\$	-	\$ -	\$	-	\$ -	\$	-	\$	8,648.68
4	Terracon	2/28/2020	\$	2,350.00	\$	-	\$	-	\$ 2,350.00	\$	-	\$ -	\$	-	\$	-
5	Cornerstone #1	5/28/2021	\$	53,092.25	\$	25,608.22	\$	4,168.78	\$ 20,173.05	\$	3,142.20	\$ -	\$	-	\$	-
5	MAPA #3	8/5/2020	\$	2,666.80	\$	-	\$	-	\$ -	\$	-	\$ -	\$	-	\$	2,666.80
6	Cornerstone #2	7/7/2021	\$	70,644.47	\$	24,586.43	\$	8,989.56	\$ 23,105.40	\$	7,778.90	\$ 4,585.08	\$	1,599.10	\$	-
7	Cornerstone #3	7/30/2021	\$	33,021.12	\$	5,823.74	\$	10,815.51	\$ 4,555.92	\$	8,869.47	\$ 979.20	\$	1,977.28	\$	-
8	Cornerstone #4	9/21/2021	\$	77,602.51	\$	15,016.39	\$	31,027.31	\$ 10,873.94	\$	20,684.87					
		Totals	\$3	356,806.41	\$	104,289.99	\$	88,256.37	\$ 74,351.13	\$	53,768.26	\$ 5,564.28	\$	3,576.38	\$	27,000.00

# John Rasmussen/County Engineer – Discussion and/or decision to:

Accept or reject the petition to establish a Secondary Road Assessment District on Leisure Avenue, from Old Lincoln Highway to Lookout Lane, and set a Public Hearing date for October 26, 2021 at 10 A.M. if the petition is accepted.



SEP 1 5 2021

#### PETITION FOR SECONDARY ROAD ASSESSMENT

#### LEISURE AVENUE

We the undersigned, being more than 50% of the owners of the land within the proposed district, the description of which follows, petition the Pottawattamie County Board of Supervisors as follows:

- 1. That the Board accept this petition for formation of a Secondary Road Assessment District under the provisions of Chapter 311.6 of the Code of Iowa.
- II. That said Road included in this district is as follows:
  - 1. A County Road commonly referred to as "Leisure Avenue" located in Section 13 of Crescent Township, starting at Old Lincoln Highway and continuing southeasterly approximately 2,760 feet (0.52 miles) to Lookout Lane in Section 18 of Hazel Dell Township.
- III. That said road be improved by asphalt stabilization of a compacted base, tack coat and seal coat surfacing, as well as, Intersection widening at Lookout Lane.
- IV. That there be a 80% assessment to the property owners for the estimated cost of this work above and beyond that of maintaining the existing granular surfaced road. Said costs are outlined in the Engineer's report dated August 20, 2021.
- V. That the lands included in the district are all residents either adjacent to Leisure Avenue or which have access to Leisure Avenue by means of a private road.
- VI. That costs are to be divided equally between the Seventeen (18) Petitioner property parcels.
- VII. Petitioners recognize that delays may occur because of weather, equipment availability, contractor availability, material availability, etc. Petitions must be approved the October 1<sup>st</sup> prior to the year of construction; construction before that may occur if possible.
- VIII. Petitioners also recognize that their cost is estimated to be a declining payment of \$731 the first year down to \$534 in the tenth year.
- IX. The method of apportionment to property owners is described as follows: Each resident is assessed 5,112. Annual payments will be \$511 plus interest.

WHEREFORE, we the undersigned residents along Leisure Avenue in Pottawattamie County, Iowa, petition the Board for establishment at the earliest possible date as authorized by Iaw a Secondary Road Assessment district as described.

#### LEISURE AVENUE ASPHALT TREATED BASE WITH DOUBLE SEAL COAT Engineer's Estimated Improvement Cost

Improved Length	2,760	Feet
Improved Width	24	Feet
Improved Area	7,360	Square Yards
Base Stabilization Unit Cost	\$12.01	Square Yard
Double Seal Coat Cost	\$4.40	Square Yard
Lookout Lane Intersection Improvements	\$6,011.00	Lump Sum
Total Improvement Cost	\$126,789	
County Participation (20%)	\$25,358	
Gravel Maintenance Cost Savings (10 Year)	\$9,409	
Petitioner's Cost (80%)	\$92,022	
Total Cost per Parcel (18)	\$5,112	
Interest	4.50%	

Special Assessment Tax Schedule:


Year	Principle	Interest	Balance	Annual Payment
0			\$5,112	
1	\$511	\$230	\$4,601	\$741
2	\$511	\$207	\$4,090	\$718
3	\$511	\$184	\$3,579	\$695
4	\$511	\$161	\$3,067	\$672
5	\$511	\$138	\$2,556	\$649
6	\$511	\$115	\$2,045	\$626
7	\$511	\$92	\$1,534	\$603
8	\$511	\$69	\$1,022	\$580
9	\$511	\$46	\$511	\$557
10	\$511	\$23	\$0	\$534

#### Assumptions and reference:

2019 Iowa Code 311, Special Assessment DistrictsFuture cost of 10 years of gravel maintenance credited to base stabilization.Interest Rate:www.iowatreasurer.gov/for-businesses/public-funds-ratesTraffic count of 200 VPD as provided by 2016 Iowa DOT Traffic Count.No zoned businesses on Leisure Avenue

John A. Rasmussen, Pottawattamie County Engineer 20-Aug-21

# Leisure Lane Special Assessment District



#### Leisure Lane Secondary Road Assessment Petition

TIONER	OWNER	SIGNATURE	DATE	TAX PIN	TAX ADDRESS	TAX DESCRIPTION	
1	AHRENHOLTZ, EUGENE L- SANDRA K	Eugene L Ahrenholtz	9-11-21	764318300001	25250 LOOKOUT LN, HONEY CREEK, IA 51542	HAZEL DELL TWP 18-76-43 PT NW SW COMM NW COR NW SW TH S800' E400' N600' NWLY275' W217' TO POB	
		Sanger K Ahrenholtz Bardron K Ahrenholtz	9-11-21				
	AHRENHOLTZ, EUGENE L- SANDRA K	Eugene L Ahrenholtz	9-11-21	764318300012	25250 LOOKOUT LN, HONEY CREEK, IA 51542	HAZEL DELL TWP 18-76-43 PT NW SW COMM 799.87'S OF NW COR NW SW TH E400' SW113.12' SE87.09' W375.12' N167.05' TO PO	
		Sandre KAhrenhold	9-11-21			(PARCEL B)	
2	ALBRIGHT, STEPHANIE S	Stephanne allright	9/12/21	764318300009	18005 LEISURE AVE, HONEY CREEK, IA 51542	HAZEL DELL TWP 18-76-43 SW SW SWLY OF RE EXC E360' S605'	
3	BREWER, O WARREN JR			764413400017	PO BOX 38, CRESCENT, IA 51526	CRESCENT TWP 13-76-44 PT N1/2 SE LYING SE OF OLD LINCOLN HWY SW OF RIDGE & NE OF LEISURE AVE EXCELY636.6'	
4	BRISBOIS, KATHERINE	Katherine Brisboo	9/14/21	764318300005	25242 LOOKOUT LN, HONEY CREEK, IA 51542	HAZEL DELL TWP 18-76-43 E187' W375' S348' NW SW	
5	CLIFTON, RONALD D-RAE JEAN	Ronald D Clifton Rae Jean Clifton		764413400016	17987 LEISURE AVE, HONEY CREEK, IA 51542-4283	CRESCENT TWP 13-76-44 SE SE E OF DRIVE EXC COMM 259.69' W OF NE COR TH S608.86' W194.45' TO E LINE OFDRIVE N608.86'E194.45	
						TO POB & EXCS208' N241' E120'	
	CLIFTON, RONALD D-RAE JEAN	Ronald D Clifton		764413400015	17987 LEISURE AVE, HONEY CREEK, IA 51542	CRESCENT TWP 13-76-44 120' X 208' NE COR S SE	
		Rae Jean Clifton			51576		
6	CONN, CHRISTOPHER ALLEN-CORINNE ADELE	Christopher Allen Conn	9-11-21	764318300018	25246 LOOKOUT LN, HONEY CREEK, IA 51542	HAZEL DELL TWP 18-76-43 PT NW SW COMM 375.11'E & 23'N OF SW COR NW SW TH NE325.32' NW87.09' NE113.12' N485.05'	
		Corenne 9 Com	9-11-21			NE325.32' NW87.09' NE113.12' N485.05' SE170.04' SE203.83' SW524.13' SW280.06 POB (PARCEL E)	

Leisure Lane Secondary Road Assessment Petition

TIONER	OWNER	SIGNATURE	DATE	TAX PIN	TAX ADDRESS	TAX DESCRIPTION
7	DAVIS, MELVIN RANDALL	Melin ROais	9-11-21	764318300008	25241 LOOKOUT LN, HONEY CREEK, IA 51542	HAZEL DELL TWP 18-76-43 PT SW SW COMM NW COR TH E962.8 S769.01' NW ALONG C/L RE TO W LINEN16.08' TO POB
8	HOOD, DAVID A-PEGGY L	David A Hood Paral Aufford Peggy L Hood	9-11-21	764413400012	17873 LEISURE AVE, HONEY CREEK, IA 51542	CRESCENT TWP 13-76-44 COMM 627.23'W SE COR SE SE W140' N1131' ELY253' N225' E20' SLY ALONG W LINE OFPRIVATE RD TO POB
		Seggy XHOOS	9-11-21			
	KADING, DARRELL W- SHIRLEY A TRUST	Harrell le Kaling	9-11-21	764413400011	17859 LEISURE AVE, HONEY CREEK, IA 51542	CRESCENT TWP 13-76-44 N225.46' WLY253.7' E767.33' SE SE
		Shirley A Kading	9-11-21			
10	KLABUNDE, KENT-MARTI	Kent Klabunde	9-15-21	764413400018	3 17621 LEISURE AVE, HONEY CREEK, IA 51542	CRESCENT TWP 13-76-44 PT N1/2 SE COMM SE COR NW SE TH NW567.6' NE183.9' TO C/L LEISURE AVESELY853.65' W291.71'TO POB
		Marti Klabunde	9-15-21			(PARCEL B)
	KLABUNDE, KENT-MARTI	Kent Rablinde	9-15-21 9-15-21	764413400004	17621 LEISURE AVE, HONEY CREEK, IA 51542	CRESCENT TWP 13-76-44 PT NW SE COMM SE COR TH W732.92' NW227.02' W512.79' N21.44 NELY ALONG ELY HWYROW 895.14' SE491.77' SWLY204.6'SELY567.6' TO POB (PARCELS A, E, G & I)
11	KOENIG, CODY J			764424200004	24788 RAINBOW LN, HONEY CREEK, IA 51542	CRESCENT TWP 24-76-44 S1/2 NE NE
12	MALNACK, MATT-MANDI	Matt Malnack Mandi Malnack	9/12/21	764413400010	17795 LEISURE AVE, HONEY CREEK, IA 51542	CRESCENT TWP 13-76-44 W555.54' SE SE
13	MCKERN, TERESA J			764424200003	24939 RAINBOW LN, HONEY CREEK, IA 51542	CRESCENT TWP 24-76-44 N1/2 NE NE

#### Leisure Lane Secondary Road Assessment Petition

TIONER	OWNER	SIGNATURE	DATE	TAX PIN	TAX ADDRESS	TAX DESCRIPTION
14	PORTER, DAVID G-TRACY A	David G Porter Tracy A Porter		764318300019	25245 LOOKOUT LN, HONEY CREEK, IA 51542	HAZEL DELL TWP 18-76-43 PT NW SW COMM 375.11'E SW COR NW SW NE587.54' N485.43' NW275.49' NW103.81' SW524.13' SW280.06' S23' TO POB (PARCEL F)
<u> </u>	PREUCIL, MARK	Mah ha	9/1/21	764413400008	17902 LEISURE AVE, HONEY CREEK, IA 51542	CRESCENT TWP 13-76-44 PT NE SE COMM 936'S NE COR TH NW178.85' SW227.9' NWLY484.86' SLY TO S LINE E636.6'TO SE COR N TO POB
16	RIEF, DUANE E-KATHERINE S	Duane Erief Katherine SRief Katherine S. Rief	9-11-21 9-11-21	764318300004	18022 LEISURE AVE, HONEY CREEK, IA 51542	HAZEL DELL TWP 18-76-43 W188' S348' NW SW
17	VANSANT, EDWARD D- NICOLE	Edward D Vansant		764424200005	24735 RAINBOW LN, HONEY CREEK, IA 51542	CRESCENT TWP 24-76-44 SE NE
- 18	WINTHER, GEORGE J- ALLISON L	George J Winther Jany Wormfon Allison L Winther deceased	9-13-21	764413400014		CRESCENT TWP 13-76-44 PT SE SE E OF DRIVE COMM 259.69'W NE COR TH S608.86' W194.45' TO E LINE OF DRIVE N608.86' E194.45' TO POB

# John Rasmussen/County Engineer – Discussion and/or decision to:

Accept or reject the petition to establish a Secondary Road Assessment District on Leisure Avenue, from Lookout Lane to Chalet Lane, and set a Public Hearing date for October 26, 2021 at 10 A.M. if the petition is accepted.

#### SEP 1 5 2021 PETITION FOR SECONDARY ROAD ASSESSMENT

#### **LEISURE AVENUE**

We the undersigned, being more than 50% of the owners of the land within the proposed district, the description of which follows, petition the Pottawattamie County Board of Supervisors as follows:

- I. That the Board accept this petition for formation of a Secondary Road Assessment District under the provisions of Chapter 311.6 of the Code of Iowa.
- II. That said Road included in this district is as follows:
  - A County Road commonly referred to as "Leisure Avenue" located in Section 18 of Crescent Township, starting at Lookout Lane and continuing southeasterly approximately 1546 feet (0.29 miles) to Chalet Lane in Section 18 of Hazel Dell Township.
- III. That said road be improved by asphalt stabilization of a compacted base, tack coat and seal coat surfacing, as well as, Intersection widening at Lookout Lane.
- IV. That there be a 80% assessment to the property owners for the estimated cost of this work above and beyond that of maintaining the existing granular surfaced road. Said costs are outlined in the Engineer's report dated August 30, 2021.
- V. That the lands included in the district are all residents either adjacent to Leisure Avenue or which have access to Leisure Avenue by means of a private road.
- VI. That costs are to be divided equally between the Seven (7) Petitioner property parcels.
- VII. Petitioners recognize that delays may occur because of weather, equipment availability, contractor availability, material availability, etc. Petitions must be approved the October 1<sup>st</sup> prior to the year of construction; construction before that may occur if possible.
- VIII. Petitioners also recognize that their cost is estimated to be a declining payment of \$1031 the first year down to \$729 in the tenth year.
- IX. The method of apportionment to property owners is described as follows: Each resident is assessed
   \$6,979. Annual payments will be \$698 plus interest.

WHEREFORE, we the undersigned residents along Leisure Avenue in Pottawattamie County, Iowa, petition the Board for establishment at the earliest possible date as authorized by law a Secondary Road Assessment district as described.

#### Leisure Lane Secondary Road Assessment Petition

Lookout Lane to Chalet Lane

PETITIONER	OWNER	SIGNATURE	DATE	TAX PIN	TAX ADDRESS	TAX DESCRIPTION
1	BAUER, JOEY D A			764318300010	18364 LEISURE AVE, HONEY CREEK, IA 51542	HAZEL DELL TWP 18-76-43 SLY605' E360' SW SW
2	CATE, JOHN M-DAWN ELIZABETH	Jan Cat David Late Cato		764319100005	24800 CHALET LN, HONEY CREEK, IA 51542	HAZEL DELL TWP 19-76-43 AUD SUB W1/2 & W60' NW LT 5 EXC SLY15 AC
	CATE, JOHN M-DAWN ELIZABETH 402 943 7485	John M Cate		764319100009	24800 CHALET LN, HONEY CREEK, IA 51542	HAZEL DELL TWP 19-76-43 AUD SUB W1/2 & W60' E1/2 NW SLY 15 AC LT 5
- 3	LAKE, DONNA D Wilson, Dave 402981 0805	Sonna Eke David Arl		764319100001	24992 CHALET LN, HONEY CREEK, IA 51542	HAZEL DELL TWP 19-76-43 AUD SUB W1/2 & W60' E1/2 NW LT 1
4	MILLER, JASON M S(1) (10) (10) 702-371 0567	Jam his		764319100004	24876 CHALET LN, HONEY CREEK, IA 51542	HAZEL DELL TWP 19-76-43 AUD SUB W1/2 & W60' NW LT 4
- 5	MORAN BEEF INC	Franke Moran		764318300011	25843 OLD LINCOLN HWY, HONEY CREEK, IA 51542	HAZEL DELL TWP 18-76-43 E1/2 SW
<b>-</b> 6	RICHARDSON, KENNY W- CONNIE D 712 545 <b>3204</b>	King Ling & Am Jonny Frechadon Connie Richardson	,	764319100003	24902 CHALET LN, HONEY CREEK, IA 51542-4164	HAZEL DELL TWP 19-76-43 AUD SUB W1/2 & W60' E1/2 NW LT 3
- 7 Jense	SMITH, MATTHEWRH SMITH, Heathy NSMIH YOZ-9902235	Headly Jenson Smith		764319100002	24948 CHALET LN, HONEY CREEK, IA 51542	HAZEL DELL TWP 19-76-43 AUD SUB W1/2 & W60' E1/2 NW LT 2

5



#### LEISURE AVENUE ASPHALT TREATED BASE WITH DOUBLE SEAL COAT

Engineer's Estimated Improvement Cost

Lookout Lane to Chalet Lane

Improved Length	1,546	Feet
Improved Width	24	Feet
Improved Area	4,123	Square Yards
Base Stabilization Unit Cost	\$12.01	Square Yard
Double Seal Coat Cost	\$4.40	Square Yard
Total Improvement Cost	\$67,653	
County Participation (20%)	\$13,531	
Gravel Maintenance Cost Savings (10 Year)	\$5,270	
Petitioner's Cost (80%)	\$48,852	
Total Cost per Parcel (7)	\$6,979	
Interest	4.50%	

Special Assessment Tax Schedule:

Year	Principle	Interest	Balance	Annual Payment
0			\$6,979	
1	\$698	\$314	\$6,281	\$1,012
2	\$698	\$283	\$5 <i>,</i> 583	\$981
3	\$698	\$251	\$4 <i>,</i> 885	\$949
4	\$698	\$220	\$4,187	\$918
5	\$698	\$188	\$3,489	\$886
6	\$698	\$157	\$2,792	\$855
7	\$698	\$126	\$2,094	\$824
8	\$698	\$94	\$1,396	\$792
9	\$698	\$63	\$698	\$761
10	\$698	\$31	\$0	\$729

#### Assumptions and reference:

2019 Iowa Code 311, Special Assessment Districts

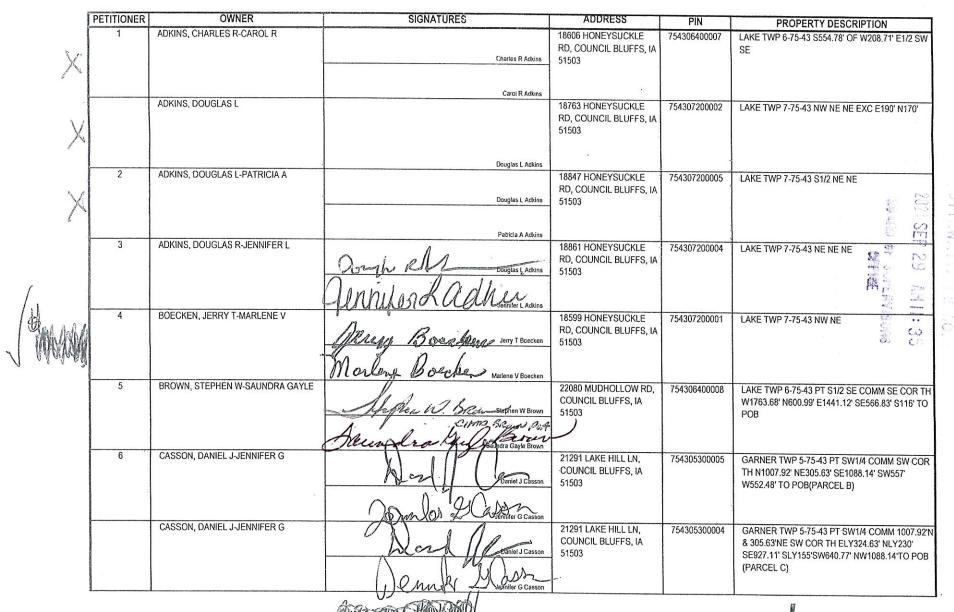
Future cost of 10 years of gravel maintenance credited to base stabilization.Interest Rate:www.iowatreasurer.gov/for-businesses/public-funds-ratesTraffic count of 200 VPD as provided by 2016 Iowa DOT Traffic Count.

No zoned businesses on Leisure Avenue

John A. Rasmussen, Pottawattamie County Engineer 30-Aug-21

**Deb Petersen/ Petersen Law** 

Discussion and/or decision to accept or reject the petition to establish a Secondary Road Assessment District on Honeysuckle Road, from 185<sup>th</sup> Street to the Dead End, and set a Public Hearing date for November 2, 2021 at 10 A.M. if the petition is accepted.



ĺ	PETITIONER	OWNER	SIGNATURES	ADDRESS	PIN	PROPERTY DESCRIPTION
	7	DECKER, DUANE C-SHERRY L	Juine C Decker	18860 HONEYSUCKLE RD, COUNCIL BLUFFS, IA 51503	754306400006	LAKE TWP 6-75-43 PT SE1/4 COMM 1149.3W & 238.77'S OF E1/4 COR TH SLY833.29 SE278.18' E45.22'SE853.23' W1441.12'S71.21' W208.71'N793.16' E821.2' N1075.77' TO POB
	8	FERREL, WARREN J-CELIA C TRUST	Warren J Ferrel Celia C Farrel	000 LAFAYETTE AVE.	754306400005	LAKE TWP 6-75-43 W1/2 SW SE
O BOWEFST	9	GILLETT, RONALD C SR		18108 HONEYSUCKLE RD, COUNCIL BLUFFS, IA- 51503	754306300004	LAKE TWP 6-75-43 SW SW
Went	10	HANSEN TRUST	Mullt	16117 CAPITAL AVE, OMAHA, NE 68118	754305300001	GARNER TWP 5-75-43 PT SW1/4 COMM 329.97'E NW COR TH E1270.02' S487.03' W896.88' NW674.38' TO POB(PARCEL F)
	11	JAGER, AUSTIN L-JAMIE J	Austin L. Jager	18394 HONEYSUCKLE RD, COUNCIL BLUFFS, IA 51503	754306300009	LAKE TWP 6-75-43 PT SE SW COMM 737.50'N OF SE COR TH W330' S737.50' W326.78' N1300.03' E655.62' S562.67' OT POB (PARCEL B)
	12	JOHNSON, ETTA M LIFE ESTATE		5703 MERLIN LN, COUNCIL BLUFFS, IA 51501	754306300006	LAKE TWP 6-75-43 SW SE SW
UKENERU	13	KAIN, LYNN E-PHYLLIS L TRUST	Lyno E Kain Phyllis L Kaln	20536 185TH ST, COUNCIL BLUFFS, IA 51503	754307100005	LAKE TWP-NORTHSIDE ESTATES LT 6 EXC HWY
Will	- -	KEALY, TIMOTHY E		18489 HONEYSUCKLE RD, COUNCIL BLUFFS, IA 51503	754307200006	LAKE TWP 7-75-43 SW NE

14         KEALY, TIMOTHY E-NANCY J         18489 HONEYSUCKLE Timony E Keily         754307100009         LAKE TWP 7-75-43 PT NE NW COMM N1/4 COR S895.05' W203.32' N348.68' NELY305.70' N282.41' E60' TO POB           15         NEWMAN, TAMI D TRUST         18853 HONEYSUCKLE RD, COUNCIL BLUFFS, IA 51503         754307200003         LAKE TWP 7-75-43 E150' N170' NW NE NE           16         REID, RONALD E-JAMIE S         1217 JENNINGS AVE, COUNCIL BLUFFS, IA 51503         754306400004         LAKE TWP 6-75-43 PT NE SE COMM NE COR TH S325' SW1349.5' W45.22' NW278.18' NLY1072.06' E1149.31' O POB           17         RYAN, TIMOTHY M         James 8 Red Figure R view region         19253 HONEYSUCKLE rD, COUNCIL BLUFFS, IA 51503         754308100015         GARNER TWP 8-75-43 PT NE SE COMM NE COR TH S325' SW1349.5' W45.22' NW278.18' NLY1072.06' E1149.31' O POB           18         RYBIN, JOSHUA         225' S 35' FH ST, COUNCIL         754308400009         LAKE TWP 6-75-43 PT E1/2 SE COMM 118'N SE	PETITIONER	OWNER	SIGNATURES	ADDRESS	PIN	PROPERTY DESCRIPTION
NEWMAN, TAMI D TRUST         New Processor         Seed of W03 32* N348 BM NELY305 //0 N322 41           15         NEWMAN, TAMI D TRUST         18853 HONEYSUCKLE R0, COUNCIL BLUFFS, IA 51503         754307200003         LAKE TWP 7-75-43 E190*N170*NW NE NE           16         REID, ROMALD E-JAMIE S         1217 JENNINGS AVE, COUNCIL BLUFFS, IA 51503         75430800006         LAKE TWP 7-75-43 E190*N170*NW NE NE           17         RYAN, TIMOTHY M         19233 HONEYSUCKLE R0, COUNCIL BLUFFS, IA 51503         754308000015         GARNER TWP 8-75-43 PT NE SE COMM INE COR TH 5323'S SW1346.5* W45.22* NW278.18*NL*1/072 OF E1149.3*TO POB           18         RYBIN, JOSHUA         19233 HONEYSUCKLE R0, COUNCIL BLUFFS, IA 5*503         754308000015         GARNER TWP 8-75-43 PT NE SE COMM INE COR TH 5323'S SW1346.5* W45.22* NW278.18*NL*1/072 OF E1149.3*TO POB           18         RYBIN, JOSHUA         19253 HONEYSUCKLE R0, COUNCIL BLUFFS, IA 5*503         754308100015         GARNER TWP 8-75-43 PT EV2 SE COMM 116*N SE COR TH NW14200' W45.22* NW278.18*NL*1/12*N MS50'           19         SCHUCKBERND, MICHAELJERI TRUST         MM250'         764308000002 COR TH NW14200' W45.22* NW142* 23* NV1402.5*N XW142* 23* NV1402.5*N XW142* 23* NV1402*NL*24* E1286.88* SNU14* 23* NV1503.5*N N147.2*N XW142* 23* NV1503.5*N N147.2*N XW142* 23* NV1505.5*N XW1442* 23* N	14	KEALY, TIMOTHY E-NANCY J		18489 HONEYSUCKLE		
Interference         Status         Status         E60 TO POB           15         NEWMAN, TAMI D TRUST         1885 HONEYSUCKLE         754307200003         LAKE TWP 7.75-43 E107 N170 TW NE NE           16         REID, RONALD E-JAME S         1217 JEININGS AVE, COUNCIL BLUFFS, IA         754307200004         LAKE TWP 7.75-43 E107 N170 TW NE NE           17         RYAN, TIMOTHY M         1217 JEININGS AVE, COUNCIL BLUFFS, IA         754306400004         LAKE TWP 9.75-43 PT NE SE COMM NE COR TH S325 W1348.5 W45-22 TW 278-18 NL 1/107.2 07           17         RYAN, TIMOTHY M         1925 SHOREYSUCKLE, FRO, COUNCIL BLUFFS, IA         754306400004         LAKE TWP 9.75-43 PT NE SE COMM NE COR TH S325 W1348.5 W45-22 TW 278-18 NL 1/107.2 07           18         RYBIN, JOCHUA         1925 SHOREYSUCKLE, FRO, COUNCIL BLUFFS, IA         754306400004         LAKE TWP 9.75-43 PT E1/2 SE COMM THEN SE COR TH MV1420.0F W45-22 NE 1340.545 S2192.5           18         RYBIN, JOCHUA         JJJJJJJJJJJJJJJJJJJJJJJJJJJJJJJJJJJJ	1					S895.05' W203.32' N348.68' NELY305.70' N282.41'
15         NEWMAN, TAMID TRUST         1983 HOMEYSUCKLE         75430700003         LAKE TWP 7-75-43 E190' N170' NW NE NE           16         REID, RONALD'E-JAME'S         1277 JENNINGS AVE, S1503         754306400004         LAKE TWP 6-75-43 PT NE SE COMM NE COR TH S325 SW1340.5' W45.22' NW278.16' NL'1072.06' E1149.310 PDB           17         RYAN, TIMOTHY M         Image Envert         19253 HOMEYSUCKLE S1503         754306400004         LAKE TWP 6-75-43 PT NE SE COMM NE COR TH S325 SW1340.5' W45.22' NW278.16' NL'1072.06' E1149.310 PDB           17         RYAN, TIMOTHY M         Image Envert         19253 HOMEYSUCKLE S1503         754306100015         CARMER TWP 8-75-43 PT E12 SE COMM NE XC E300' N450'           18         RYBIN, JOSHUA         JUMWE // MJW         225 S 35TH ST. COUNCIL S1503         754306400009         LAKE TWP 8-75-43 PT E12 SE COMM 116'N SE COR TH WINR/20.06' W45.22' NE1348.54' S2192.5' TO POB           19         SCHLICKBERND, MICHAELJERI TRUST         Matter MJWWE // MJWW         21436 LAKE HILL IN, COUNCIL BLUFFS, IA 51501         754306300002         CARMER TWP 5-75-43 PT SW14 COMM INW 02C W1 Y588.14' W17402' SLYB16.75' W11/32.63' SW0305.63'' NB17.8'' TO POB (PARCEL E)           20         SCHUCKBERND, MICHAELJERI TRUST         Matter MSchware Lake TWP 7-75-43 W12/25 R SW COMM SE COR TH R05 COUNCIL BLUFFS, IA 51503         754306300012'         LAKE TWP 7-75-43 W12/25 R SW COMM SE COR TH R05 COUNCIL BLUFFS, IA 51503           21         SEVEN K INC         SEVEN K INC	ì		Timothy E Kealy	51503		E60' TO POB
15         NEWMAN, TAMID TRUST         1983 HOMEYSUCKLE         75430700003         LAKE TWP 7-75-43 E190' N170' NW NE NE           16         REID, RONALD'E-JAME'S         1277 JENNINGS AVE, S1503         754306400004         LAKE TWP 6-75-43 PT NE SE COMM NE COR TH S325 SW1340.5' W45.22' NW278.16' NL'1072.06' E1149.310 PDB           17         RYAN, TIMOTHY M         Image Envert         19253 HOMEYSUCKLE S1503         754306400004         LAKE TWP 6-75-43 PT NE SE COMM NE COR TH S325 SW1340.5' W45.22' NW278.16' NL'1072.06' E1149.310 PDB           17         RYAN, TIMOTHY M         Image Envert         19253 HOMEYSUCKLE S1503         754306100015         CARMER TWP 8-75-43 PT E12 SE COMM NE XC E300' N450'           18         RYBIN, JOSHUA         JUMWE // MJW         225 S 35TH ST. COUNCIL S1503         754306400009         LAKE TWP 8-75-43 PT E12 SE COMM 116'N SE COR TH WINR/20.06' W45.22' NE1348.54' S2192.5' TO POB           19         SCHLICKBERND, MICHAELJERI TRUST         Matter MJWWE // MJWW         21436 LAKE HILL IN, COUNCIL BLUFFS, IA 51501         754306300002         CARMER TWP 5-75-43 PT SW14 COMM INW 02C W1 Y588.14' W17402' SLYB16.75' W11/32.63' SW0305.63'' NB17.8'' TO POB (PARCEL E)           20         SCHUCKBERND, MICHAELJERI TRUST         Matter MSchware Lake TWP 7-75-43 W12/25 R SW COMM SE COR TH R05 COUNCIL BLUFFS, IA 51503         754306300012'         LAKE TWP 7-75-43 W12/25 R SW COMM SE COR TH R05 COUNCIL BLUFFS, IA 51503           21         SEVEN K INC         SEVEN K INC						
16         REID, RONALD E-JAMIE S         1217         JENNINGS AVE, COUNCIL BLUFFS, IA         75430 20003         LAKE TWP 5/543 E190 N170 NW NE NE           16         REID, RONALD E-JAMIE S         1217 JENNINGS AVE, COUNCIL BLUFFS, IA         75430 500004         LAKE TWP 6/543 PT NE SE COMM NE COR TH           17         RYAN, TIMOTHY M         13253 HONEYSUCKLE, RO, COUNCIL BLUFFS, IA         75430 8100015         GARNER TWP 8/7543 N1/2 NW NW EXC E300           18         RYBIN, JOSHUA         13253 SCHUZKBERNO, MICHAELJERI TRUST         75430 8100015         GARNER TWP 8/7543 PT ST 22 COUNT 16 N SEE           19         SCHUCKBERNO, MICHAELJERI TRUST         Mater Mague         225 S 3511 ST. COUNCIL BLUFFS, IA 51501         75430 8100015         GARNER TWP 5/543 PT 5/543 PT SW14 COMM NW COR 116 N SEE           20         SCHUCKBERNO, MICHAELJERI TRUST         Mater Mague         21436 LAKE HILL LN, COUNCIL BLUFFS, IA 51501         754308300011         LAKE TWP 5/543 PT SW14 COMM NW COR 116 N SEE           20         SCHUCKBERNO, MICHAELJERI TRUST         Mater Mague         11456 HONEYSUCKLE, FRO, COUNCIL BLUFFS, IA         754308300011         LAKE TWP 5/543 PT SW14 COMM NW COR 116 NUM COR	15	NEWMAN TAMED TRUCT	Nancy J Kealy			
16         REID, RONALD E-JAME S         1217 JENRINGS AVE, COUNCIL BLUFFS, IA         75430640004         Lake TWP 6-75-43 PT NE SE COMM NE COR TH S325 SW1349.5 W45.22 NW278.18 NLY1072.06 E11493TO POB           17         RYAN, TIMOTHY M         19253 HONEYSUCKLE RD, COUNCIL BLUFFS, IA         75430640004         Lake TWP 6-75-43 PT NE SE COMM NE COR TH S325 SW1349.5 W45.22 NW278.18 NLY1072.06 E11493TO POB           18         RYBIN, JOSHUA         19253 HONEYSUCKLE RD, COUNCIL BLUFFS, IA         754306400005         Lake TWP 6-75-43 PT E172 SE COMM 116W SE COR TH NW1420.00 W45.22 NE1349.54 S2182.5 TO POB           19         SCHLICKBERND, MICHAEL-JERI TRUST         MMMM         21438 LAKE HILL IN, COUNCIL BLUFFS, IA 51601         764306300002         GARNER TWP 5-75-43 PT SW14 COMM NW COR TH E329 JF SED74 A7 ELV86.68 SWL Y412.23 WL Y555.14 W474.02 SLY616.75 WL Y324.63 SW305.53 N 1617,64 TO POB (PARCEL E)           20         SCHWARTE, GARY A-MAXINE M         Image Show Market Schemen         18458 HONEYSUCKLE RD, COUNCIL BLUFFS, IA 51503         754306300012         Lake TWP 5-75-43 PT SW14 COMM NW COR TH E329 JF SE374 A7 ELV86.68 SWL Y412.23 WL Y555.14 W474.02 SLY616.75 WL Y324.63 SW305.53 N 1617,64 TO POB (PARCEL E)           20         SCHWARTE, GARY A-MAXINE M         Image Show Market Schemen         18458 HONEYSUCKLE RD, COUNCIL BLUFFS, IA 5103         754307100007         Lake TWP 7-75-43 W172 E1/2 NW N735.57 W 327 S7.37 SE 320 TO POB (PARCEL C)           21         SEVEN K INC         18468 HONEYSUCKLE RD, COUNCIL BLUFFS, IA 5103         754307100007					754307200003	LAKE TWP 7-75-43 E190' N170' NW NE NE
16         REID, RONALD E-JAMIE S         1217 JEMNINGS AVE, COUNCIL BLUFFS, IA         754306400004         LAKE TWP 6-75-43 PT NE SE COMM NE COR TH S325 SW1349.5 W45.22 NW278.18 NLY1072.06 E1149.3 TO POB           17         RYAN, TIMOTHY M         James 5 Red         1273 HONEYSUCKLE RD, COUNCIL BLUFFS, IA         764306400004         LAKE TWP 6-75-43 PT NE SE COMM NE COR TH S325 SW1349.5 W45.22 NW278.18 NLY1072.06 E1149.3 TO POB           18         RYBIN, JOSHUA         TESTS HONEYSUCKLE RUFS, IA 51503         764308100015         CARNER TWP 8-75-43 PT E1/2 SE COMM 116/N SE COR TH NW1420.06 W45.22 NE1349.54 S2192.5 TO POB           19         SCHLICKBERND, MICHAELJERI TRUST         JUMUK         21436 LAKE HILL LN, COUNCIL BLUFFS, IA 51503         764306300002         LAKE TWP 5-75-43 PT SW14 COMM NW COR TH 6829.87 SEFX.43 PT E1/2 SE COMM 116/N SE COR TH NW1420.06 W45.22 NE1349.54 S2192.5 TO POB           19         SCHLICKBERND, MICHAELJERI TRUST         Z1436 LAKE HILL LN, COUNCIL BLUFFS, IA 51603         764306300002         CARNER TWP 5-75-43 PT SW14 COMM NW COR TH 6829.87 SEFX.44 22 LY86.88 SM1412.23 W1 Y55.14 W474.02 SLY616.78 W1 Y32.64.83 SW305.53 HIND 1, 48 TO POB (PARCEL 51603           20         SCHWARTE, GARY A-MAXINE M         Image A Schwark LAKE TWP 6-75-43 PT SE SW COMM SE COR TH N737.50 W 330' S737.50' S30' TO POB (PARCEL 51603         LAKE TWP 6-75-43 PT 5-65 W1 72.43 W12 E3/2 NW W1 Y55.14 W474.02 SLY616.78 W1 Y32.64.83 SW305 S737.50' S30' TO POB (PARCEL C)           21         SEVEN K INC         Ib469 HONEYSUCKLE RD, COUNCLI BLUFFS, IA 51603         754307100807 </td <td></td> <td></td> <td></td> <td></td> <td></td> <td></td>						
International bound of the construction         The second of the construction <t< td=""><td></td><td></td><td></td><td></td><td></td><td></td></t<>						
International bound of the construction         The second of the construction <t< td=""><td></td><td></td><td></td><td></td><td></td><td></td></t<>						
Renalt E Read         COUNCIL BLUFFS, IA 51303         S325 SW1349.5 W45.22 NW278.18 NLY1072.06" E1149.3T0 POB           17         RYAN, TIMOTHY M         Image: State Stat	16	REID, RONALD E-JAMIE S		1217 JENNINGS AVE.	754306400004	LAKE THIP 6.75 43 PT NE SE COMMANE COD TH
Image Res         51903         E1149.3TO POB           17         RYAN, TIMOTHY M         Jamma S Bed         19253 HONEYSUCKLE RD, COUNCIL BLUFFS, IA         754308100015         GARNER TWP 8-75-43 N1/2 NW NW EXC E300° N450°           18         RYBIN, JOSHUA         Jumma S Bed         225 S 35TH ST, COUNCIL BLUFFS, IA 51501         754308400009         LAKE TWP 8-75-43 N1/2 NW NW EXC E300° N450°           18         RYBIN, JOSHUA         Jumma S Bed         225 S 35TH ST, COUNCIL BLUFFS, IA 51501         75430640009         LAKE TWP 8-75-43 PT E1/2 SE COMM 118'N SE COR TH NW1420.06 W45.22 NE1349.54' S2192.5 TO POB           19         SCHUCKBERND, MICHAEL-JERI TRUST         Mathem Safadeterror         21436 LAKE HILL IN, COUNCIL BLUFFS, IA 51503         754305300002         GARNER TWP 5-75-43 PT SW1/4 COMM NW COR TH E329.97' SE674.43' ELY896.88' SWLY412.23' WL 1956.14' W47.402' SLY896.88' SWLY412.23' WL 1956.53' NI617.64' TO POB (PARCEL E)           20         SCHWARTE, GARY A-MAXINE M         18456 HONEYSUCKLE Gev A Schware         754306300011         LAKE TWP 6-75-43 PT SE SW COMM SE COR TH N737.50' W330' S737.50' E330' TO POB (PARCEL E)           21         SEVEN K INC         Nation M Schware         18489 HONEYSUCKLE RO, COUNCIL BLUFFS, IA 51503         754307100007         LAKE TWP 7-75-43 W1			1	COUNCIL BLUFFS, IA		S325' SW1349.5' W45.22' NW278.18' NLY1072.06'
17         RYAN, TIMOTHY M         19253 HONEYSUCKLE RD, COUNCIL BLUFFS, IA 51503         754308100015         GARNER TWP 8-75-43 N1/2 NW NW EXC E300' N450'           18         RYBIN, JOSHUA         225 S 35TH ST, COUNCIL BLUFFS, IA 51501         754308400009         LAKE TWP 6-75-43 PT E1/2 SE COMM 116'N SE COR TH NW1420.06' W45.22' NE1349.54' S2192.5 TO POB           19         SCHLICKBERND, MICHAEL-JERI TRUST         Mathem Schlisbernd Gary A Schwarb         21436 LAKE HILL IN, COUNCIL BLUFFS, IA 51503         754306300002         GARNER TWP 5-75-43 PT SW1/4 COMM NW COR TH E329.97' SE674.43' ELY896.88' SWLY412.23' WLY558.14' W474.02' SLY916.75' WLY324.63' SW305.63' N1617.64' TO POB (PARCEL E)           20         SCHWARTE, GARY A-MAXINE M         18456 HONEYSUCKLE RD, COUNCIL BLUFFS, IA 51503         754306300011 LAKE TWP 6-75-43 PT SE SW COMM SE COR TH N737.50' W330' S737.50' E330' TO POB (PARCEL C)           21         SEVEN K INC         18469 HONEYSUCKLE RD, COUNCIL BLUFFS, IA 51503         754307100007 LAKE TWP 7-75-43 W1/2 E1/2 NW			Ronald E Reid	51503		E1149.3'TO POB
17         RYAN, TIMOTHY M         19253 HONEYSUCKLE RD, COUNCIL BLUFFS, IA 51503         754308100015         GARNER TWP 8-75-43 N1/2 NW NW EXC E300' N450'           18         RYBIN, JOSHUA         225 S 35TH ST, COUNCIL BLUFFS, IA 51501         754308400009         LAKE TWP 6-75-43 PT E1/2 SE COMM 116'N SE COR TH NW1420.06' W45.22' NE1349.54' S2192.5 TO POB           19         SCHLICKBERND, MICHAEL-JERI TRUST         Mathem Schlisbernd Gary A Schwarb         21436 LAKE HILL IN, COUNCIL BLUFFS, IA 51503         754306300002         GARNER TWP 5-75-43 PT SW1/4 COMM NW COR TH E329.97' SE674.43' ELY896.88' SWLY412.23' WLY558.14' W474.02' SLY916.75' WLY324.63' SW305.63' N1617.64' TO POB (PARCEL E)           20         SCHWARTE, GARY A-MAXINE M         18456 HONEYSUCKLE RD, COUNCIL BLUFFS, IA 51503         754306300011 LAKE TWP 6-75-43 PT SE SW COMM SE COR TH N737.50' W330' S737.50' E330' TO POB (PARCEL C)           21         SEVEN K INC         18469 HONEYSUCKLE RD, COUNCIL BLUFFS, IA 51503         754307100007 LAKE TWP 7-75-43 W1/2 E1/2 NW					•	
18         RYBIN, JOSHUA         19/23 HONEYSUCKLE RD, COUNCIL BLUFFS, IA 51503         754308100015         GARNER TWP 8-75-43 N1/2 NW NW EXC E300" N450"           18         RYBIN, JOSHUA         225 S 35TH ST, COUNCIL BLUFFS, IA 51501         754308400009         LAKE TWP 6-75-43 PT E1/2 SE COMM 116'N SE COR TH NW1420.06'W45.22' NE1349.54' S2192.5 TO POB           19         SCHLICKBERND, MICHAEL-JERI TRUST         Mathem Schlichbenno         21436 LAKE HILL LN, COUNCIL BLUFFS, IA 51501         754305300022         GARNER TWP 5-75-43 PT SW14/ COMM NW COR TH 6239.97' SE674.43' ELY896.88' SWLY412.23' WLY55.81' W474.02' SLY516.73' WLY324.63' SW305.63' N1617.64' TO POB (PARCEL E)           20         SCHWARTE, GARY A-MAXINE M         18456 HONEYSUCKLE RD, COUNCIL BLUFFS, IA 51503         754308300011 LAKE TWP 6-75-43 PT SE SW COMM SE COR TH N737.50' W330' S737.50' E330' TO POB (PARCEL E)           21         SEVEN K INC         18489 HONEYSUCKLE RD, COUNCIL BLUFFS, IA 51503         754307100007         LAKE TWP 7-75-43 W1/2 E1/2 NW	17	RYAN TIMOTHY M	Jamie S Reid			
18         RYBIN, JOSHUA         Jump         Jump         Store         Store         Store         COR TH NW1420.06 W45.22 NE1349.54'S 2192.5 TO POB           18         RYBIN, JOSHUA         JUMWH         M35h         225 S 35TH ST. COUNCIL BLUFFS, IA 51501         764306400009         LAKE TWP 6-75.43 PT E1/2 SE COMM 116'N SE COR TH NW1420.06 W45.22 NE1349.54'S 2192.5 TO POB           19         SCHLICKBERND, MICHAEL-JERI TRUST         Mathematic Schlichberno         21436 LAKE HILL LN, COUNCIL BLUFFS, IA 51503         754306300002         GARNER TWP 5-75.43 PT SW1/4 COMM NW COR TH E329.97' SE674.43' ELY896.88' SWLV412.23' WL Y558.14' W474.02' SLY816.75' WL Y324.83' SW305.63' N1617.64' TO POB (PARCEL E)           20         SCHWARTE, GARY A-MAXINE M         Image and the schwarte         18456 HOMEYSUCKLE S1503         754306300011         LAKE TWP 6-75.43 PT SE SW COMM SE COR TH N737.50' W330' S737.50' E330' TO POB (PARCEL E)           21         SEVEN K INC         Image and the schwarte         18489 HONEYSUCKLE RD, COUNCIL BLUFFS, IA         754307100007         LAKE TWP 7-75.43 W1/2 E1/2 NW					754308100015	GARNER TWP 8-75-43 N1/2 NW NW EXC E300'
18       RYBIN, JOSHUA       225 S 35TH ST. COUNCIL BLUFFS, IA 51501       754306400009       LAKE TWP 6-75-43 PT E1/2 SE COMM 116'N SE COR TH NW1420.06' W45.22' NE1349.54' S2192.5 TO POB         19       SCHLICKBERND, MICHAEL-JERI TRUST       21436 LAKE HILL LN, COUNCIL BLUFFS, IA 51503       754305300002       GARNER TWP 5-75-43 PT SW1/4 COMM NW COR TH E329.97' SE674.43' ELY896.88' SWLY412.23' WLY558.14' W474.02' SLY616.79' WLY324.63' SW305.63' N1617.64' TO POB (PARCEL E)         20       SCHWARTE, GARY A-MAXINE M       18456 HONEYSUCKLE Gary A Schwarte       754306300011       LAKE TWP 6-75-43 PT SS SW COMM SE COR TH N737.50' W330' S737.50' E330' TO POB (PARCEL C)         21       SEVEN K INC       18469 HONEYSUCKLE RD, COUNCIL BLUFFS, IA 51503       754307100007       LAKE TWP 7-75-43 W1/2 E1/2 NW			The second s			-N450'
18       RYBIN, JOSHUA       225 S 35TH ST. COUNCIL BLUFFS, IA 51501       754306400009       LAKE TWP 6-75-43 PT E1/2 SE COMM 116'N SE COR TH NW1420.06' W45.22' NE1349.54' S2192.5 TO POB         19       SCHLICKBERND, MICHAEL-JERI TRUST       21436 LAKE HILL LN, COUNCIL BLUFFS, IA 51503       754305300002       GARNER TWP 5-75-43 PT SW1/4 COMM NW COR TH E329.97' SE674.43' ELY896.88' SWLY412.23' WLY558.14' W474.02' SLY616.79' WLY324.63' SW305.63' N1617.64' TO POB (PARCEL E)         20       SCHWARTE, GARY A-MAXINE M       18456 HONEYSUCKLE Gary A Schwarte       754306300011       LAKE TWP 6-75-43 PT SS SW COMM SE COR TH N737.50' W330' S737.50' E330' TO POB (PARCEL C)         21       SEVEN K INC       18469 HONEYSUCKLE RD, COUNCIL BLUFFS, IA 51503       754307100007       LAKE TWP 7-75-43 W1/2 E1/2 NW			Bungs and Citoria			
19       SCHLICKBERND, MICHAEL-JERI TRUST       Mathematical Schlickbernd       21436 LAKE HILL LN, COUNCIL BLUFFS, IA 51501       754305300002       GARNER TWP 5-75-43 PT SW1/4 COMM NW COF TH E329.97 SE674.43* ELY896.88* SWLY412.23* WLY558.14* W474.02* SLY616.75* WLY324.63* SW305.63* N1617.64* TO POB (PARCEL E)         20       SCHWARTE, GARY A-MAXINE M       18456 HONEYSUCKLE Gary A Schwarte       754306300011       LAKE TWP 6-75-43 PT SE* SW COMM SE COR TH N737.50* W330* S737.50* E330* TO POB (PARCEL E)         21       SEVEN K INC       18489 HONEYSUCKLE RD, COUNCIL BLUFFS, IA       754307100007       LAKE TWP 7-75-43 W1/2 E1/2 NW						
19       SCHLICKBERND, MICHAEL-JERI TRUST       MMMH MShu       21436 LAKE HILL LN, COUNCIL BLUFFS, IA 51501       COR TH NW1420.06 W45.22 NE1349.54' S2192.5 TO POB         19       SCHLICKBERND, MICHAEL-JERI TRUST       Mmm MShu       21436 LAKE HILL LN, COUNCIL BLUFFS, IA 51503       754305300002       GARNER TWP 5-75-43 PT SW1/4 COMM NW COM TH E329.97' SE674.43' ELY896.88' SWLY412.23' WLY558.14' W474.02' SLY816.75' WLY324.63' SW305.63' N1617.64' TO POB (PARCEL E)         20       SCHWARTE, GARY A-MAXINE M       18456 HONEYSUCKLE Gary A Schwarte       754306300011 LAKE TWP 6-75-43 PT SE SW COMM SE COR TH N737.50' W330' S737.50' E330' TO POB (PARCEL 51503         21       SEVEN K INC       18469 HONEYSUCKLE RD, COUNCIL BLUFFS, IA 51503       754307100007       LAKE TWP 7-75-43 W1/2 E1/2 NW	18	RYBIN, JOSHUA		225 S 35TH ST, COUNCIL	754306400009	LAKE TWP 6-75-43 PT E1/2 SE COMM 116'N SE
19       SCHLICKBERND, MICHAEL-JERI TRUST       Mathematic Schlickbernd       21436 LAKE HILL LN, COUNCIL BLUFFS, IA 51503       754305300002       GARNER TWP 5-75-43 PT SW1/4 COMM NW COR TH E329.97' SE674.43' ELY896.88' SWLY412.23' WLY558.14' W474.02' SLY616.75' WLY324.63' SW305.63' N1617.64' TO POB (PARCEL E)         20       SCHWARTE, GARY A-MAXINE M       18456 HONEYSUCKLE Gary A Schwarte       754306300011       LAKE TWP 6-75-43 PT SE SW COMM SE COR TH N737.50' W330' S737.50' E330' TO POB (PARCEL 51503         21       SEVEN K INC       18469 HONEYSUCKLE RD, COUNCIL BLUFFS, IA 51503       754307100007       LAKE TWP 7-75-43 W1/2 E3/2 NW			and the	BLUFFS, IA 51501		COR TH NW1420.06' W45.22' NE1349.54' S2192.57'
20       SCHWARTE, GARY A-MAXINE M         21       SEVEN K INC             22       SEVEN K INC             23       SEVEN K INC             24 <td< td=""><td></td><td></td><td>10Mit / Char</td><td></td><td></td><td>ТО РОВ</td></td<>			10Mit / Char			ТО РОВ
20       SCHWARTE, GARY A-MAXINE M         21       SEVEN K INC             22       SEVEN K INC             23       SEVEN K INC             24 <td< td=""><td></td><td></td><td>0 / 000</td><td></td><td></td><td></td></td<>			0 / 000			
20       SCHWARTE, GARY A-MAXINE M         21       SEVEN K INC             22       SEVEN K INC             23       SEVEN K INC	19	SCHLICKBERND, MICHAEL-JERI TRUST	3		754205200000	
20         SCHWARTE, GARY A-MAXINE M         51503         WLY558.14' W474.02' SLY616.75' WLY324.63' SW305.63' N1617.64' TO POB (PARCEL E)           20         SCHWARTE, GARY A-MAXINE M         18456 HONEYSUCKLE Gary A Schwarte         754306300011 LAKE TWP 6-75-43 PT SE SW COMM SE COR TH N737.50' W330' S737.50' E330' TO POB (PARCEL 51503           21         SEVEN K INC         18489 HONEYSUCKLE RD, COUNCIL BLUFFS, IA 51503         754307100007         LAKE TWP 7-75-43 W1/2 E1/2 NW			m ton		754305300002	'GARNER TWP 5-75-43 PT SW1/4 COMM NW COR TH E329 97' SE674 43' EL VR05 88' SM( M440 03'
20       SCHWARTE, GARY A-MAXINE M       Jeri Schlickterind       18456 HONEYSUCKLE RD, COUNCIL BLUFFS, IA 51503       754306300011 LAKE TWP 6-75-43 PT SE SW COMM SE COR TH N737.50' W330' S737.50' E330' TO POB (PARCEL E) N737.50' W330' S737.50' E330' TO POB (PARCEL C)         21       SEVEN K INC       18489 HONEYSUCKLE RD, COUNCIL BLUFFS, IA 51503       754307100007       LAKE TWP 7-75-43 W1/2 E1/2 NW			Minael Schlickbernd			WLY558.14' W474.02' SLY616.75' WLY324.63'
20         SCHWARTE, GARY A-MAXINE M         18456 HONEYSUCKLE RD, COUNCIL BLUFFS, IA         754306300011 N737.50' W330' S737.50' E330' TO POB (PARCEL 51503           21         SEVEN K INC         18489 HONEYSUCKLE RD, COUNCIL BLUFFS, IA         754307100007 RD, COUNCIL BLUFFS, IA         LAKE TWP 6-75-43 PT SE SW COMM SE COR TH N737.50' W330' S737.50' E330' TO POB (PARCEL C)			10->	_		SW305.63' N1617.64' TO POB (PARCEL E)
Constraint of the second state of the secon			Jeri Schlichterna			
Gary A Schwarte         RD, COUNCIL BLUFFS, IA 51503         N737.50' W330' S737.50' E330' TO POB (PARCEL C)           21         SEVEN K INC         N8489 HONEYSUCKLE RD, COUNCIL BLUFFS, IA         754307100007 RD, COUNCIL BLUFFS, IA         LAKE TWP 7-75-43 W1/2 E1/2 NW	20	SCHWARTE, GARY A-MAXINE M			754306300011	LAKE TWP 6-75-43 PT SE SW COMM SE COR TH
21 SEVEN K INC 18489 HONEYSUCKLE 754307100007 LAKE TWP 7-75-43 W1/2 E1/2 NW RD, COUNCIL BLUFFS, IA			- Gary A Schwarte			N737.50' W330' S737,50' E330' TO POB (PARCEL
21 SEVEN K INC 18489 HONEYSUCKLE 754307100007 LAKE TWP 7-75-43 W1/2 E1/2 NW RD, COUNCIL BLUFFS, IA				01000		
21 SEVEN K INC 18489 HONEYSUCKLE 754307100007 LAKE TWP 7-75-43 W1/2 E1/2 NW RD, COUNCIL BLUFFS, IA			Nata 10a			
RD, COUNCIL BLUFFS, IA	21	SEVEN K INC	Maxine M Schwarte	18489 HONEYSUCKLE	754307100007	
51503				RD, COUNCIL BLUFFS, IA	100001	URICE FWP 7-70-43 W172 E372 NW
	1			51503		

0

.

PETITIONER	OWNER SEVEN K INC	SIGNATURES	ADDRESS	PIN	PROPERTY DESCRIPTION
	SEVENTING		18489 HONEYSUCKLE RD, COUNCIL BLUFFS, IA 51503	754307100008	LAKE TWP 7-75-43 E1/2 E1/2 NW EXC COMM N1/4 COR S895.05' W203.32' N348.68' NELY305.70' N282.41' E60' TO POB
22	STEFFES, MICHAEL A	MOD	21375 LAKE HILL LN, COUNCIL BLUFFS, IA 51503	754305300003	GARNER TWP 5-75-43 PT SW1/4 COMM NW COR SE SW TH S48.18' SW245.28' NW927.11' N98.81' NW287.94'E474.02' SE558.14'SLY482.64' TO POB(PARCEL D)

.

# **Other Business**

### Maria Sieck/Public Health Administrator

Discussion and/or decision for County to pay for flu shots for part-time employees.

# **Received/Filed**

# **Closed Session**