Consent Agenda

388-22 45-388

December 27, 2022

MET IN REGULAR SESSION

The Board of Supervisors met in regular session at 10:00 A.M. All members present. Chairman Wichman presiding.

PLEDGE OF ALLEGIANCE

1. CONSENT AGENDA

After discussion was held by the Board, a motion was made by Grobe, and second by Belt, to approve:

A. December 20, 2022, Minutes as read.

UNANIMOUS VOTE. Motion Carried.

2. SCHEDULED SESSIONS

Motion by Shea, second by Grobe, to approve the Board to sign the Tyler Termination Agreement for Executive Project.

UNANIMOUS VOTE. Motion Carried.

Motion by Shea, second by Belt, to approve the funding for quote for replacement Timeclocks in the amount of \$25,352.

UNANIMOUS VOTE. Motion Carried.

Motion by Schultz, second by Grobe, to approve project plans for FM-C078(207)- - 55-78; reconstructing L66 from Tamarack Road North 0.41 miles.

UNANIMOUS VOTE. Motion Carried.

3. OTHER

Jana Lemrick/Director, Human Resources and Matt Wyant/Director, Planning and Development appeared before the Board to discuss employee recognition for completing NACO High Performance Leadership Academy. Discussion only. No Action Taken.

4. RECEIVED/FILED

- A. Salary Action(s):
 - 1) Conservation Employment of Hallie Uhlig, Lauren Hargreaves, Ted Duitsman, Dale Ostrander, Ryan Grieb, Dylan Reimer and Jacob Boaz as Ski/Snowboard Instructors.
 - 2) Conservation Employment of Amy Graeve and Mary Graeve as Ticket Agents.
 - 3) Conservation Employment of Fiona Bryant and Meleia Hetzel as Hospitality and Guest Services workers.
 - 4) Conservation Employment of Bryce McIntosh as a Cleaning and Support Team Member.
 - 5) Sheriff Payroll status change for Zach Norman.
 - 6) Communications Payroll status change for Taylor Winey.
- B. Out of State Travel Notification:
 - 1) Secondary Roads Out of State Travel Notification for John Rasmussen.
- C. Report(s):
 - 1) Sheriff's Report of Fees Disbursed and Collected for November 2022.

5. PUBLIC COMMENTS

Lisa Lima and Susan Miller both wanted to Thank the Board for everything they have done in 2022.

6. CLOSED SESSION

Motion by Shea, second by Schultz, to go into Closed Session pursuant to Iowa Code 20.17.(3) for discussion and/or decision on labor negotiations/collective bargaining matters.

Roll Call Vote: AYES: Wichman, Belt, Grobe, Schultz, Shea. Motion Carried.

Motion by Shea, second by Schultz, to go out of Closed Session.

Roll Call Vote: AYES: Wichman, Belt, Grobe, Schultz, Shea. Motion Carried.

Motion by Shea, second Belt, to go into Closed Session pursuant to Iowa Code §21.5(1)(i), for discussion and/or decision on personnel matters.

389-22 45-389

Roll Call Vote: AYES: Wichman, Belt, Grobe, Schultz, Shea. Motion Carried.

Motion by Schultz, second by Grobe, to go out of Closed Session.

Roll Call Vote: AYES: Wichman, Belt, Grobe, Schultz, Shea. Motion Carried.

Motion by Schultz, second by Grobe set aside agenda to pay Lea Voss her sick leave, per policy in the amount of \$5,895.32.

Roll Call Vote: AYES: Wichman, Belt, Grobe, Schultz, Shea. Motion Carried.

Motion by Schultz, second by Shea, to go into Closed Session pursuant to Iowa Code §21.5(1)(c), for pending or potential litigation.

Roll Call Vote: AYES: Wichman, Belt, Grobe, Schultz, Shea. Motion Carried.

Motion by Shea, second by Belt, to go out of Closed Session.

Roll Call Vote: AYES: Wichman, Belt, Grobe, Schultz, Shea. Motion Carried

Motion by Schultz, second by Belt, to have County Ttorney move forward with settlement agreement as discussed in Closed Session.

Roll Call Vote: AYES: Wichman, Belt, Grobe, Schultz, Shea. Motion Carried

7. BUDGET STUDY SESSION

Mitch Kay/Director, Finance and Budget appeared before the Board for a Budget Study Session. Discussion only. No Action Taken.

8. ADJOURN

Motion by Schultz, second by Grobe, to adjourn meeting. UNANIMOUS VOTE. Motion Carried.

THE BOARD ADJOURNED SUBJECT TO CALL AT 12:15 P. M.

	Tim Wichman, Chairman	
ATTEST:		
Melvyn Houser, Auditor		
APPROVED: January 3, 2023		
PUBLISH: X		

Scheduled Sessions

District Court Judge Maggie Popp Reyes

Swearing in of Elected Officials.

Election of Board Chair and Chair Pro-Tem for 2023.

Discussion and/or decision to approve and authorize Board to sign Resolution No. 06-2023 entitled: Resolution Authorizing the County Engineer to close Secondary Roads for construction and/or maintenance.

RESOLUTION NO. 06-2023

RESOLUTION AUTHORIZING THE COUNTY ENGINEER TO CLOSE SECONDARY ROADS FOR CONSTRUCTION AND/OR MAINTENANCE.

WHEREAS, Section 306.41 of the Code of Iowa, 2002, provides that "The agency having jurisdiction and control over any highway in the state, or the chief engineer of said agency when delegated by such agency, may temporarily close sections of a highway by formal resolution entered upon the minutes of such agency when reasonably necessary because of construction, reconstruction, maintenance, or natural disaster and shall cause to be erected ROAD CLOSED signs and partial or total barricades in the roadway at each end of the closed highway section and on the closed highway where that highway is intersected by other highways if such intersection remains open. Any numbered road closed over forty-eight hours shall have a designated detour route. The agency having jurisdiction over a section of highway closed in accordance with the provisions of this section, or the persons or contractors employed to carry out the construction, reconstruction, or maintenance of the closed section of highway, shall not be liable for any damages to any vehicle that enters the closed section of highway or the contents of such vehicle or for any injuries to any person that enters the closed section of highway, unless the damages are caused by gross negligence of the agency or contractor,"

NOW THEREFORE BE IT RESOLVED by the Pottawattamie County Board of Supervisors in session this 3rd day of January, 2022, that the County Engineer be authorized to close Pottawattamie County Secondary roads as necessary with the actual dates of closure to be determined by the County Engineer as follows:

For Construction: Any project as described in the approved "Pottawattamie County Secondary Road Construction Program for the fiscal year 2023-2024, and any approved supplements thereto."

For Emergency Closure of any road for maintenance purposes: Any route deemed necessary by the County Engineer.

Dated this 3rd day of January, 2023.

ROLL CALL VOTE

			ABSTAIN	ABSENT
	AYE	NAY		
	0	0	0	0
Brian Shea				
	0	0	0	0
Tim Wichman				
	0	0	0	0
Scott Belt				
	0	0	0	0
Susan Miller				
T 00 I	0	0	0	0
Jeff Jorgensen				
ATTEST:				
Melvyn Houser, Count	y Auditor			
, , , , , , , , , , , , , , , , , , ,	,			
RECOMMENDED:				
	G . F .			

Pottawattamie County Engineer

Discussion and/or decision to approve and authorize Board to sign Resolution No. 07-2023 entitled: Resolution Authorizing the County Engineer to Certify Completion Papers and Make Final Acceptance of Contract Work on the Farm to Market and Federal Aid Systems.

RESOLUTION NO. 07-2023

RESOLUTION TO AUTHORIZE THE COUNTY ENGINEER TO ADMINISTER AND MANAGE CONTRACTS FOR THE SECONDARY ROADS DEPARTMENT, CERTIFY COMPLETION PAPERS AND MAKE FINAL ACCEPTANCE OF CONTRACT WORK USING LOCAL, FARM TO MARKET, AND FEDERAL AID FUNDS.

WHEREAS, it is necessary that the Pottawattamie County Engineer be empowered by the Pottawattamie County Board of Supervisors to execute the Certificate of Completion and make final acceptance of Farm-to-Market contract construction work as provided for in Section 310 of the Code of Iowa, 2002, as well as, Local and Federally funded contract construction work,

NOW THEREFORE BE IT RESOLVED by the Pottawattamie County Board of Supervisors in session this 3rd day of January, 2023, that said County Engineer John A. Rasmussen, be hereby designated, authorized, and empowered on behalf of the Pottawattamie County Board of Supervisors to administer and manage contracts for the Secondary Roads Department, execute the Certification of Completion of Work and Final Acceptance thereof in accordance with plans and specifications utilizing Local, Farm-to-Market and Federally funded construction projects for the Secondary Roads Department in Pottawattamie County for the year 2023.

Dated this 3rd day of January, 2023.

	ROLL CALL VOTE			
	AYE	NAY	ABSTAIN	ABSENT
Brian Shea	0	0	0	0
Tim Wichman	0	0	0	0
Scott Belt	0	0	0	0
Susan Miller	0	0	0	0
Jeff Jorgensen	0	0	0	0
ATTEST: Melvyn Houser, County Au	ditor			
RECOMMENDED:	N			
Pottawattamie County E	Lngineer			

Discussion and/or decision to approve and authorize Board to sign Resolution No. 08-2023 entitled: Resolution to authorize the County Engineer to Issue and sign Special Permits for the Movement of Vehicles of Excessive Size and Weight upon Pottawattamie County Secondary Roads.

RESOLUTION NO. 08-2023

RESOLUTION TO AUTHORIZE THE COUNTY ENGINEER TO ISSUE AND SIGN SPECIAL PERMITS FOR THE MOVEMENT OF VEHICLES OF EXCESSIVE SIZE AND WEIGHT UPON POTTAWATTAMIE COUNTY SECONDARY ROADS.

WHEREAS, the Board of Supervisors is empowered under authority of Section 321E.1 of the 2002 Code of Iowa to issue permits for the movement of machines, vehicles, or loads, or combinations thereof which exceed the maximum dimensions and/or weights specified in Sections 321.452 to 321.466 but within the limitations of Chapter 321E upon Secondary Roads under their jurisdiction, and

WHEREAS, it is important that such permits be issued by persons familiar with the statutes and regulations relating to such permits and also with the limitations of the County's roadways, road surfaces, and structures along the selected or designated routes,

NOW THEREFORE BE IT RESOLVED by the Pottawattamie County Board of Supervisors in session this 3rd day of January, 2023, that the Pottawattamie County Engineer and the following named employees of the Secondary Roads Department be authorized to issue and sign special permits for the movement of vehicles of excessive size and weight upon Pottawattamie County Secondary Roads in accordance with said Chapters 321E and 321 as amended:

John A. Rasmussen, County Engineer Mike Bonnet, Program Administrator Kristina R. Treantos, Operations Administrator

Dated this 3rd day of January, 2023.

AYE NAY ABSTAIN **ABSENT** 0 0 0 Brain Shea 0 0 0 0 Tim Wichman 0 0 0 Scott Belt \circ \bigcirc \circ 0 Susan Miller 0 0 0 0 Jeff Jorgensen ATTEST: Melvyn Houser, County Auditor RECOMMENDED: Pottawattamie County Engineer

ROLL CALL VOTE

Discussion and/or decision to approve and sign Contract to purchase additional Right of Way from Patrick E and Doris A Montang in the amount of \$1,380.00.



December 20, 2022

Pottawattamie County Engineer's Office c/o John Rasmussen, Pottawattamie County Engineer 223 South 6th Street, Council Bluffs, Iowa 51501

RE: Pottawattamie County

Project Dumfries and 240th Grading and Paving Project # L-2022-(Dumfries)(240th)--73-78

Tract #8

Dear Mr. Rasmussen:

Enclosed are original, executed copies of the Contract – Purchase Agreement and Easement for Public Roadway Contracts for Tract 8 – Patrick E. and Doris A. Montang. The authorized representative of Pottawattamie County will need to sign both copies of the Contract. One signed original is to be kept by Pottawattamie County and placed in the completed file. The second original should be sent with payment to the property owner.

The Easement for Public Roadway needs to be recorded at the Pottawattamie County Register of Deeds' office. The original, recorded document should be kept in the completed file.

Please send an original executed Contract, a copy of the recorded Easement, and a check in amount of \$1,380.00 made payable to:

Patrick E. Montang and Doris A. Montang 11702 240th Street Council Bluffs, Iowa 51503

Please e-mail copies of the signed contracts, recorded deed, and a copy of the payment to <u>kroegers@midwestrow.com</u> to be included in the electronic file for audit purposes. If you have any questions, please contact us at 402-955-2900.

Sincerely,

Stacey Kroeger Acquisition Agent

Enclosures

13425 "A" Street • Omaha, Nebraska 68144 • 402.955.2900 • Toll-Free: 866.955.2901

THIS AGREEMENT Made and entered into this 19 of December, A.D. 2022

THIS TESTED INTO WILLIAM CITED A THE UNIS	01	were	, A.D. 20
By and between: PATRICK E. MONTANG ar	ıd DORIS A. M	IONTANG	, husband and wife
Address: 11702 240 th Street, Council Bluffs, Iow party of the first part, and the Board of Supervi party of the second part.	va 51503 sors, acting for	Pottawatt	amie County, Iowa,
WITNESSETH:			
In consideration of <u>ONE THOUSAND</u> , <u>THOUSAND</u> , <u>THOUS</u>	reby acknowled asement for use	ged, the pa	arty of the first part
In Section 25, Township 7	4 North, Range	e 43 West	
As shown on plans for Project No. L-2022-(Dum as follows:	fries)(240 th)73	-78 - Addit	tional Rights of Way
See Attached Permane	nt Easement Ex	khibits	
It is hereby agreed that possession of the premises the second part may take immediate possession of for the purposes above set forth, and first par consideration hereinafter named, on or before the	f the premises ut	pon the sig	ning of this contract
Party of the second part agrees to purchase the thereto for road purposes and to pay therefore showing merchantable title.	above describe upon delivery o	ed real esta of warranty	te or take easement deed, or easement,
PERMANENT EASEMENT FOR ROADWA Approximately 1,628 SF at \$1.00 per SF x		\$	1,230.00 ®
ABSTRACT ALLOWANCE:		\$	150.00
	TOTAL	\$	1,380.00
Should the area taken for roadway be more or less the agreed unit price. Any and all verbal agreeme the roadway as finally located require none of the null and void.	nts are merged i	n this writte	en contract. Should
Party of the first part consents to the establishm claims for damages.	ent of the prop	osed road a	and relinquishes all
Rarty of the First Part Month E Month PATRICK E. MONTANG	DORIS A. MO	is C. O	montang
Party of the Second Part: POTTAWATTAMIE CO	DUNTY		
By:, Chai	rman		

RECORDER'S INDEX SE1/4 NE 1/4 ALIQUOT PART: SECTION: 25 /TOWNSHIP: COUNTY: POTTAWATTAMIE T74N / RANGE: R43W PROPRIETOR: PATRICK E. - DORIS A. MC REQUESTED BY: POTTAWATTAMIE. COUNTY DORIS A. MONTANG DATE OF FIELD SURVEY:

PREPARED BY: DAVID E. FORSYTHE, P.L.S., HGM ASSOCIATES INC., 640 5th AVE., COUNCIL BLUFFS, IOWA 51501 (712)323-0530 EXHIBIT "A" PROJECT NO. PAGE 1 OF 2 L-2022-(240TH)--73-78 240TH STREET PARCEL NO. _ 8 PERMANENT POTTAWATTAMIE COUNTY, IA EASEMENT PLAT PATRICK E. - DORIS A. MONTANG ACQUIRED FROM CONTRACT DATED 66.00' EXISTING R.O.W. NE 1/4 NE 1/4 SEC. 25-74-43 m ACQUIRED 33.00 20 40 MM 1/2 MM 1/4 9EC. 30-74-42 20.00' EXISTING R.O.W. Ś NE CORNER SE 1/4 NE 1/4 SECTION 25-74-43 FOUND 5/8" REBAR PI: 501+60.37 N88*31'24"W **ASPEN ROAD** STA. 501+60.37, -0.23' LT. S01'28'36"W 33.00 0 S87*57'40"E 16.82" 32.56' -STA. 501+27.76, -33.19' LT. POINT OF BEGINNING STA. 501+27.90, -50.00' LT.-33.00 EXISTING R.O.W. 127.76 N01'33'25"E 56.90' TEMPORARY EASEMENT CONSIDERATION S01*28'36"W STA. 500+71.00, -50.00' LT. N10°22'09"W 72.57 500+00 STA. 500+00.00, -35.00' LT. SE 1/4 NE 1/4 SEC 25-74-43 N88'26'24"W 2.00'-WEST S01'28'36"W 1323.22 STA. 500+00.00, -33.00' LT. 43 240TH STREET SW 1/4 NW 1/4 SEC. 30-74-42 RANGE S 628 NORTH 66.00' EXISTING R.O.W. EASEMENT 74 TOWNSHIP SE CORNER SE 1/4 NE 1/4 SECTION 25-74-43 FOUND 1/2' REBAR STA. 488+37.18, 1.69' RT PERMANENT 0 I HEREBY CERTIFY THAT THIS LAND SURVEYING DOCUMENT WAS PREPARED AND THE RELATED SURVEY WORK WAS PERFORMED BY ME OR UNDER MY DIRECT PERSONAL SUPERVISION AND THAT I AM A DULY LICENSED PROFESSIONAL THIS STATE OF IOWA. 25 DAVID E FORSYTHE MY LICENSE RENEWAL DATE IS DECEMBER 31, 2022 SECTION PAGES OR SHEETS COVERED BY THIS SEAL: SHEET 1 OF 2 AND SHEET 2 OF 2

PROJECT NO.111921-001

DATE DRAWN 08-03-2022 DRAWN BY

POTTAWATTAMIE COUNTY

PROJECT NO. L-2022-(240TH)--73-78 240TH STREET POTTAWATTAMIE COUNTY, IA

EXHIBIT "A" PERMANENT EASEMENT PLAT

PAGE 2 OF 2 PARCEL NO. 8

ACQUIRED FROM_

PATRICK E. - DORIS A. MONTANG

LEGAL DESCRIPTION

A PARCEL OF LAND BEING A PORTION OF THE SOUTHEAST QUARTER OF THE NORTHEAST QUARTER (SE 1/4 NE 1/4) OF SECTION 25, TOWNSHIP 74 NORTH, RANGE 43 WEST OF THE 5th PRINCIPAL MERIDIAN, POTTAWATTAMIE COUNTY, IOWA, BEING MORE FULLY DESCRIBED AS FOLLOWS:

COMMENCING AT THE NORTHEAST CORNER OF SAID SOUTHEAST QUARTER OF THE NORTHEAST QUARTER (SE 1/4 NE 1/4);

THENCE ON THE EAST LINE OF SAID SOUTHEAST QUARTER OF THE NORTHEAST QUARTER (SE 1/4 NE 1/4), SOUTH 01 DEGREE 28 MINUTES 36 SECONDS WEST, 32.56 FEET;

THENCE NORTH 88 DEGREES 31 MINUTES 24 SECONDS WEST, 33.00 FEET TO A POINT AT STATION 501+27.76, 33.19 FEET LEFT, SAID POINT ALSO BEING ON THE WESTERLY RIGHT-OF-WAY LINE OF 240TH STREET, SAID POINT ALSO BEING THE POINT OF BEGINNING;

THENCE ON SAID WESTERLY RIGHT-OF-WAY LINE, SOUTH 01 DEGREE 28 MINUTES 36 SECONDS WEST, 127.76 FEET TO A POINT AT STATION 500+00.00, 33.00 FEET LEFT;

THENCE NORTH 88 DEGREES 26 MINUTES 24 SECONDS WEST, 2.00 FEET TO A POINT AT STATION 500+00.00, 35.00 FEET LEFT;

THENCE NORTH 10 DEGREES 22 MINUTES 09 SECONDS WEST, 72.57 FEET TO A POINT AT STATION 500+71.00, 50.00 FEET LEFT;

IHENCE NORTH 01 DEGREE 33 MINUTES 25 SECONDS EAST, 56.90 FEET TO A POINT AT STATION 501+27.90, 50.00 FEET LEFT, SAID POINT ALSO BEING ON THE SOUTHERLY RIGHT-OF-WAY LINE OF ASPEN ROAD;

THENCE ON SAID SOUTHERLY RIGHT-OF-WAY LINE, SOUTH 87 DEGREES 57 MINUTES 40 SECONDS EAST, 16.82 FEET TO THE POINT OF BEGINNING.

SAID PARCEL CONTAINS AN AREA OF 1,628 s.f. (0.037 ACRE), MORE OR LESS.

STATION AND OFFSETS ARE BASED ON THE PROPOSED ROADWAY CENTERLINE NOT THE EXISTING SECTION LINE.

IE. S. \Blue_Team\Projects\111921 DUMFRIES AVE AND 240TH ST\Engineering\Dwgs\Survey\111921 PLATS 8-1-22.dwg BY: Jns, SAVE DATE: Aug 1; 2022 10:59 Am. DATE PLOTTED: 8/2/2022 8:26 AM, PLOT SCALE: 1:1

Discussion and/or decision to approve and sign Contract to purchase additional Right of Way from Eric G and Nicole L Thomsen in the amount of \$5,012.00.



December 19, 2022

Pottawattamie County Engineer's Office c/o John Rasmussen, Pottawattamie County Engineer 223 South 6th Street, Council Bluffs, Iowa 51501

RE: Pottawattamie County

Project Dumfries and 240th Grading and Paving Project # L-2022-(Dumfries)(240th)--73-78

Tract #4

Dear Mr. Rasmussen:

Enclosed are original, executed copies of the Contract – Purchase Agreement and Easement for Public Roadway Contracts for Tract 4, Eric G. and Nicole L. Thomsen. The authorized representative of Pottawattamie County will need to sign both copies of the Contract. One signed original is to be kept by Pottawattamie County and placed in the completed file. The second original should be sent with payment to the property owner.

The Easement for Public Roadway needs to be recorded at the Pottawattamie County Register of Deeds' office. The original, recorded document should be kept in the completed file.

Please send an original executed Contract, a copy of the recorded Easement, and a check in amount of \$5,012.00 made payable to:

Eric G. Thomsen and Nicole L. Thomsen 12262 Dumfries Avenue Council Bluffs, Iowa 51503

Please e-mail copies of the signed contracts, recorded easement, and a copy of the payment to kroegers@midwestrow.com to be included in the electronic file for audit purposes. If you have any questions, please contact us at 402-955-2900.

Sincerely,

Stacey Kroeger
Acquisition Agent

Enclosures

13425 "A" Street • Omaha, Nebraska 68144 • 402.955.2900 • Toll-Free: 866.955.2901

CONTRACT – PURCHASE AGREEMENT

THIS AGREEMENT Made and entered into this _	of year	enle	, A.D. 2022,
By and between: ERIC G. THOMSEN and NIC joint tenants with full rights of survivorship and			
Address: <u>12262 Dumfries Avenue</u> , <u>Council Bluft</u> party of the first part, and the <u>Board of Superviso</u> party of the second part.		ottawatt	ramie County, Iowa,
WITNESSETH:			
In consideration of <u>FIVE THOUSAND</u> , <u>TWE</u> receipt of which is hereby acknowledged, the part the second party an easement for use as a public County of Pottawattamie, State of Iowa, to-wit:	ty of the first pa	rt hereby	agrees to furnish to
In Section 24, Township 74	North, Range 4	3 West	
As shown on plans for Project No. L-2022-(Dumfr as follows:	ries)(240 th)73-7	8 - Addi	tional Rights of Way
See Attached Permanen	t Easement Exh	ibits	
It is hereby agreed that possession of the premises the second part may take immediate possession of for the purposes above set forth, and first party consideration hereinafter named, on or before the _	the premises upon agrees to con-	on the signey ey to s	gning of this contract econd party for the
Party of the second part agrees to purchase the a thereto for road purposes and to pay therefore up showing merchantable title.			
PERMANENT EASEMENT FOR ROADWAY Approximately 15,763 SF at \$0.3673094 pe		\$	4,342.00 ®
MOVE TWO TREES		\$	520.00
ABSTRACT ALLOWANCE:		\$	150.00
	TOTAL	\$	5,012.00
Should the area taken for roadway be more or less the agreed unit price. Any and all verbal agreemen the roadway as finally located require none of the null and void.	ts are merged in	this write	ten contract. Should
Party of the first part consents to the establishme claims for damages.	nt of the propos	ed road	and relinquishes all
Party of the First Part			
2 Jun	Hunky	h	
ERIC G. THOMSEN	NICOLE L. TI	IOMSE	N
Party of the Second Part: POTTAWATTAMIE CO	UNTY		
By:, Chair	man		

RECORDER'S INDEX

PARCEL: 21015

ALIQUOT PART: SE1/4 SW 1/4, SW1/4 SE1/4

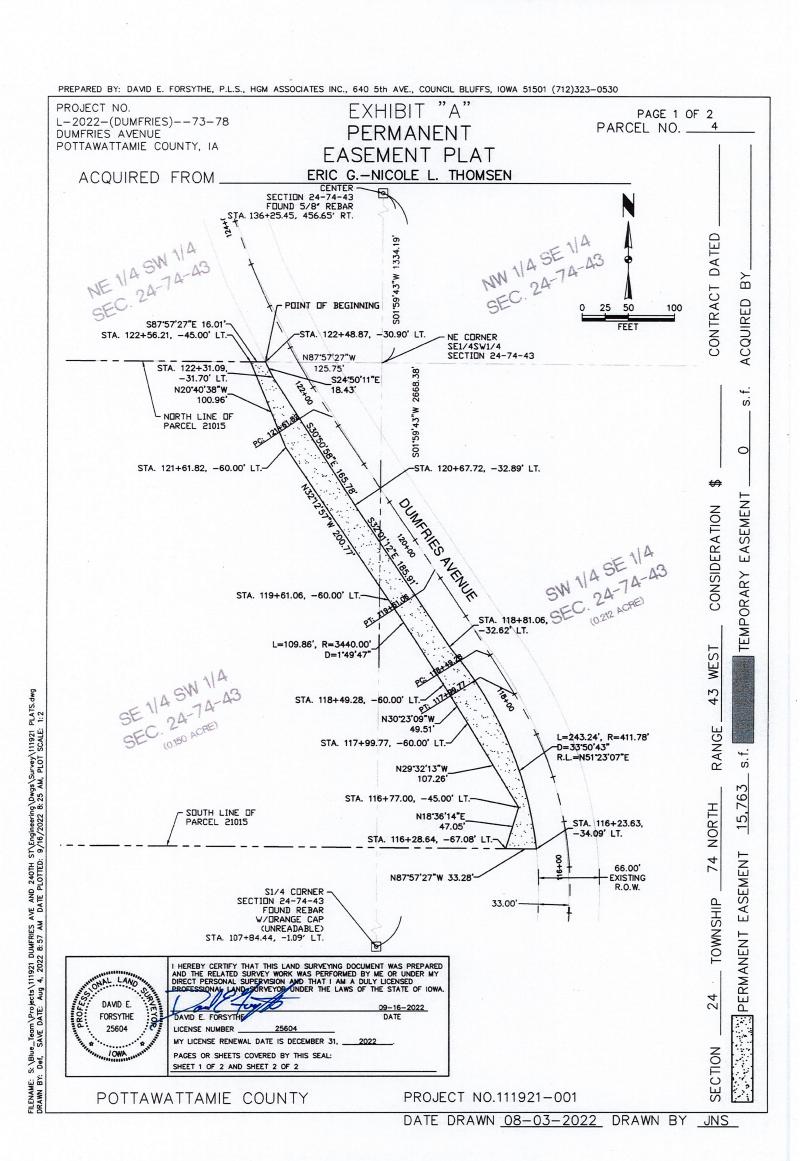
SECTION: 24 /TOWNSHIP: T74N / RANGE: R43W

COUNTY: POTTAWATTAMIE

PROPRIETOR: ERIC G.—NICOLE L. THOMSEN

REQUESTED BY: POTTAWATTAMIE COUNTY

DATE OF FIELD SURVEY: 6-22-2022



PROJECT NO. L-2022-(DUMFRIES)--73-78 DUMFRIES AVENUE POTTAWATTAMIE COUNTY, IA

EXHIBIT "A" PERMANENT EASEMENT PLAT ERIC G.-NICOLE L. THOMSEN

PAGE 2 OF 2 PARCEL NO. 4

ACQUIRED FROM ____

CQUIRED FROM ______ENICOLE E. ITIOMS

LEGAL DESCRIPTION

A PARCEL OF LAND BEING A PORTION OF PARCEL 21015, SAID PARCEL 21015 BEING A PORTION OF THE SOUTHEAST QUARTER OF THE SOUTHWEST QUARTER (SE1/4 SW1/4) AND THE SOUTHWEST QUARTER OF THE SOUTHEAST QUARTER (SW1/4 SE1/4) ALL IN SECTION 24, TOWNSHIP 74 NORTH, RANGE 43 WEST OF THE 5th PRINCIPAL MERIDIAN, POTTAWATTAMIE COUNTY, IOWA, BEING MORE FULLY DESCRIBED AS FOLLOWS:

COMMENCING AT THE CENTER OF SAID SECTION 24;

THENCE ON THE NORTH-SOUTH CENTERLINE OF SAID SECTION 24, SOUTH 01 DEGREE 59 MINUTES 43 SECONDS WEST, 1334.19 FEET TO THE NORTHEAST CORNER OF SAID SOUTHEAST QUARTER OF THE SOUTHWEST QUARTER (SE1/4 SW1/4);

THENCE ON THE NORTH LINE OF SAID SOUTHEAST QUARTER OF THE SOUTHWEST QUARTER (SE1/4 SW1/4), NORTH 87 DEGREES 57 MINUTES 27 SECONDS WEST, 125.75 FEET TO A POINT AT STATION 122+48.87, 30.90 FEET LEFT, SAID POINT BEING ON THE WESTERLY RIGHT-OF-WAY LINE OF DUMFRIES AVENUE, SAID POINT ALSO BEING THE POINT OF BEGINNING;

THENCE ON SAID WESTERLY RIGHT-OF-WAY LINE THE FOLLOWING FOUR (4) COURSES:

- 1) SOUTH 24 DEGREES 50 MINUTES 11 SECONDS EAST, 18.43 FEET TO A POINT AT STATION 122+31.09, 31.70 FEET LEFT;
- 2) SOUTH 30 DEGREES 50 MINUTES 58 SECONDS EAST, 165.78 FEET TO A POINT AT STATION 120+67.72, 32.89 FEET LEFT:
- 3) SOUTH 32 DEGREES 01 MINUTE 12 SECONDS EAST, 185.91 TO A POINT AT STATION 118+81.06, 32.62 FEET LEFT, SAID POINT ALSO BEING ON A NON-TANGENT CURVE, CONCAVE SOUTHWESTERLY TO WHICH POINT A RADIAL LINE BEARS NORTH 51 DEGREES 23 MINUTES 07 SECONDS EAST, 411.78 FEET;
- 4) SOUTHEASTERLY ON SAID CURVE THROUGH A CENTRAL ANGLE OF 33 DEGREES 50 MINUTES 43 SECONDS, 243.24 FEET TO A POINT AT STATION 116+23.63, 34.09 FEET LEFT, SAID POINT ALSO BEING ON THE SOUTH LINE OF SAID PARCEL 21015;

THENCE ON SAID SOUTH LINE, NORTH 87 DEGREES 57 MINUTES 27 SECONDS WEST, 33.28 FEET TO A POINT AT STATION 116+28.64, 67.08 FEET LEFT;

THENCE NORTH 18 DEGREES 36 MINUTES 14 SECONDS EAST, 47.05 FEET TO A POINT AT STATION 116+77.00, 45.00 FEET LEFT:

THENCE NORTH 29 DEGREES 32 MINUTES 13 SECONDS WEST, 107.26 FEET TO A POINT AT STATION 117+99.77, 60.00 FEET LEFT;

THENCE NORTH 30 DEGREES 23 MINUTES 09 SECONDS WEST, 49.51 FEET TO A POINT AT STATION 118+49.28, 60.00 FEET LEFT, SAID POINT ALSO BEING THE BEGINNING OF A CURVE, CONCAVE SOUTHWESTERLY HAVING A RADIUS OF 3440.00 FEET;

THENCE NORTHWESTERLY ON SAID CURVE THROUGH A CENTRAL ANGLE OF 01 DEGREE 49 MINUTES 47 SECONDS, 109.86 FEET TO A POINT AT STATION 119+61.06, 60.00 FEET LEFT;

THENCE NORTH 32 DEGREES 12 MINUTES 57 SECONDS WEST, 200.77 FEET TO A POINT AT STATION 121+61.82, 60.00 FEET LEFT;

THENCE NORTH 20 DEGREES 40 MINUTES 38 SECONDS WEST, 100.96 FEET TO A POINT AT STATION 122+56.21, 45.00 FEET LEFT, SAID POINT BEING ON THE NORTH LINE OF SAID PARCEL 21015;

THENCE ON SAID NORTH LINE, SOUTH 87 DEGREES 57 MINUTES 27 SECONDS EAST, 16.01 FEET TO THE POINT OF BEGINNING.

SAID PARCEL CONTAINS AN AREA OF 15,763 s.f. (0.362 ACRE), MORE OR LESS.

STATION AND OFFSETS ARE BASED ON THE PROPOSED ROADWAY CENTERLINE NOT THE EXISTING PROPERTY LINES AS DEFINED BY A PLAT OF SURVEY RECORDED IN INSTRUMENT 2020-18335 IN THE POTTAWATTAMIE COUNTY RECORDER'S OFFICE.

MANE. 3. (SIUGELEGUII) VIO JOCUS VIITEZ U UUMITRIES AVE. ANU ZAUTH SI (ETGIREBEHING) LINGS (SULVEY) VIITEZ LA PARISONES AVE. TINGTONES AVE. TINGTONES AVE. TINGTONES AVE. TINGTONES AVE. TINGTONES AVE. TINGTONES AVE.

Discussion and/or decision to approve and sign Contract to purchase additional Right of Way from Jeffrey and Julieann Karloff in the amount of \$8,118.00.



December 19, 2022

Pottawattamie County Engineer's Office c/o John Rasmussen, Pottawattamie County Engineer 223 South 6th Street, Council Bluffs, Iowa 51501

RE: Pottawattamie County

Project Dumfries and 240th Grading and Paving Project # L-2022-(Dumfries)(240th)--73-78

Tract #3

Dear Mr. Rasmussen:

Enclosed are original, executed copies of the Contract – Purchase Agreement, Easement for Public Roadway, and Temporary Easement Contracts for Tract 3, Jeffrey and Julieanne Karloff. The authorized representative of Pottawattamie County will need to sign both copies of the Contract – Purchase Agreement. One signed original is to be kept by Pottawattamie County and placed in the completed file. The second original should be sent with payment to the property owner.

The Easement for Public Roadway needs to be recorded at the Pottawattamie County Register of Deeds' office. The original, recorded document should be kept in the completed file.

Please send an original executed Contract, a copy of the recorded Easement, and a check in amount of \$8,118.00 made payable to:

Jeffrey Karloff and Julieanne Karloff 12082 Dumfries Avenue Council Bluffs, Iowa 51503

Please e-mail copies of the signed contracts, recorded easement, and a copy of the payment to kroegers@midwestrow.com to be included in the electronic file for audit purposes. If you have any questions, please contact us at 402-955-2900.

Sincerely,

Stacey Kroeger Acquisition Agent

Enclosures

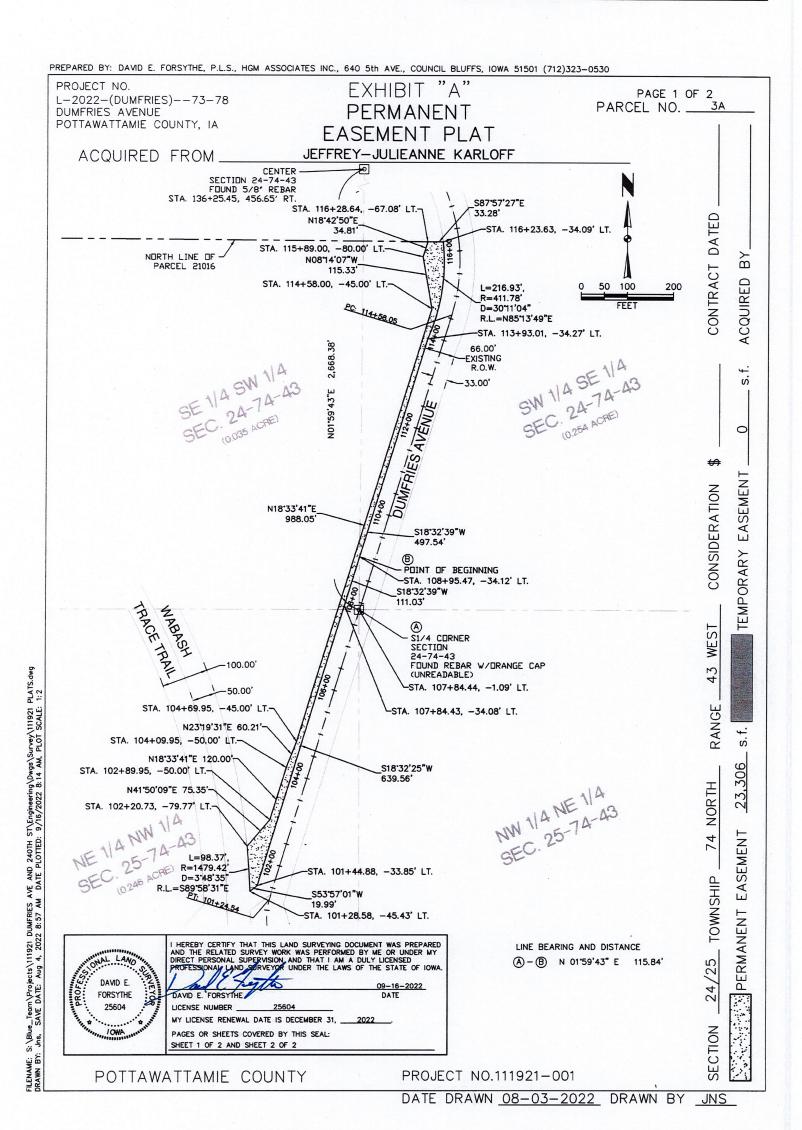
13425 "A" Street • Omaha, Nebraska 68144 • 402.955.2900 • Toll-Free: 866.955.2901

THIS AGREEMENT Made and entered into this 12 of December, A.D. 20 22,

THIS MOREEWIENT Wade and entered into this	01 000	mvel	, A.D. 20 000,	
By and between: <u>JEFFREY KARLOFF and JULIEANNE KARLOFF</u> , a married couple, as joint tenants with full rights of survivorship and not as tenants in common				
Address: 12082 Dumfries Avenue, Council Bluff	s. Iowa 51503			
party of the first part, and the Board of Superviso party of the second part.		ttawatta	mie County, Iowa,	
WITNESSETH:				
In consideration of <u>EIGHT THOUSAND</u> , <u>ONE HUNDRED EIGHTEEN and NO/100 DOLLARS (\$8,118.00)</u> receipt of which is hereby acknowledged, the party of the first part hereby agrees to furnish to the second party an easement for use as a public roadway, to the real estate situated in the County of Pottawattamie, State of Iowa, to-wit:				
In Section 24 and 25, Township	74 North, Rang	e 43 We	st	
As shown on plans for Project No. L-2022-(Dumfr as follows:	ies)(240 th)73-78	- Additi	onal Rights of Way	
See Attached Permanent Easement an	d Temporary Ea	sement	Exhibits	
It is hereby agreed that possession of the premises is the essence of this contract and that party of the second part may take immediate possession of the premises upon the signing of this contract for the purposes above set forth, and first party agrees to convey to second party for the consideration hereinafter named, on or before the day of				
Party of the second part agrees to purchase the above-described real estate or take easement thereto for road purposes and to pay therefore upon delivery of warranty deed, or easement, showing merchantable title.				
PERMANENT EASEMENT FOR ROADWAY Approximately 23,306 SF at \$0.3673094 pe		\$	6,420.00 ®	
TEMPORARY EASEMENT FOR CONSTRUCTION: Approximately $\underline{1,030}$ SF at $\underline{\$0.3673094}$ per SF x $10\% = \$$ 38.00		38.00 ®		
LANDSCAPING – move 4 trees and berms		\$	1,510.00	
ABSTRACT ALLOWANCE:		\$	150.00	
	TOTAL	\$	8,118.00	
Should the area taken for roadway be more or less than shown above, same is to be paid for at the agreed unit price. Any and all verbal agreements are merged in this written contract. Should the roadway as finally located require none of the real estate described, this contract becomes null and void.				
Party of the first part consents to the establishme claims for damages.	ent of the propose	ed road a	and relinquishes all	
Party of the First Part Ala Cett	Gullang	e A	(ara)	
JEFFREY KARLOFF	JULIEANNE K	ARLOF	F /	
Party of the Second Part: POTTAWATTAMIE COUNTY				
By: Chair	man			

RECORDER'S INDEX

PARCEL: 21016
ALIQUOT PART:
SE1/4 SW1/4 & SW1/4 SE1/4 (24)
NE1/4 NW1/4 (25)
SECTION: 24/25 /TOWNSHIP: T74N / RANGE: R43W
COUNTY: POTTAWATTAMIE
PROPRIETOR: JEFFREY-JULIEANNE KARLOFF
REQUESTED BY: POTTAWATTAMIE COUNTY
DATE OF FIELD SURVEY: 6-21-2022



PROJECT NO. L-2022-(DUMFRIES)--73-78 DUMFRIES AVENUE POTTAWATTAMIE COUNTY, IA

EXHIBIT "A" PERMANENT EASEMENT PLAT

PAGE 2 OF 2 PARCEL NO. <u>3A</u>

ACQUIRED FROM __

JEFFREY-JULIEANNE KARLOFF

LEGAL DESCRIPTION

A PARCEL OF LAND BEING A PORTION OF PARCEL 21016, SAID PARCEL 21016 BEING A PORTION OF THE SOUTHEAST QUARTER OF THE SOUTHWEST QUARTER (SE1/4 SW1/4), A PORTION OF THE SOUTHWEST QUARTER OF THE SOUTHEAST QUARTER (SW1/4 SE 1/4) IN SECTION 24 AND A PORTION OF THE NORTHEAST QUARTER OF THE NORTHWEST QUARTER (NE1/4 NW1/4) IN SECTION 25 ALL IN TOWNSHIP 74 NORTH, RANGE 43 WEST OF THE 5th PRINCIPAL MERIDIAN, POTTAWATTAMIE COUNTY, IOWA, BEING MORE FULLY DESCRIBED AS FOLLOWS:

COMMENCING AT THE SOUTH QUARTER (S1/4) CORNER OF SAID SECTION 24;

THENCE ON THE NORTH-SOUTH CENTERLINE LINE OF SAID SECTION 24, NORTH 01 DEGREE 59 MINUTES 43 SECONDS EAST, 115.84 FEET TO A POINT ON THE WESTERLY RIGHT-OF-WAY LINE OF DUMFRIES AVENUE, SAID POINT BEING AT STATION 108+95.47, 34.12 FEET LEFT, SAID POINT ALSO BEING THE POINT OF BEGINNING;

THENCE ON SAID WESTERLY RIGHT-OF-WAY LINE THE FOLLOWING THREE (3) COURSES:

- 1) SOUTH 18 DEGREES 32 MINUTES 39 SECONDS WEST, 111.03 FEET TO A POINT AT STATION 107+84.43, 34.08 FEET LEFT;
- 2) SOUTH 18 DEGREES 32 MINUTES 25 SECONDS WEST, 639.56 FEET TO A POINT AT STATION 101+44.88, 33.85 FEET LEFT;
- 3) SOUTH 53 DEGREES 57 MINUTES 01 SECOND WEST, 19.99 FEET TO A POINT ON THE EASTERLY RIGHT-OF-WAY LINE OF THE FORMER WABASH RAILROAD (NOW THE WABASH TRACE TRAIL), SAID POINT ALSO BEING AT STATION 101+28.58, 45.43 FEET LEFT, SAID POINT ALSO BEING ON A NON-TANGENT CURVE, CONCAVE WESTERLY TO WHICH POINT A RADIAL LINE BEARS SOUTH 89 DEGREES 58 MINUTES 31 SECONDS EAST, 1,479.42 FEET;

THENCE ON SAID EASTERLY RIGHT-OF-WAY LINE AND NORTHERLY ON SAID CURVE THROUGH A CENTRAL ANGLE OF 03 DEGREES 48 MINUTES 35 SECONDS, 98.37 FEET TO A POINT AT STATION 102+20.73, 79.77 FEET LEFT;

THENCE NORTH 41 DEGREES 50 MINUTES 09 SECONDS EAST, 75.35 FEET TO A POINT AT STATION 102+89.95, 50.00 FEET LEFT;

THENCE NORTH 18 DEGREES 33 MINUTES 41 SECONDS EAST, 120.00 FEET TO A POINT AT STATION 104+09.95, 50.00 FEET LEFT;

THENCE NORTH 23 DEGREES 19 MINUTES 31 SECONDS EAST, 60.21 FEET TO A POINT AT STATION 104+69.95, 45.00 FEET LEFT;

THENCE NORTH 18 DEGREES 33 MINUTES 41 SECONDS EAST, 988.05 FEET TO A POINT AT STATION 114+58.00, 45.00 FEET LEFT;

THENCE NORTH 08 DEGREES 14 MINUTES 07 SECONDS WEST, 115.33 FEET TO A POINT AT STATION 115+89.00, 80.00 FEET

THENCE NORTH 18 DEGREES 42 MINUTES 50 SECONDS EAST, 34.81 FEET TO A POINT AT STATION 116+28.64, 67.08 FEET LEFT, SAID POINT ALSO BEING ON THE NORTH LINE OF SAID PARCEL 21016;

THENCE ON SAID NORTH LINE, SOUTH 87 DEGREES 57 MINUTES 27 SECONDS EAST, 33.28 FEET TO A POINT AT STATION 116+23.63, 34.09 FEET LEFT, SAID POINT BEING ON SAID WESTERLY RIGHT-OF-WAY LINE, SAID POINT ALSO BEING ON A NON-TANGENT CURVE, CONCAVE WESTERLY TO WHICH POINT A RADIAL LINE BEARS NORTH 85 DEGREES 13 MINUTES 49 SECONDS EAST, 411.78 FEET;

THENCE ON SAID WESTERLY RIGHT-OF-WAY LINE THE FOLLOWING TWO (2) COURSES:

- 1) SOUTHERLY ON SAID CURVE THROUGH A CENTRAL ANGLE OF 30 DEGREES 11 MINUTES 04 SECONDS, 216.93 FEET TO A POINT AT STATION 113+93.01, 34.27 FEET LEFT;
- 2) SOUTH 18 DEGREES 32 MINUTES 39 SECONDS WEST, 497.54 FEET TO THE POINT OF BEGINNING.

SAID PARCEL CONTAINS AN AREA OF 23,306 s.f. (0.535 ACRE), MORE OR LESS.

STATION AND OFFSETS ARE BASED ON THE PROPOSED ROADWAY CENTERLINE NOT THE EXISTING PROPERTY LINES AS DEFINED BY A PLAT OF SURVEY RECORDED IN INSTRUMENT 2020-18335 IN THE POTTAWATTAMIE COUNTY RECORDER'S OFFICE.

AME: S. (BIUME_18UTH (FTO)BEUS (111921 DUMPRIES AVE AND ZAUTH ST (ETGINBERTING)UMGS (SULVBY)(111921 PLATS)COMP ALERY "The CAME" (ATTE: Ann. 4: 2002) B.E.Z. WAL DATE: BI DATES DE CAME (ATTE CAME OF ATTE CAME) OF CAME (ATTE

RECORDER'S INDEX

PARCEL: 21016

ALIQUOT PART: SW 1/4 SE 1/4

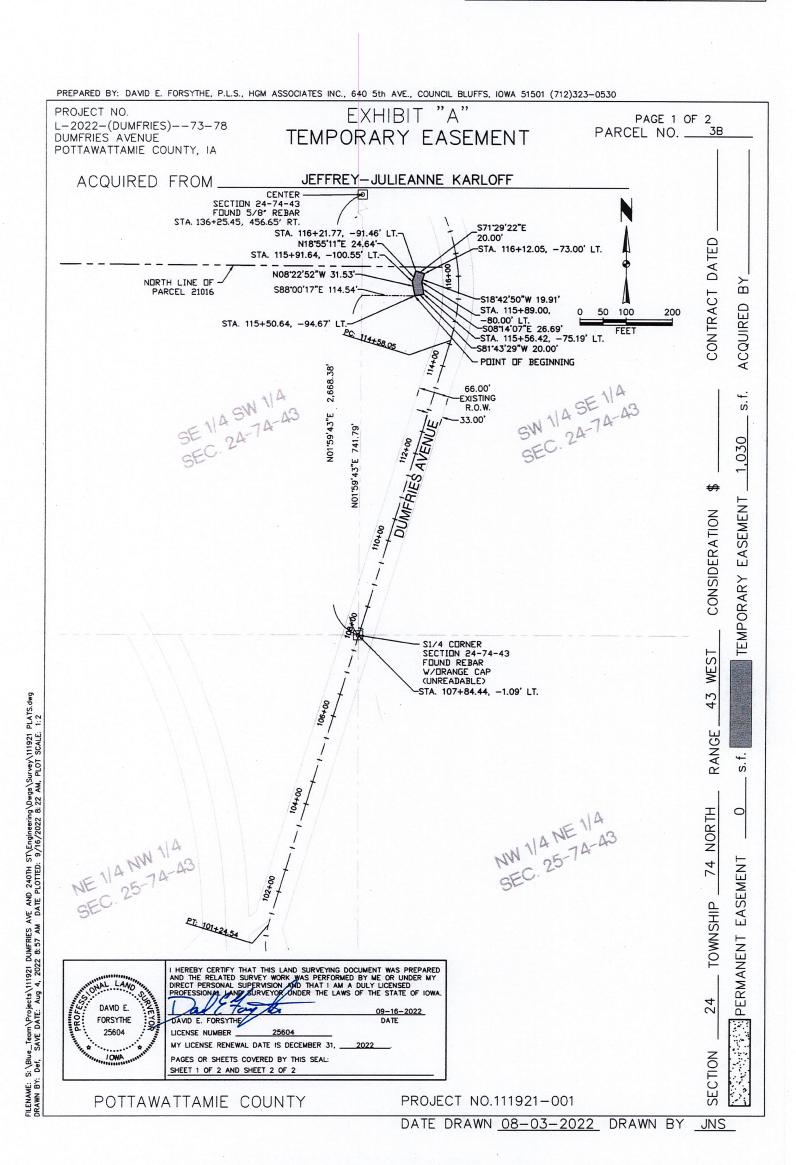
SECTION: 24 /TOWNSHIP: T74N / RANGE: R43W

COUNTY: POTTAWATTAMIE

PROPRIETOR: JEFFREY-JULIEANNE KARLOFF

REQUESTED BY: POTTAWATTAMIE COUNTY

DATE OF FIELD SURVEY: 6-22-2022



PROJECT NO. L-2022-(DUMFRIES)--73-78 DUMFRIES AVENUE POTTAWATTAMIE COUNTY, IA

EXHIBIT "A" TEMPORARY EASEMENT

PAGE 2 OF 2 PARCEL NO. 3B

ACQUIRED FROM_

JEFFREY-JULIEANNE KARLOFF

LEGAL DESCRIPTION

A PARCEL OF LAND BEING A PORTION OF PARCEL 21016, SAID PARCEL 21016 BEING A PORTION OF THE SOUTHWEST QUARTER OF THE SOUTHEAST QUARTER (SW1/4 SE1/4) SECTION 24, TOWNSHIP 74 NORTH, RANGE 43 WEST OF THE 5th PRINCIPAL MERIDIAN, POTTAWATTAMIE COUNTY, IOWA, BEING MORE FULLY DESCRIBED AS FOLLOWS:

COMMENCING AT THE SOUTH QUARTER CORNER OF SAID SECTION 24;

THENCE ON THE NORTH-SOUTH CENTERLINE OF SAID SECTION 24, NORTH 01 DEGREE 59 MINUTES 43 SECONDS EAST, 741.79 FEET;

THENCE SOUTH 88 DEGREES 00 MINUTES 17 SECONDS EAST, 114.54 FEET TO A POINT AT STATION 115+50.64, 94.67 FEET LEFT, SAID POINT ALSO BEING THE POINT OF BEGINNING;

THENCE NORTH 08 DEGREES 22 MINUTES 52 SECONDS WEST, 31.53 FEET TO A POINT AT STATION 115+91.64, 100.55 FEET LEFT:

THENCE NORTH 18 DEGREES 55 MINUTES 11 SECONDS EAST, 24.64 FEET TO A POINT AT STATION 116+21.77, 91.46 FEET LEFT:

THENCE SOUTH 71 DEGREES 29 MINUTES 22 SECONDS EAST, 20.00 FEET TO A POINT AT STATION 116+12.05, 73.00 FEET LEFT:

THENCE SOUTH 18 DEGREES 42 MINUTES 50 SECONDS WEST, 19.91 FEET TO A POINT AT STATION 115+89.00, 80.00 FEET LEFT;

THENCE SOUTH 08 DEGREES 14 MINUTES 07 SECONDS EAST, 26.69 FEET TO A POINT AT STATION 115+56.42, 75.19 FEET LEFT;

THENCE SOUTH 81 DEGREES 43 MINUTES 29 SECONDS WEST, 20.00 FEET TO THE POINT OF BEGINNING.

SAID PARCEL CONTAINS AN AREA OF 1,030 s.f. (0.024 ACRE), MORE OR LESS.

STATION AND OFFSETS ARE BASED ON THE PROPOSED ROADWAY CENTERLINE NOT THE EXISTING PROPERTY LINES AS DEFINED BY A PLAT OF SURVEY RECORDED IN INSTRUMENT 2020-18335 IN THE POTTAWATTAMIE COUNTY RECORDER'S OFFICE.

GONG LIBRURY PODECIS (LIDSCI DUMPRIES AVE AND CANTIN STREIGHBERING (UMGS (SULVRY) (LIDSCI PLATS) OWG 81; "SAYE DATE: Augra, 2022 8:57 AM DATE PLOTTED: 9/16/2022 8:33 AM, PLOT-SCALE: 3:2

Discussion and/or decision to approve and sign Contract to purchase additional Right of Way from CMRS, LLC in the amount of \$15,602.00.

<u>CONTRACT – PURCHASE AGREEMENT</u>

THIS AGREEMENT Made and entered into this 15° of 1	Decen	ber	, A.D. 20 22,
By and between: CMRS, LLC			
Address: <u>5329 Hardings Landing Road, Council Bluffs, Ior</u> party of the first part, and the Board of Supervisors, acting party of the second part.	wa 51501 for Pottav	wattar	nie County, Iowa,
WITNESSETH:			
In consideration of <u>FIFTEEN THOUSAND</u> , <u>SIX HUNDRE</u> (\$15,602.00) receipt of which is hereby acknowledged, the parfurnish to the second party an easement for use as a public roathe County of Pottawattamie, State of Iowa, to-wit:	ty of the	first pa	art hereby agrees to
In Section 19, Township 74 North, Ra	nge 42 W	est	
As shown on plans for Project No. L-2022-(Dumfries)(240 th)-as follows:	-73-78 - <i>P</i>	Additio	onal Rights of Way
See Attached Permanent Easement	Exhibits		
It is hereby agreed that possession of the premises is the essent the second part may take immediate possession of the premise for the purposes above set forth, and first party agrees to consideration hereinafter named, on or before the day or	es upon the convey	e signi to sec	ing of this contract ond party for the
Party of the second part agrees to purchase the above-describereto for road purposes and to pay therefore upon deliver showing merchantable title.			
PERMANENT EASEMENT FOR ROADWAY PURPOS Approximately 44,473 SF at \$0.3673094 per SF x 75%			12,252.00 ®
3-STRAND, ELECTRIC FENCE	\$		3,200.00
ABSTRACT ALLOWANCE:	<u>\$</u>		150.00
TOTAL	\$		15,602.00
Should the area taken for roadway be more or less than show the agreed unit price. Any and all verbal agreements are merg the roadway as finally located require none of the real estate null and void.	ed in this	writter	n contract. Should
Party of the first part consents to the establishment of the p claims for damages.	roposed r	oad ar	nd relinquishes all
Party of the First Part: CMRS, LLC			
Marilyn Heitman			
Party of the Second Part: POTTAWATTAMIE COUNTY			
By:, Chairman			

RECORDER'S INDEX

ALIQUOT PART: W1/2 SW 1/4

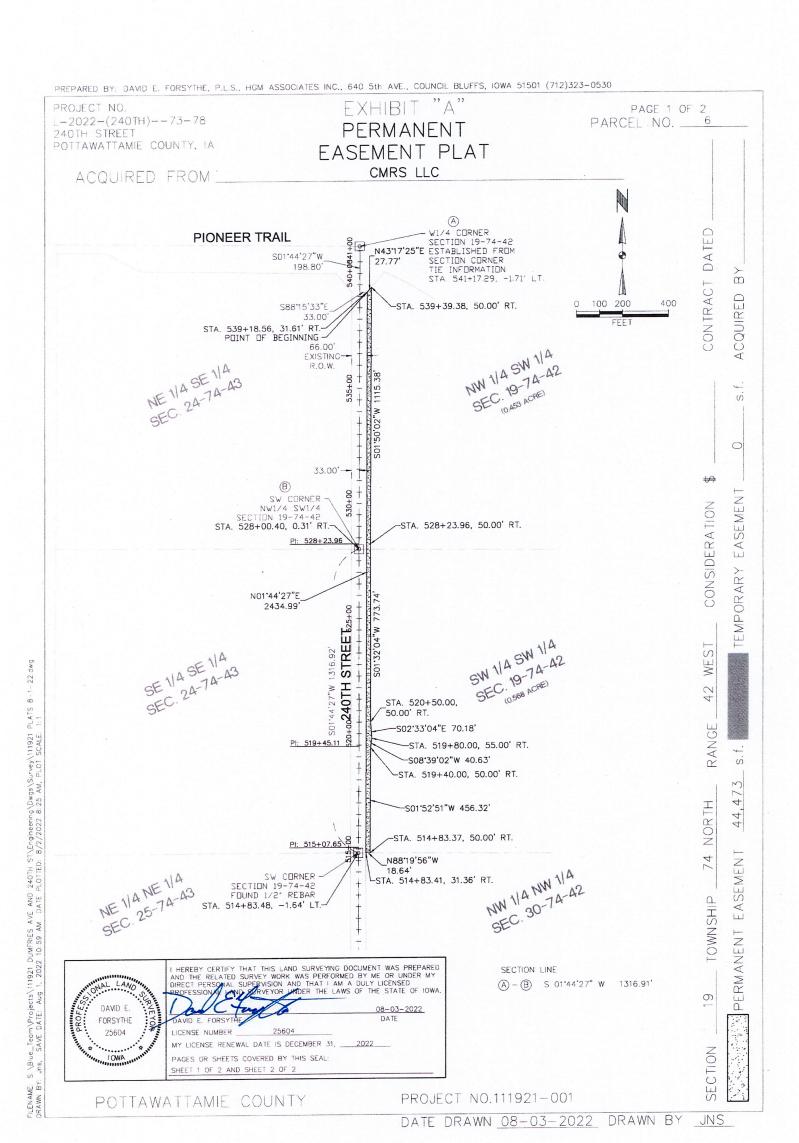
SECTION: 19 /TOWNSHIP: T74N / RANGE: R42W

COUNTY: POTTAWATTAMIE

PROPRIETOR: CMRS LLC

REQUESTED BY: POTTAWATTAMIE COUNTY

DATE OF FIELD SURVEY: 08-03-2022



PROJECT NO. L-2022-(240TH)--73-78 240TH STREET POTTAWATTAMIE COUNTY, IA

EXHIBIT "A" PERMANENT EASEMENT PLAT CMRS LLC

PAGE 2 OF 2 PARCEL NO. ___6

ACQUIRED FROM.

LEGAL DESCRIPTION

A PARCEL OF LAND BEING A PORTION OF THE WEST HALF OF THE SOUTHWEST QUARTER (W1/2 SW1/4) OF SECTION 19, TOWNSHIP 74 NORTH, RANGE 42 WEST OF THE 5th PRINCIPAL MERIDIAN, POTTAWATTAMIE COUNTY, IOWA, BEING MORE FULLY DESCRIBED AS FOLLOWS:

COMMENCING AT THE WEST QUARTER CORNER OF SAID SECTION 19;

THENCE ON THE WEST LINE OF SAID SECTION 19, SOUTH 01 DEGREE 44 MINUTES 27 SECONDS WEST, 198.80 FEET;

THENCE SOUTH 88 DEGREES 15 MINUTES 33 SECONDS EAST, 33.00 FEET TO A POINT AT STATION 539+18.56, 31.61 FEET RIGHT, SAID POINT ALSO BEING ON THE EASTERLY RIGHT-OF-WAY LINE OF 240TH STREET, SAID POINT ALSO BEING THE POINT OF BEGINNING;

THENCE ON SAID EASTERLY RIGHT-OF-WAY LINE, NORTH 43 DEGREES 17 MINUTES 25 SECONDS EAST, 27.77 FEET TO A POINT AT STATION 539+39.38, 50.00 FEET RIGHT;

THENCE SOUTH 01 DEGREE 50 MINUTES 02 SECONDS WEST, 1115.38 FEET TO A POINT AT STATION 528+23.96, 50.00 FEET RIGHT:

THENCE SOUTH 01 DEGREE 32 MINUTES 04 SECONDS WEST, 773.74 FEET TO A POINT AT STATION 520+50.00, 50.00 FEET RIGHT:

THENCE SOUTH 02 DEGREES 33 MINUTES 04 SECONDS EAST, 70.18 FEET TO A POINT AT STATION 519+80.00, 55.00 FEET RIGHT;

THENCE SOUTH 08 DEGREES 39 MINUTES 02 SECONDS WEST, 40.63 FEET TO A POINT AT STATION 519+40.00, 50.00 FEET RIGHT;

THENCE SOUTH 01 DEGREE 52 MINUTES 51 SECONDS WEST, 456.32 FEET TO A POINT AT STATION 514+83.37, 50.00 FEET RIGHT, SAID POINT ALSO BEING ON THE SOUTH LINE OF SAID SECTION 19;

THENCE ON SAID SOUTH LINE, NORTH 88 DEGREES 19 MINUTES 56 SECONDS WEST, 18.64 FEET TO A POINT ON SAID EASTERLY RIGHT-OF-WAY LINE, SAID POINT AT STATION 514+83.41, 31.36 FEET RIGHT;

THENCE ON SAID EASTERLY RIGHT-OF-WAY LINE, NORTH 01 DEGREES 44 MINUTES 27 SECONDS EAST, 2434.99 FEET TO THE POINT OF BEGINNING.

SAID PARCEL CONTAINS AN AREA OF 44,473 s.f. (1.021 ACRES), MORE OR LESS.

STATION AND OFFSETS ARE BASED ON THE PROPOSED ROADWAY CENTERLINE NOT THE EXISTING SECTION LINE.

FILENAME: S. \Blue_Team\Projects\111921 DUMFRIES AVE AND 240TH ST\Engineering\Dwgs\Surwey\111921 PLATS 8-1-22.dwg DRAWN BY: Jns. SAVE DATE: Aug 1, 2022 10:59 AM DATE: PLOTIED: 8/2/2022 8:26 AM, PLOT SCALE: 1:1

Discussion and/or decision to approve and sign Contract to purchase additional Right of Way from Brandt Land Company in the amount of \$11,936.00.



December 19, 2022

Pottawattamie County Engineer's Office c/o John Rasmussen, Pottawattamie County Engineer 223 South 6th Street, Council Bluffs, Iowa 51501

RE: Pottawattamie County

Project Dumfries and 240th Grading and Paving Project # L-2022-(Dumfries)(240th)--73-78

Tract #

Dear Mr. Rasmussen:

Enclosed are original, executed copies of the Contract – Purchase Agreement, Easement for Public Roadway, and Leasehold Interest Contracts for Tract 7, Brandt Land Company. The authorized representative of Pottawattamie County will need to sign both copies of the Contract and the Leasehold Interest Contracts. One signed original is to be kept by Pottawattamie County and placed in the completed file. The second original should be sent with payment to the property owner and to the tenant.

The Easement for Public Roadway needs to be recorded at the Pottawattamie County Register of Deeds' office. The original, recorded document should be kept in the completed file.

CHECK #1: Please send an original executed Contract, a copy of the recorded Deed, and a check in amount of \$11,936.00 made payable to:

Brandt Land Company c/o David and Beverly Brandt 11475 240th Street Council Bluffs, Iowa 51503

CHECK #2: Please send an original executed Leasehold Interest Contract and a check in amount of \$100.00 made payable to:

Kelby Vorthman 29252 Beechnut Road Treynor, Iowa 51575

13425 "A" Street • Omaha, Nebraska 68144 • 402.955.2900 • Toll-Free: 866.955.2901

Please e-mail copies of the signed contracts, recorded deed, and a copy of the payment to kroegers@midwestrow.com to be included in the electronic file for audit purposes. If you have any questions, please contact us at 402-955-2900.

Sincerely,

Stacey Kroeger Acquisition Agent

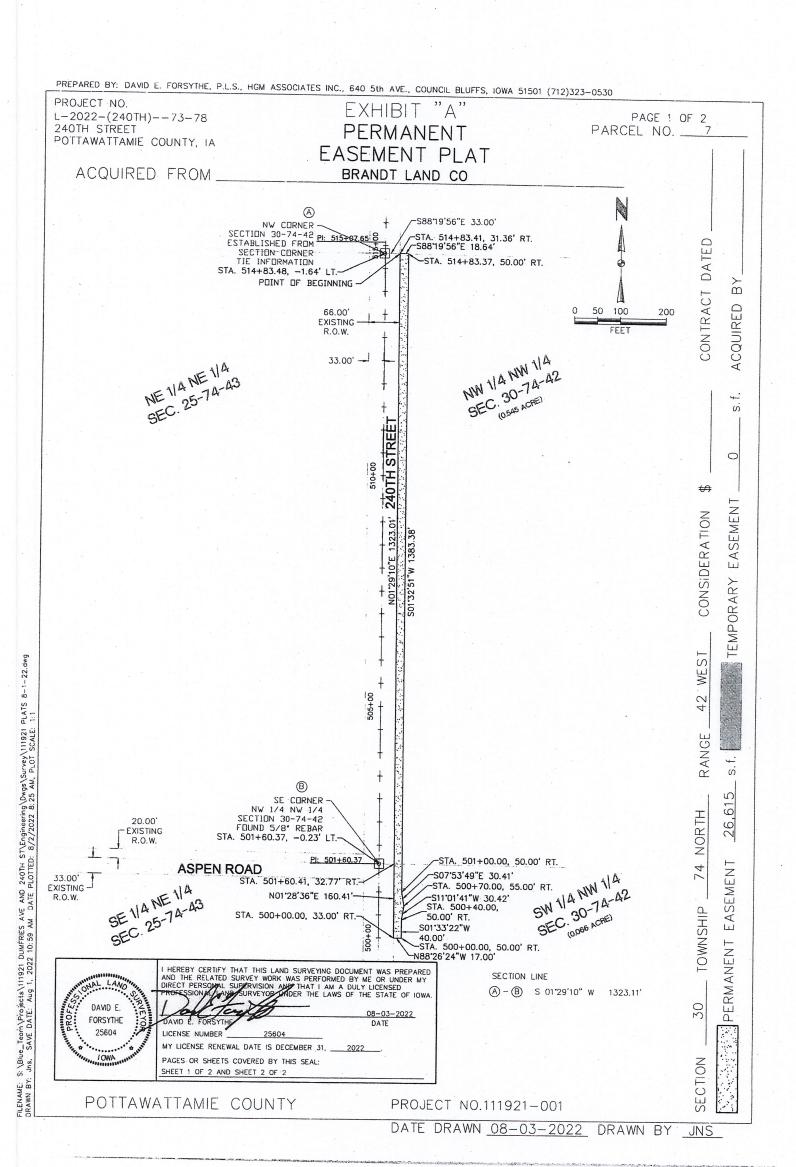
Enclosures

13425 "A" Street • Omaha, Nebraska 68144 • 402.955.2900 • Toll-Free: 866.955.2901

<u>CONTRACT – PURCHASE AGREEMENT</u>

THIS AGREEMENT Made and entered into this 12 of 0	emb	, A.D. 20 22 ,
By and between: BRANDT LAND COMPANY, a Corporation		
Address: 11475 240 th Street, Council Bluffs, Iowa 51503 party of the first part, and the Board of Supervisors, acting for P party of the second part.	ottawatt	amie County, Iowa,
WITNESSETH:		
In consideration of ELEVEN THOUSAND, NINE HUNDRED DOLLARS (\$11,936.00) receipt of which is hereby acknowledge hereby agrees to furnish to the second party an easement for use as estate situated in the County of Pottawattamie, State of Iowa, to-with the county of Pottawattamie, Iowa,	ed, the p	arty of the first part
In Section 30, Township 74 North, Range 4	2 West	
As shown on plans for Project No. L-2022-(Dumfries)(240 th)73-7 as follows:	8 - Addi	tional Rights of Way
See Attached Permanent Easement Exh	ibits	
It is hereby agreed that possession of the premises is the essence of the second part may take immediate possession of the premises up for the purposes above set forth, and first party agrees to conconsideration hereinafter named, on or before the day of	on the sig	gning of this contract econd party for the
Party of the second part agrees to purchase the above-described thereto for road purposes and to pay therefore upon delivery of showing merchantable title.		
PERMANENT EASEMENT FOR ROADWAY PURPOSES: Approximately $26,615$ SF at $$0.3099173$ per SF x 75% =	\$	6,186.00 ®
5-STRAND BARBED WIRE FENCING	\$	5,600.00
ABSTRACT ALLOWANCE:	\$	150.00
TOTAL	\$	11,936.00
Should the area taken for roadway be more or less than shown about the agreed unit price. Any and all verbal agreements are merged in the roadway as finally located require none of the real estate desirull and void.	this writ	ten contract. Should
Party of the first part consents to the establishment of the propo claims for damages.	sed road	and relinquishes all
Party of the First Part: BRANDT LAND COMPANY, a Corpora	tion	
licult		
David M. Brandt		
Party of the Second Part: POTTAWATTAMIE COUNTY		
By:, Chairman		

RECORDER'S INDEX
ALIQUOT PART: W 1/2 NW 1/4
SECTION: 30 /TOWNSHIP: T74N / RANGE: R42W
COUNTY: POTTAWATTAMIE
PROPRIETOR: BRANDT LAND CO
REQUESTED BY: POTTAWATTAMIE COUNTY
DATE OF FIELD SURVEY: 08-03-2022



PROJECT NO. L-2022-(240TH)--73-78 240TH STREET POTTAWATTAMIE COUNTY, IA

EXHIBIT "A" PERMANENT EASEMENT PLAT BRANDT LAND CO

PAGE 2 OF 2 PARCEL NO. ____7

ACQUIRED FROM

LEGAL DESCRIPTION

A PARCEL OF LAND BEING A PORTION OF THE WEST HALF OF THE NORTHWEST QUARTER (W1/2 NW 1/4) OF SECTION 30, TOWNSHIP 74 NORTH, RANGE 42 WEST OF THE 5th PRINCIPAL MERIDIAN, POTTAWATTAMIE COUNTY, IOWA, BEING MORE FULLY BEING MORE FULLY

COMMENCING AT THE NORTHWEST CORNER OF SAID SECTION 30;

THENCE ON THE NORTH LINE OF SAID SECTION 30, SOUTH 88 DEGREES 19 MINUTES 56 SECONDS EAST, 33.00 FEET TO A POINT AT STATION 514+83.41, 31.36 FEET RIGHT, SAID POINT ALSO BEING ON THE EASTERLY RIGHT-OF-WAY LINE OF 240TH STREET, SAID POINT ALSO BEING THE POINT OF BEGINNING;

THENCE CONTINUING ON SAID NORTH LINE, SOUTH 88 DEGREES 19 MINUTES 56 SECONDS EAST, 18.64 FEET TO A POINT AT STATION 514+83.37, 50.00 FEET RIGHT;

THENCE SOUTH 01 DEGREE 32 MINUTES 51 SECONDS WEST, 1383.38 FEET TO A POINT AT STATION 501+00.00, 50.00 FEET RIGHT;

THENCE SOUTH 07 DEGREES 53 MINUTES 49 SECONDS EAST, 30.41 FEET TO A POINT AT STATION 500+70.00, 55.00 FEET RIGHT;

THENCE SOUTH 11 DEGREES 01 MINUTE 41 SECONDS WEST, 30.42 FEET TO A POINT AT STATION 500+40.00, 50.00 FEET RIGHT;

THENCE SOUTH 01 DEGREE 33 MINUTES 22 SECONDS WEST, 40.00 FEET TO A POINT AT STATION 500+00.00, 50.00 FEET RIGHT;

THENCE NORTH 88 DEGREES 26 MINUTES 24 SECONDS WEST, 17.00 FEET TO A POINT AT STATION 500+00.00, 33.00 FEET RIGHT, SAID POINT ALSO BEING ON SAID EASTERLY RIGHT-OF-WAY LINE:

THENCE ON SAID EASTERLY RIGHT-OF-WAY LINE THE FOLLOWING TWO (2) COURSES:

- 1) NORTH 01 DEGREE 28 MINUTES 36 SECONDS EAST, 160.41 FEET TO A POINT AT STATION 501+60.41, 32.77 FEET RIGHT;
- 2) NORTH 01 DEGREE 29 MINUTES 10 SECONDS EAST, 1323.01 FEET TO THE POINT OF BEGINNING.

SAID PARCEL CONTAINS AN AREA OF 26,615 s.f. (0.611 ACRE), MORE OR LESS.

STATION AND OFFSETS ARE BASED ON THE PROPOSED ROADWAY CENTERLINE NOT THE EXISTING SECTION LINE.

IE: S. \Bue_Teom\Projects\111921 DUMFRIES AVE AND 240TH ST\Engineering\Dwgs\Suvey\111921 PLATS 8-1-22.0wg BY: \u00abr, SAVE DATE: Aug 1, 2022 10:59 &M \u00abr DATE: PLOTTED: 8/2/2022 8:26: \u00abr, PLOT SCALE. 111

John Rasmussen / County Engineer

Discussion and/or decision to approve and sign Leasehold Interest Contract to Kelby Vorthman in the amount of \$100.

LEASEHOLD INTEREST

Copies to:	Project Name:	Dumfries and 240th Gradin		l Paving
1. BUYER 2. LESSEE	Project Number: Tract Number:	L-2022-(Dumfries)(240 th)7	73-78	
THIS CONTRACT, made and enter by and between, KELBY VORTHMAN Address: 29 252 Beach mathematical between the LESSEE, and POI	red into this 12 d	ay of <u>December</u> New Jowa 5/5 UNTY, IOWA, hereinafter call	75	20 ⊋⊋_, e BUYER.
	LEASEHOLD INTE	KESI		
WITNESSETH: In consideration of relinquishes to the BUYER, all leasehold Brandt Land Company				
The property to which the LESSEE	hereby permanent l	y relinquishes interest is desc	ribed	in:
SEE ATTAC	HED PERMANENT	EASEMENT EXHIBIT		
It is understood that the easement a the construction of the project.	area(s) may be used	I for the temporary relocation	of utili	ties during
It is hereby agreed that possession and the BUYER may take immediate pos				is contract
It is further agreed that relinquishmeduring the period of construction and sha				
Relinquishment of leasehold interest to approx	26,615 S (0.611 acr		\$	100.00
Other Damages:	·		\$,
		TOTAL	\$	100.00

It is agreed and understood that the BUYER is hereby granted an immediate right of entry upon the premises described above.

Any fence constructed, reconstructed or moved by Owner/Tenant pursuant to this acquisition must be placed outside of the limits of BUYER property. It is expressly agreed that any fence erected along the new property line by Owner/Tenant will be owned by the property owner and will not be a "division fence" as that phrase is used under Nebraska law.

The above payments shall cover all damages caused by the establishment and construction of the above project except for LESSEE'S share of CROP DAMAGE, if any, which will be paid for in an amount based on the yield from the balance of the field less expenses of marketing and harvesting. CROP DAMAGE shall mean damage to such crops as are required to be planted annually and which were planted at the time of the signing of this contract and which are actually damaged due to construction of this project, but in no case shall damages be paid for more than one year's crop. The LESSEE agrees to make a reasonable attempt to harvest any crop so as to mitigate the crop damage.

This contract shall be binding on both parties from its inception, but should none of the above real estate be required, this contract shall terminate.

This contract may be executed in more than one copy, each copy of which, however, shall serve as an original for all purposes, but all copies shall constitute but one and the same contract.

[REMAINDER OF PAGE LEFT INTENTIONALLY BLANK]

THIS IS A LEGAL AND BINDING CONTRACT - READ IT.

The representative of the BUYER, in presenting this contract has given me a copy and explained all its provisions. A complete understanding and explanation have been given of the terminology, phrases, and statements contained in this contract. It is understood that no promises, verbal agreements or understanding, except as set forth in this contract, will be honored by the BUYER.

INDIVIDUAL ACKNOWLEDGMENT

LESSEE(S).
Welby Worthman
STATE OF I (ma)
) SS
COUNTY OF Pollanottamie
Dated this <u>la</u> day of <u>la cembre</u> , <u>20 22</u> , before me, a General Notary Public duly commissioned and qualified, personally came <u>Kelby Vorthman</u> to me known to be the identical person(s) whose name(s) affixed to the foregoing instrument as LESSEE(s) and acknowledged the same to be a voluntary act and deed.
WITNESS my hand and Notarial Seal the day and year above written.
(SEAL)
STACEY A KROEGER COMMISSION NUMBER 781766
My Commission Expires December 21, 202 3
BUYER: POTTAWATTAMIE COUNTY, IOWA
BY:
STATE OF <u>IOWA</u>)) SS
COUNTY OF POTTAWATTAMIE)
Dated this day of, 20, before me, a General Notary Public, duly
commissioned and qualified, personally came
to me known to be the identical person(s) whose name(s) affixed to the foregoing instrument as buyer(s) and acknowledged the same to be a voluntary act and deed.
WITNESS my hand and Notarial Seal the day and year last above written. (S E A L)
NOTARY DURI IC

RECORDER'S INDEX

ALIQUOT PART: W 1/2 NW 1/4

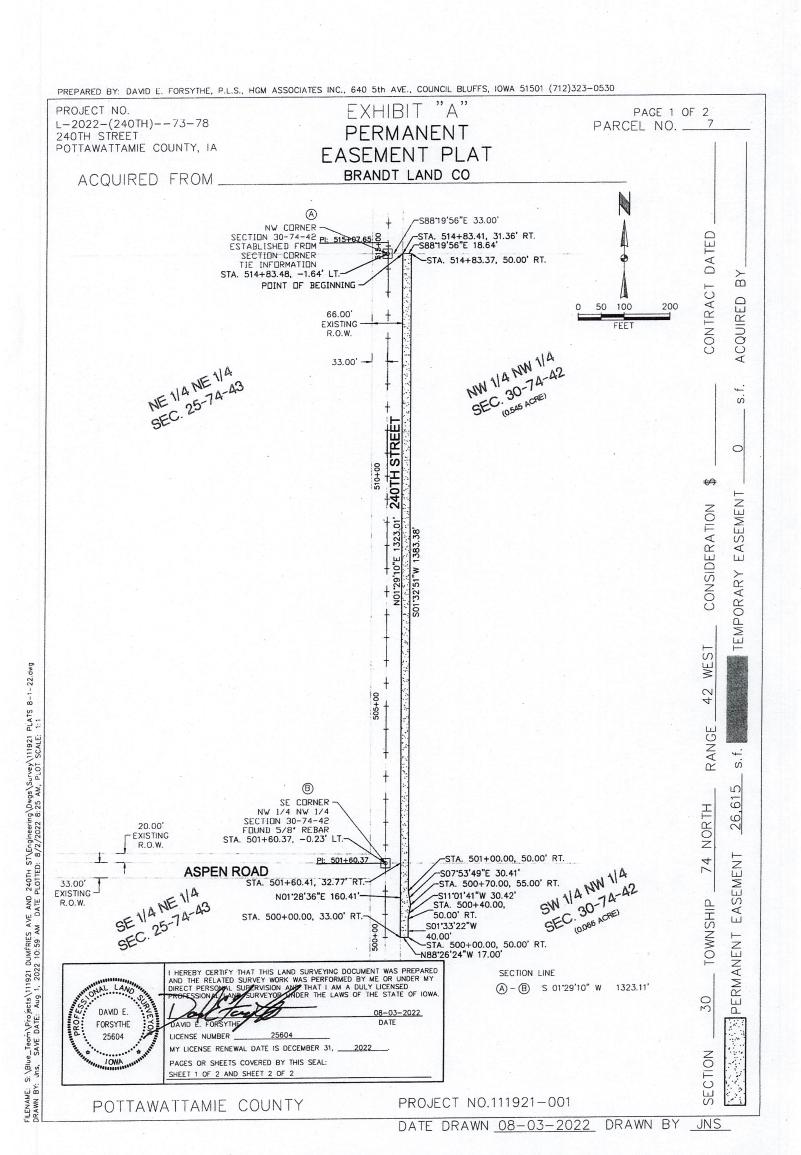
SECTION: 30 /TOWNSHIP: T74N / RANGE: R42W

COUNTY: POTTAWATTAMIE

PROPRIETOR: BRANDT LAND CO

REQUESTED BY: POTTAWATTAMIE COUNTY

DATE OF FIELD SURVEY: 08-03-2022



PROJECT NO. L-2022-(240TH)--73-78 240TH STREET POTTAWATTAMIE COUNTY, IA

EXHIBIT "A" PERMANENT EASEMENT PLAT BRANDT LAND CO

PAGE 2 OF 2 PARCEL NO. ____7

ACQUIRED FROM.

LEGAL DESCRIPTION

A PARCEL OF LAND BEING A PORTION OF THE WEST HALF OF THE NORTHWEST QUARTER (W1/2 NW 1/4) OF SECTION 30, TOWNSHIP 74 NORTH, RANGE 42 WEST OF THE 5th PRINCIPAL MERIDIAN, POTTAWATTAMIE COUNTY, IOWA, BEING MORE FULLY DESCRIBED AS FOLLOWS:

COMMENCING AT THE NORTHWEST CORNER OF SAID SECTION 30;

THENCE ON THE NORTH LINE OF SAID SECTION 30, SOUTH 88 DEGREES 19 MINUTES 56 SECONDS EAST, 33.00 FEET TO A POINT AT STATION 514+83.41, 31.36 FEET RIGHT, SAID POINT ALSO BEING ON THE EASTERLY RIGHT-OF-WAY LINE OF 240TH STREET, SAID POINT ALSO BEING THE POINT OF BEGINNING;

THENCE CONTINUING ON SAID NORTH LINE, SOUTH 88 DEGREES 19 MINUTES 56 SECONDS EAST, 18.64 FEET TO A POINT AT STATION 514+83.37, 50.00 FEET RIGHT;

THENCE SOUTH 01 DEGREE 32 MINUTES 51 SECONDS WEST, 1383.38 FEET TO A POINT AT STATION 501+00.00, 50.00 FEET RIGHT:

THENCE SOUTH 07 DEGREES 53 MINUTES 49 SECONDS EAST, 30.41 FEET TO A POINT AT STATION 500+70.00, 55.00 FEET RIGHT

THENCE SOUTH 11 DEGREES 01 MINUTE 41 SECONDS WEST, 30.42 FEET TO A POINT AT STATION 500+40.00, 50.00 FEET RIGHT;

THENCE SOUTH 01 DEGREE 33 MINUTES 22 SECONDS WEST, 40.00 FEET TO A POINT AT STATION 500+00.00, 50.00 FEET RIGHT;

THENCE NORTH 88 DEGREES 26 MINUTES 24 SECONDS WEST, 17.00 FEET TO A POINT AT STATION 500+00.00, 33.00 FEET RIGHT, SAID POINT ALSO BEING ON SAID EASTERLY RIGHT-OF-WAY LINE;

THENCE ON SAID EASTERLY RIGHT-OF-WAY LINE THE FOLLOWING TWO (2) COURSES:

- 1) NORTH 01 DEGREE 28 MINUTES 36 SECONDS EAST, 160.41 FEET TO A POINT AT STATION 501+60.41, 32.77 FEET RIGHT;
- 2) NORTH 01 DEGREE 29 MINUTES 10 SECONDS EAST, 1323.01 FEET TO THE POINT OF BEGINNING.

SAID PARCEL CONTAINS AN AREA OF 26,615 s.f. (0.611 ACRE), MORE OR LESS.

STATION AND OFFSETS ARE BASED ON THE PROPOSED ROADWAY CENTERLINE NOT THE EXISTING SECTION LINE.

E. S. \Blue_Team\Projects\111921 DUMFRIES AVE AND 240TH ST\Engineering\Dwgs\Survey\111921 PLATS 8-1-22.cwg BY: Jns, 'SAYE DATE: Aug 1; 2022 10:58 AM DATE: PLOTIED: 8/2/2022 8:26 AM, PLOT SCALE: 1:1

John Rasmussen / County Engineer

Discussion and/or decision to approve and sign Leasehold Interest Contract to Tom Heitman as a donation.

LEASEHOLD INTEREST

Copies to: 1. BUYER 2. LESSEE	Project Name: Project Number: Tract Number:	Dumfries and 240 th Gr L-2022-(Dumfries)(240 6	rading and Paving Dth)73-78
Address: 24318 Pioneer Tra	e and entered into this an ail, Council Bluffs, Iowa 515 E, and <u>POTTAWATTAMIE</u> Co	03	
	LEASEHOLD INTE	EREST	
WITNESSETH: In consi relinquishes to the BUYER, a CMRS, LLC	deration of the payment or pay	ments as specified below ands and any improvemen	, the LESSEE hereby nts thereon owned by
The property to which th	e LESSEE hereby permanen	tly relinquishes interest is	described in:
S	EE ATTACHED PERMANEN	T EASEMENT EXHIBIT	
It is understood that the the construction of the project	easement area(s) may be use t.	d for the temporary reloca	ition of utilities during
It is hereby agreed that and the BUYER may take imi	possession of the above-desormediate possession of the pre	cribed premises is the ess mises upon signing of this	ence of this contract contract.
It is further agreed that during the period of construct	relinquishment of LESSEE in ion and shall cease upon acce	terest to areas conveyed eptance of the project by the	temporarily shall be he BUYER.
Relinquishment of leasehold inter	est to approximately44,473(1.021 ac		nent \$ 100.00
		TO	TAL \$ 190.00

It is agreed and understood that the BUYER is hereby granted an immediate right of entry upon the premises described above.

Any fence constructed, reconstructed or moved by Owner/Tenant pursuant to this acquisition must be placed outside of the limits of BUYER property. It is expressly agreed that any fence erected along the new property line by Owner/Tenant will be owned by the property owner and will not be a "division fence" as that phrase is used under Nebraska law.

The above payments shall cover all damages caused by the establishment and construction of the above project except for LESSEE'S share of CROP DAMAGE, if any, which will be paid for in an amount based on the yield from the balance of the field less expenses of marketing and harvesting. CROP DAMAGE shall mean damage to such crops as are required to be planted annually and which were planted at the time of the signing of this contract and which are actually damaged due to construction of this project, but in no case shall damages be paid for more than one year's crop. The LESSEE agrees to make a reasonable attempt to harvest any crop so as to mitigate the crop damage.

This contract shall be binding on both parties from its inception, but should none of the above real estate be required, this contract shall terminate.

This contract may be executed in more than one copy, each copy of which, however, shall serve as an original for all purposes, but all copies shall constitute but one and the same contract.

[REMAINDER OF PAGE LEFT INTENTIONALLY BLANK]

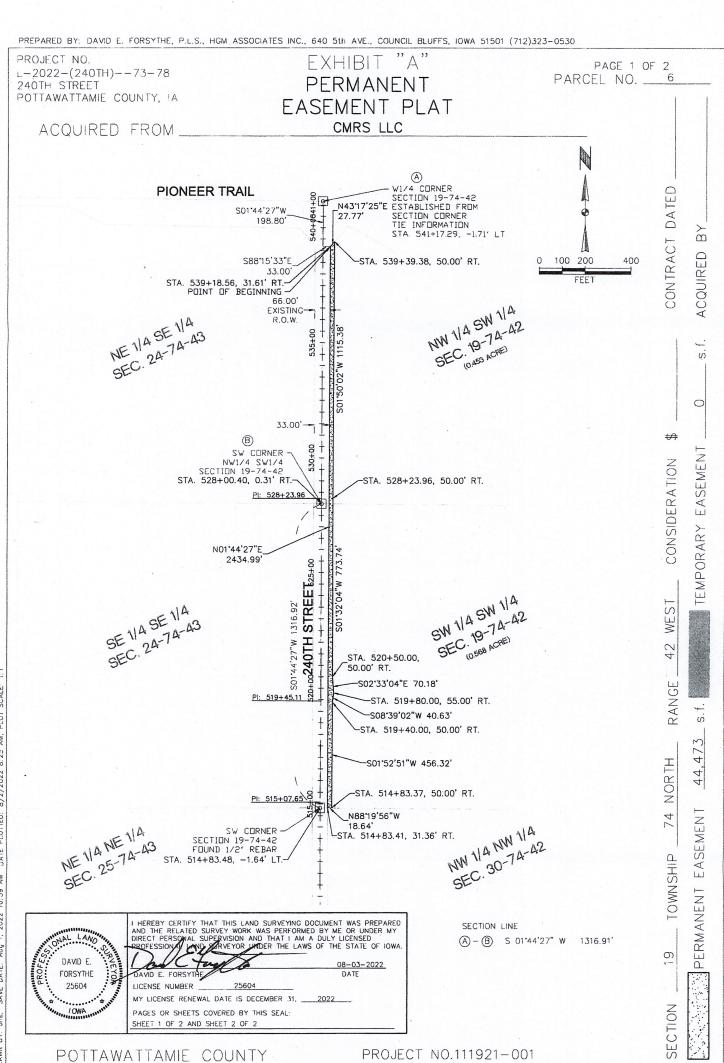
THIS IS A LEGAL AND BINDING CONTRACT - READ IT.

The representative of the BUYER, in presenting this contract has given me a copy and explained all its provisions. A complete understanding and explanation have been given of the terminology, phrases, and statements contained in this contract. It is understood that no promises, verbal agreements or understanding, except as set forth in this contract, will be honored by the BUYER.

INDIVIDUAL ACKNOWLEDGMENT LESSEE(S): STATE OF COUNTY OF _ day of 20 before me, a General Notary Public duly commissioned and qualified, personally came **TOM HEITMAN** to me known to be the identical person(s) whose name(s) affixed to the foregoing instrument as LESSEE(s) and acknowledged the same to be a voluntary act and deed. WITNESS my hand and Notarial Seal the day and year above written. (SEAL) **NOTARY PUBLIC BUYER: POTTAWATTAMIE COUNTY, IOWA** STATE OF **IOWA**)SS COUNTY OF POTTAWATTAMIE day of 20 _, before me, a General Notary Public, duly commissioned and qualified, personally came to me known to be the identical person(s) whose name(s) affixed to the foregoing instrument as buyer(s) and acknowledged the same to be a voluntary act and deed. WITNESS my hand and Notarial Seal the day and year last above written. (SEAL)

NOTARY PUBLIC

RECORDER'S INDEX
ALIQUOT PART: W1/2 SW 1/4
SECTION: 19 /TOWNSHIP: T74N / RANGE: R42W
COUNTY: POTTAWATTAMIE
PROPRIETOR: CMRS LLC
REQUESTED BY: POTTAWATTAMIE COUNTY
DATE OF FIELD SURVEY: 08-03-2022



PROJECT NO. L-2022-(240TH)--73-78 240TH STREET POTTAWATTAMIE COUNTY, IA

EXHIBIT "A" PERMANENT EASEMENT PLAT CMRS LLC

PAGE 2 OF 2 PARCEL NO. 6

ACQUIRED FROM.

LEGAL DESCRIPTION

A PARCEL OF LAND BEING A PORTION OF THE WEST HALF OF THE SOUTHWEST QUARTER (W1/2 SW1/4) OF SECTION 19, TOWNSHIP 74 NORTH, RANGE 42 WEST OF THE 5th PRINCIPAL MERIDIAN, POTTAWATTAMIE COUNTY, IOWA, BEING MORE FULLY DESCRIBED AS FOLLOWS:

COMMENCING AT THE WEST QUARTER CORNER OF SAID SECTION 19;

THENCE ON THE WEST LINE OF SAID SECTION 19, SOUTH 01 DEGREE 44 MINUTES 27 SECONDS WEST, 198.80 FEET;

THENCE SOUTH 88 DEGREES 15 MINUTES 33 SECONDS EAST, 33.00 FEET TO A POINT AT STATION 539+18.56, 31.61 FEET RIGHT, SAID POINT ALSO BEING ON THE EASTERLY RIGHT-OF-WAY LINE OF 240TH STREET, SAID POINT ALSO BEING THE POINT OF BEGINNING:

THENCE ON SAID EASTERLY RIGHT-OF-WAY LINE, NORTH 43 DEGREES 17 MINUTES 25 SECONDS EAST, 27.77 FEET TO A POINT AT STATION 539+39.38, 50.00 FEET RIGHT;

THENCE SOUTH 01 DEGREE 50 MINUTES 02 SECONDS WEST, 1115.38 FEET TO A POINT AT STATION 528+23.96, 50.00 FEET RIGHT;

THENCE SOUTH 01 DEGREE 32 MINUTES 04 SECONDS WEST, 773.74 FEET TO A POINT AT STATION 520+50.00, 50.00 FEET RIGHT;

THENCE SOUTH 02 DEGREES 33 MINUTES 04 SECONDS EAST, 70.18 FEET TO A POINT AT STATION 519+80.00, 55.00 FEET RIGHT;

THENCE SOUTH 08 DEGREES 39 MINUTES 02 SECONDS WEST, 40.63 FEET TO A POINT AT STATION 519+40.00, 50.00 FEET RIGHT;

THENCE SOUTH 01 DEGREE 52 MINUTES 51 SECONDS WEST, 456.32 FEET TO A POINT AT STATION 514+83.37, 50.00 FEET RIGHT, SAID POINT ALSO BEING ON THE SOUTH LINE OF SAID SECTION 19;

THENCE ON SAID SOUTH LINE, NORTH 88 DEGREES 19 MINUTES 56 SECONDS WEST, 18.64 FEET TO A POINT ON SAID EASTERLY RIGHT-OF-WAY LINE, SAID POINT AT STATION 514+83.41, 31.36 FEET RIGHT;

THENCE ON SAID EASTERLY RIGHT-OF-WAY LINE, NORTH 01 DEGREES 44 MINUTES 27 SECONDS EAST, 2434.99 FEET TO THE POINT OF BEGINNING.

SAID PARCEL CONTAINS AN AREA OF 44,473 s.f. (1.021 ACRES), MORE OR LESS.

STATION AND OFFSETS ARE BASED ON THE PROPOSED ROADWAY CENTERLINE NOT THE EXISTING SECTION LINE.

FILENAME: S.\Bue_Teom\Projects\111921 DUMFRIES AVE AND 240TH ST\Engineering\Dwgs\Survey\111921 PLATS 8-1-22.dwg DRAWN BY: Jns. SAVE DATE: Aug 1, 2022 10:59' AM DATE: PLOTIED: 8/2/2022 8:26' AM, PLOT SCALE: 1:1

Other Business

Adopt Robert's Rules of Order

Establish Policy on Board Sessions.

Discussion and/or decision to approve and authorize Board to sign Resolution No. 01-2023 entitled: Resolution pertaining to the payment of County bills.

RESOLUTION NO. 01-2023

BE IT RESOLVED, by the Board of Supervisors of Pottawattamie County, Iowa, that the Auditor be, and is hereby authorized and directed to issue warrants in payment of claims before audit, and when the Board is not in session for the following purposes:

FIRST:

For salaries where such compensation shall have been previously fixed by the Board of Supervisors. When services of an employee are terminated upon certification of the officer under which such compensation has been earned.

SECOND:

For transportation of persons transferred at the County's expense to various State Institutions, when such expenses have been previously authorized and ordered by the court or direction of the Department of Human Services, and to include transients for Pottawattamie County Human Services.

THIRD:

For Clerk of Court's certified bills for payment of Grand Jury.

FOURTH:

For benefits for salaries on County payroll, where benefit rates have been previously fixed by the Board of Supervisors.

Dated this 3rd Day of January, 2023.

ROLL CALL VOTE ABSENT **ABSTAIN** AYE NAY 0 0 0 0 Brain Shea 0 0 0 \circ Tim Wichman 0 0 0 \circ Scott Belt 0 0 0 0 Susan Miller 0 0 0 0 Jeff Jorgensen ATTEST:

Melvyn Houser, County Auditor

Discussion and/or decision to approve and authorize Board to sign Resolution No. 02-2023 entitled: Resolution authorizing the Auditor to destroy county vouchers on or before January 1, 2013.

RESOLUTION NO. 02-2023

WHEREAS, the Pottawattamie County Auditor has on file county vouchers and canceled county warrants, which have been on file on or before January 1, 2013; and

WHEREAS, Code of Iowa, Section 331.323(e), requires the Board of Supervisors to authorize the Auditor to destroy county vouchers and canceled county warrants, which have been on file for more than ten years.

NOW, THEREFORE BE IT RESOLVED, that the Board of Supervisors, Pottawattamie County, Iowa, authorizes the Auditor to destroy county vouchers and canceled county warrants dated before January 1, 2013.

Dated this 3rd Day of January, 2023.

ROLL CALL VOTE

	AYE	NAY	ABSTAIN	ABSENT
Brian Shea	0	0	0	0
Tim Wichman	0	0	Ο	0
Scott Belt	0	0	0	0
Susan Miller	0	Ο	0	0
Jeff Jorgensen	0	Ο	0	0
ATTEST: Melvyn Houser, Cou	nty Auditor			

Discussion and/or decision to approve and authorize Board to sign Resolution No. 03-2023 entitled: Resolution approval of Deputy Appointments.

RESOLUTION NO. 03-2023

RESOLUTION APPOINTING DEPUTIES

WHEREAS, the Code of Iowa, Chapter 331.903, states that the auditor, treasurer, recorder, sheriff and county attorney may each appoint, with approval of the board, one or more deputies, assistants, or clerks for whose acts the principal officer is responsible, and

WHEREAS, the number of deputies, assistants, and clerks for each office shall be determined by the board and the number and approval of each appointment shall be adopted by a resolution recorded in the minutes of the board, and

WHEREAS, each deputy officer, assistant and clerk shall perform the duties assigned by the principal officer making the appointment and during the absence or disability of the principal officer, the first deputy shall perform the duties of the principal officer.

NOW THEREFORE BE IT RESOLVED, that the Pottawattamie County Board of Supervisors hereby approves the following deputy appointments:

Attorney Auditor	Jon Jacobmeier, Chief Deputy Kristin M. Everett, First Deputy Linda Swolley, First Deputy, Real Estate
	Kristy Hassay, Second Deputy, Real Estate
Recorder	Lynn Herrington, First Deputy
Sheriff	Jeff Theulen, Chief Deputy
Treasurer	Jamie Smothers, First Deputy
	Heather Ausdemore, First Deputy

Dated this 3rd Day of January, 2023.

Jeff Jorgensen

ABSTAIN **ABSENT** AYE NAY 0 0 0 Ο Brian Shea 0 Ο 0 0 Tim Wichman 0 0 Scott Belt 0 0 0 0 Susan Miller 0 0 0 0

ROLL CALL VOTE

ATTEST: Melvyn Houser, County Auditor

Discussion and/or decision to approve and authorize Board to sign Resolution No. 04-2023 entitled: Resolution pertaining to the taxable value of the lengths of mileage of the several railroad, and express companies in Pottawattamie County.

RESOLUTION NO. 04-2023

BE IT RESOLVED, by the Board of Supervisors of Pottawattamie County, Iowa, that it is hereby ordered that the lengths of the mileage of the several railroad, and express companies in Pottawattamie County, and the taxable value thereof, as fixed by the Department of Revenue, within the several towns, townships, and school districts of Pottawattamie County be fixed according to schedule and the County Auditor is hereby ordered to publish and spread the same upon the taxes levied for said County for the Fiscal Year 2023-2024.

RECAPITULATION

\$ 80,214,174.97 \$ 84,796,613.30

RAILROADS

Melvyn Houser, County Auditor

PIPELINE

TOTAL FOR CO		\$ 165,010,	788.27			
Dated this 3rd Day of Januar	Dated this 3rd Day of January, 2023.					
		ROLL CALL VOTE				
	AYE	NAY	ABSTAIN	ABSENT		
Brian Shea	0	0	0	0		
Tim Wichman	0	0	0	0		
Scott Belt	0	0	0	0		
Susan Miller	0	0	0	0		
Jeff Jorgensen	0	0	0	Ο		
ATTEST:						

Discussion and/or decision to approve and authorize Board to sign Resolution No. 05-2023 entitled: Construction Evaluation Resolution relating to the construction of a confinement feeding operation.

RESOLUTION NO. 05-2023

CONSTRUCTION EVALUATION RESOLUTION

WHEREAS, Iowa Code Section 459.304(3), sets out the procedure if a Board of Supervisors wishes to adopt a "Construction Evaluation Resolution" relating to the construction of a confinement feeding operation structure; and

WHEREAS, only counties that have adopted a construction evaluation resolution can submit to the Department of Natural Resources (DNR) an adopted recommendation to approve or disapprove a construction permit application regarding a proposed confinement feeding operation structure; and

WHEREAS, only counties that have adopted a construction evaluation resolution and submitted an adopted recommendation may contest the DNR's decision regarding a specific application; and

WHEREAS, by adopting a construction evaluation resolution the Board of Supervisors agrees to evaluate every construction permit application for a proposed confinement feeding operation structure received by the Board of Supervisors between February 1, 2023, and January 31, 2024, and submit an adopted recommendation regarding that application to the DNR; and

WHEREAS, the Board of Supervisors must conduct an evaluation of every construction permit application using the master matrix as provided in Iowa Code Section 459.305, but the Board's recommendation to the DNR may be based on the final score on the master matrix or may be based on reasons other than the final score on the master matrix:

NOW, THEREFORE, BE IT RESOLVED BY THE BOARD OF SUPERVISORS OF POTTAWATTAMIE COUNTY, IOWA that the Board of Supervisors hereby adopts this construction evaluation resolution pursuant to Iowa Code Section 459.304(3).

Dated this 3rd day of January, 2023.

		ROLL	CALL VO	TE
	AYE	NAY	ABSTAIN	ABSENT
Brian Shea	0	0	0	0
Tim Wichman	0	0	0	0
Scott Belt	0	0	0	0
Susan Miller	0	0	0	0
Jeff Jorgensen	0	0	0	0
ATTEST: Melyyn Houser, County Audit	or			

Approval of Official Newspapers for Pottawattamie County for 2023.

THE HERALD

P.O. Box 556 Oakland, Iowa 51560-0556

Donald L. Nielson Owner & Publisher Since 1974 164 S. Elm Street P.O. Box 308 Avoca, IA 51521

December 16, 2022

Pottawattamie County Board of Supervisors 227 South 6th Street Council Bluffs, IA 51501-0649

Board of Supervisors:

I hereby formally request that the Herald be designated as an official county legal newspaper in Pottawattamie County for the 2023 calendar year and that we be eligible to print publications and such other legal notices of county importance.

The Herald has been designated as a county legal newspaper for many years, as our records show, and we hope that this designation will be granted again.

Please advise as to the date you'll need our subscription list, in the event that a contest exists.

Your consideration in granting the Herald county newspapers status will be greatly appreciated.

Sincerely,

Donald L. Nielson

Publisher

DONALD L. NIELSON OWNER & PUBLISHER SINCE 1974 OFFICE: 712-343-2154
FAX: 712-343-2262
CELLULAR: 402-250-5002

164 S. ELM STREET BOX 308 AVOCA, IOWA 51521

December 16, 2022

Pottawattamie County Board of Supervisors 227 South 6th Street Council Bluffs, IA 51501-0649

Board of Supervisors:

I hereby formally request that the Avoca Journal Herald be designated as an official county legal newspaper in Pottawattamie County for the 2023 calendar year and that we be eligible to print publications and such other legal notices of county importance.

The Avoca Journal-Herald has been designated as a county legal newspaper for many years, as our records show, and we hope that this designation will be granted again.

Please advise as to the date you'll need our subscription list, in the event that a contest exists.

Your consideration in granting the Avoca Journal-Herald county newspapers status will be greatly appreciated.

Sincerely,

Donald L. Nielson

Publisher

Discussion and/or decision on Legal Holidays for 2023.

2023 Legal Holidays

	Date	Observed
New Year's Day	January 1, 2023	January 2, 2023
Martin Luther King Day	January 16, 2023	January 16, 2023
Presidents Day	February 20, 2023	February 20, 2023
Memorial Day	May 29, 2023	May 29, 2023
Independence Day	July 4, 2023	July 4, 2023
Labor Day	September 4, 2023	September 4,2023
Veteran's Day	November 11, 2023	November 10, 2023
Thanksgiving Day	November 23, 2023	November 23, 2023
Day After Thanksgiving (Lieu of Lincoln's Birthday)	November 24, 2023	November 24, 2023
Christmas Day	December 25, 2023	December 25, 2023
New Year's Day 2024	January 1, 2024	January 1, 2024

Approval of Federal Standard Mileage Rate for 2023.

News Essentials

What's Hot

News Releases

IRS - The Basics

IRS Guidance

Media Contacts

Facts & Figures

Around The Nation

e-News Subscriptions

The Newsroom Topics

Multimedia Center

Noticias en Español

Radio PSAs

Tax Scams

The Tax Gap

Fact Sheets

IRS Tax Tips

Armed Forces

Latest News Home

IRS Resources

Contact My Local Office

Filing Options

Issue Number: IR-2022-234

Inside This Issue

IRS issues standard mileage rates for 2023; business use increases 3 cents per mile

WASHINGTON — The Internal Revenue Service today issued the 2023 optional standard mileage rates used to calculate the deductible costs of operating an automobile for business, charitable, medical or moving purposes.

Beginning on Jan. 1, 2023, the standard mileage rates for the use of a car (also vans, pickups or panel trucks) will be:

- 5 cents per mile driven for business use, up 3 cents from the midyear increase setting the rate for the second half of 2022.
- 22 cents per mile driven for medical or moving purposes for qualified active-duty members of the Armed Forces, consistent with the increased midyear rate set for the second half of 2022.
- 14 cents per mile driven in service of charitable organizations; the rate is set by statute and remains unchanged from 2022.

These rates apply to electric and hybrid-electric automobiles, as well as gasoline and diesel-powered vehicles.

The standard mileage rate for business use is based on an annual study of the fixed and variable costs of operating an automobile. The rate for medical and moving purposes is based on the variable costs.

It is important to note that under the Tax Cuts and Jobs Act, taxpayers cannot claim a miscellaneous itemized deduction for unreimbursed employee travel expenses. Taxpayers also cannot claim a deduction for moving expenses, unless they are members of the Armed Forces on active duty moving under orders to a permanent change of station. For more details see Moving Expenses for Members of the Armed Forces.

Taxpayers always have the option of calculating the actual costs of using their vehicle rather than using the standard mileage rates.

Taxpayers can use the standard mileage rate but generally must opt to use it in the first year the car is available for business use. Then, in later years, they can choose either the standard mileage rate or actual expenses. Leased vehicles must use the standard mileage rate method for the entire lease period (including renewals) if the standard mileage rate is chosen.

Notice 2023-03 contains the optional 2023 standard mileage rates, as well as the maximum automobile cost used to calculate the allowance under a fixed and variable rate (FAVR) plan. In addition, the notice provides the maximum fair market value of employer-provided automobiles first made available to employees for personal use in calendar year 2023 for which

Discussion and/or decision of appointment to Southwest Iowa Region Mental Health & Disability Services Board for 2023.

Discussion and/or decision of appointment to the Fourth Judicial District Department of Correctional Services Board of Directors for 2023.

Discussion and/or decision of appointment of representatives to the IGHCP Board for 2023.

Discussion and/or decision of appointment of MAPA representative for 2023.

Discussion and/or decision on monthly stipend amount for Elected Official's mobile cellular usage for 2023.

Jana Lemrick/Director, Human Resources

Discussion and/or decision to approve appointment of Jana Lemrick as Title VI Coordinator.

Melvyn Houser/Auditor

Discussion and/or decision on Precinct Election Official compensation.



Discussion and review of Board Members' assignment to 2023 Representative Appointments.

2023 Representative Appointments				
Agency	Meeting Dates / Location	Contact Info	2023 Primary	2023 Alternate
Advance SW Iowa Corporation	Day / Time:4th Friday @ 9:30AM (No meetings Jul &Nov)	Paula Hazlewood – 712-256-5636		
	Location: CB Library (unless noted)	phazlewood@selectgreateromaha.com		
Council Bluffs Airport Authority	Day / Time: 3 rd Wednesday @ 4:00PM	Andy Biller		
	Location: 16801 McCandless Ln, Ste 2, Council Bluffs	andybiller@cbairport.com		
Conservation Board	Day / Time: 2 nd Tuesday @ 6:00PM	Kim Wickersham – 712-328-5638 Kimberly.wickersham@pottcounty-		
Conservation Board	Location: TBD	ia.gov		
E911 Board	Day / Time: Quarterly (TBD)	Bob Andersen -712-3285739		
E911 BOald	Location: 7:00PM, BOS Hearing Room	Robert.andersn@pottcounty-ia.gov		
East Pott Soil & Water	Day / Time: 3 rd Tuesday @ 8:00AM	Becky Lockwood – 712-482-6408		
Conservation	Location: 321 Oakland Ave, Oakland	becky.lockwood@ia.nacdnet.net		
EMA Board	Day / Time: TBD (Will Contact)	Doug Reed – 712-328-5777		
EMA Board	Location: TBD (Will Contact)	dreed@pcema-ia.org		
	Day / Time: 4 th Wednesday of January, April, June			
Fourth Judicial District	September	Jen Foltz – 712-396-2203 Jen.foltz@iowa.gov		
	Location: 801 S 10 th Street, Council Bluffs	<u></u>		
	Day / Time: 1/24 noon, 3/28 noon, 6/27 5:30 PM, 9/26	Adiaballa Masilila Fasala		
Golden Hills RC&D	noon	Michelle Wodtke Franks - michelle@goldenhillsrcd.org		
	Location: Oakland office or zoom			
	Day / Time: Quarterly (TBD) March 18, First Friday June,	John Thomas		
Hungry Canyons	September, December 10 A.M.	john@goldenhillsrcd.org		
	Location: TBD			
Loess Hills Alliance Board	Day / Time: First Wednesday 10 A.M.	Jeannette Riesberg		
Locas Tillia Alliance Board	Location:	mccbsec@mononacounty.org		
	Board of Directors: Last Thursday @ 1:30PM			
MAPA	Finance Committee: 3 rd Wednesday @ 8:30AM			
	Location: 2222 Cuming St, Omaha			
	Day / Time: 2/7, 2/28, 3/28, 6/27, 7/25, 8/29, 9/26 &			
MH&DS – DHS- GA	11/28 @ 1:00PM			
	Location: Oakland Community Center			
*PACE	Day / Time: 4 th Wednesday @ 3:30	Danna Kehm – 712-890-5602		
	Location: 1001 S 6 th St, CB	danna@paceartsiowa.org		
712 Initiative	Day / Time: 4 th Thursday @ 7:30AM (5 th March & 3 rd for	Sheryl Garst – 712-396-2464		
	November & December)	sgarst@the712initiative.org		
	Location: 1228 S Main St, CB			
Pott County Trails Board	Day / Time: 4 th Tuesday @ 5:30 PM	Charter@councilbluffs-ia.gov		
	Location: CB Library	Cole.epley@gmail.com		

	Planning Committee: 4 th Wednesday every other month @ 1PM		
Promise Partners	Locations: Charles E. Lakin Campus – Red Cross Bldg, CB	Scott Root – 712-256-9920	
	Governance Board: 4th Wednesday @ 1:00PM	operations@promisepartners.org	
	Locations: Charles E. Lakin Campus – Red Cross Bldg, CB		
SW Iowa Juvenile Services	Day / Time: 3 rd Wednesday @12:00PM	Don Uhlig – 4893	
3vv 10vva Javernie Services	Location: Quaker Steak & Lube, CB	don.uhlig@pottcounty-ia.gov	
SWIPCO / SWITA	Day / Time: 4 th Thursday @ 1:30 PM (September chosen by board) November & December is picked in	Tammy DeBord – 712-243-4196	
	October	tamy.debord@swipco.org	
	Location: 1501 SW 7 th St, Atlantic		
Veteran Affairs	Day / Time: 2 nd Monday @ 3:00 PM	- 712-328-3046	
	Location: 623 6 th Ave, CB	@pottcounty-ia.gov	
Board of Health	Day / Time: Second Friday @ 7:30AM	Camber Reed – 1133	
200.000.0000000	Location: BOS Hearing Room	Camber.reed@pottcounty-ia.gov	
West Central Community Action	Day / Time: 3 rd Tuesday @ 7:15PM		
	Location: 1408 Hwy 44, Harlan		
*West Pott Soil & Water	Day / Time: 2 nd Tuesday @ 5:00PM	Brooke Bauer – 712-328-2489	
Conservation	Location: 305 McKenzie Ave	brooke.bauer@ia.nacdnet.net	
WIDA	Day / Time:	Erica Carley – 712-482-3029	
W.D.Y.	Location: 1911 N LaVista Heights Rd, Avoca	ericaforwida@gmail.com	
Workforce Investment Board	Day / Time:		
Workforce investment Board	Location: IWCC Looft Hall		
Pott County Quarterly Dept Head	Day / Time: 2 nd Week (Jan, April, July, Oct)		
Total Country Quarterly Dept Fiedd	Location: BOS Hearing Room		
Pott County Ops/Policy	Day / Time: 1 st Tuesday @ 1:30PM		
Committee	Location: BOS Hearing Room		
Pott County Wellness Committee	Day / Time: Quarter;y 1 st Thursday @ 1:30PM		
Tott County Weilliess Committee	Location: BOS Hearing Room		
IGHCP	Day / Time:		
	Location:		
Pott County Tourism	Every other month	Mark Eckman – 712-256-2577	
	3 rd Tuesday	meckman@unleashcb.com	

Capital Plan Committee	Day / Time: 3 rd Wednesday of the Month		
	Location:		
ROI Committee	Day / Time:		
	Location: BOS Hearing Room		
"What Should Be" Committee	Day / Time: Monthly 9:00AM		
	Location: Wild Rose Conference Room		

2022 Representative Appointments				
Agency	Meeting Dates / Location	Contact Info	2022 Primary	2022 Alternate
Advance SW Iowa Corporation	Day / Time:4th Friday @ 9:30AM (No meetings Jul &Nov)	Paula Hazlewood – 712-256-5636 phazlewood@selectgreateromaha.com	Wichman	Shea
	Location: CB Library (unless noted)		vviciiiiaii	Silea
Council Bluffs Airport Authority	Day / Time: 3 rd Wednesday @ 4:00PM	Andy Biller	Belt	Schultz
	Location: 16801 McCandless Ln, Ste 2, Council Bluffs	andybiller@cbairport.com		
Companyation Bound	Day / Time: 2 nd Tuesday @ 6:00PM	Kim Wickersham – 712-328-5638 Kimberly.wickersham@pottcounty- Wichman	Chan	
Conservation Board	Location: TBD	Kimberly.wickersham@pottcounty- ia.gov	VVICIIIIIaii	Shea
FO11 Deard	Day / Time: Quarterly (TBD)	Bob Andersen -712-3285739	D. II	Shea
E911 Board	Location: 7:00PM, BOS Hearing Room	Robert.andersn@pottcounty-ia.gov	Belt	
East Pott Soil & Water	Day / Time: 3 rd Wednesday @ 8:00AM	Becky Lockwood – 712-482-6408		Dolt
Conservation	Location: 321 Oakland Ave, Oakland	becky.lockwood@ia.nacdnet.net	Grobe	Belt
ENAA Daard	Day / Time: TBD (Will Contact)	Doug Reed – 712-328-5777	Char	Schultz
EMA Board	Location: TBD (Will Contact)	dreed@pcema-ia.org	Shea	
	Day / Time: 4 th Wednesday of January, April, June			Shultz
Fourth Judicial District	September	Jen Foltz – 712-396-2203 Jen.foltz@iowa.gov	Belt	
	Location: 801 S 10 th Street, Council Bluffs	<u>3611.16112@16Wd.gov</u>		
	Day / Time: 1/24 noon, 3/28 noon, 6/27 5:30 PM, 9/26			Belt
Golden Hills RC&D	noon	Michelle Wodtke Franks - michelle@goldenhillsrcd.org Gro	Grobe	
	Location: Oakland office or zoom			
	Day / Time: Quarterly (TBD) March 18, First Friday			
Hungry Canyons	June, September, December 10 A.M.	John Thomas john@goldenhillsrcd.org Grobe	Shea	
	Location: TBD	Jointe goldenninstealorg		
Loess Hills Alliance Board	Day / Time: First Wednesday 10 A.M.	Jeannette Riesberg	Shea	Grobe
Loess Hills Alliance Board	Location:	mccbsec@mononacounty.org	Silea	
	Board of Directors: Last Thursday @ 1:30PM			
MAPA	Finance Committee: 3 rd Wednesday @ 8:30AM	Belt	Wichman	
	Location: 2222 Cuming St, Omaha			
	Day / Time: 2/7, 2/28, 3/28, 6/27, 7/25, 8/29, 9/26 &			
MH&DS – DHS- GA	11/28 @ 1:00PM		Grobe	Wichman
	Location: Oakland Community Center			
*PACE	Day / Time: 4 th Wednesday @ 3:30	Danna Kehm – 712-890-5602	Schultz	
	Location: 1001 S 6 th St, CB	danna@paceartsiowa.org	Grobe	SCHUILZ
712 Initiative	Day / Time: 4 th Thursday @ 7:30AM (5 th March & 3 rd	Charal Caret 742 206 2464	Schilltz	Belt
	for November & December)	Sheryl Garst – 712-396-2464 sgarst@the712initiative.org		
	Location: 1228 S Main St, CB			
Pott County Trails Board	Day / Time: 4 th Tuesday @ 5:30 PM	Charter@councilbluffs-ia.gov Cole only@gmail.com Shea	Schultz	
	Location: CB Library	Cole.epley@gmail.com	Silea	Schultz

Planning Committee: 4 th Wednesday every other month @ 1PM Locations: Charles E. Lakin Campus – Red Cross Bldg, CB Governance Board: 4 th Wednesday @ 1:00PM Locations: Charles E. Lakin Campus – Red Cross Bldg, CB	Scott Root – 712-256-9920 operations@promisepartners.org	Belt	Schultz
Day / Time: 3 rd Wednesday @12:00PM Location: Quaker Steak & Lube, CB	Don Uhlig – 4893 don.uhlig@pottcounty-ia.gov	Grobe	Belt
Day / Time: 4 th Thursday @ 1:30 PM (September chosen by board) November & December is picked in October Location: 1501 SW 7 th St, Atlantic	Tammy DeBord – 712-243-4196 tamy.debord@swipco.org	Grobe	
Day / Time: 2 nd Tuesday @ 1:00 PM Location: 623 6 th Ave, CB	Nick Jedlicka – 712-328-5797 nick.jedlicka@pottcounty-ia.gov	Schultz	Grobe
Day / Time: Second Friday @ 7:30AM Location: BOS Hearing Room	Camber Reed – 1133 Camber.reed@pottcounty-ia.gov	Shea	Belt
Day / Time: 3 rd Tuesday @ 7:15PM Location: 1408 Hwy 44, Harlan		Grobe	Shea
Day / Time: 2 nd Tuesday @ 5:00PM Location: 305 McKenzie Ave	Brooke Bauer – 712-328-2489 brooke.bauer@ia.nacdnet.net	Wichman	Schultz
Day / Time: Location: 1911 N LaVista Heights Rd, Avoca	Erica Carley – 712-482-3029 ericaforwida@gmail.com	Grobe	Shea
Day / Time: Location: IWCC Looft Hall		Belt	Schultz
Day / Time: 2 nd Week (Jan, April, July, Oct) Location: BOS Hearing Room		Belt	Wichman
Day / Time: 1 st Tuesday @ 1:30PM Location: BOS Hearing Room		Belt/Wichman	
Day / Time: Quarter;y 1 st Thursday @ 1:30PM Location: BOS Hearing Room		Schultz	Wichman
Day / Time: Location:		Belt	Lemrick
	Mark Eckman – 712-256-2577 meckman@unleashcb.com	Belt	Schultz
	month @ 1PM Locations: Charles E. Lakin Campus – Red Cross Bldg, CB Governance Board: 4 th Wednesday @ 1:00PM Locations: Charles E. Lakin Campus – Red Cross Bldg, CB Day / Time: 3 rd Wednesday @12:00PM Location: Quaker Steak & Lube, CB Day / Time: 4 th Thursday @ 1:30 PM (September chosen by board) November & December is picked in October Location: 1501 SW 7 th St, Atlantic Day / Time: 2 nd Tuesday @ 1:00 PM Location: 623 6 th Ave, CB Day / Time: Second Friday @ 7:30AM Location: BOS Hearing Room Day / Time: 2 nd Tuesday @ 7:15PM Location: 1408 Hwy 44, Harlan Day / Time: 2 nd Tuesday @ 5:00PM Location: 305 McKenzie Ave Day / Time: Location: 1911 N LaVista Heights Rd, Avoca Day / Time: Location: IWCC Looft Hall Day / Time: 2 nd Week (Jan, April, July, Oct) Location: BOS Hearing Room Day / Time: Quarter;y 1 st Thursday @ 1:30PM Location: BOS Hearing Room Day / Time: Quarter;y 1 st Thursday @ 1:30PM Location: BOS Hearing Room Day / Time: Quarter;y 1 st Thursday @ 1:30PM Location: BOS Hearing Room Day / Time: Quarter;y 1 st Thursday @ 1:30PM	month @ 1PM Locations: Charles E. Lakin Campus – Red Cross Bldg, CB Governance Board: 4th Wednesday @ 1:00PM Locations: Charles E. Lakin Campus – Red Cross Bldg, CB Day / Time: 3rd Wednesday @ 12:00PM Location: Quaker Steak & Lube, CB Day / Time: 4th Thursday @ 1:30 PM (September chosen by board) November & December is picked in October Location: 1501 SW 7th St, Atlantic Day / Time: 2nd Tuesday @ 1:00 PM Location: 623 6th Ave, CB Day / Time: Second Friday @ 7:30AM Location: BOS Hearing Room Day / Time: 2nd Tuesday @ 7:15PM Location: 1408 Hwy 44, Harlan Day / Time: 2nd Tuesday @ 5:00PM Location: 1911 N LaVista Heights Rd, Avoca Day / Time: Location: IWCC Looft Hall Day / Time: 2nd Week (Jan, April, July, Oct) Location: BOS Hearing Room Day / Time: 1st Tuesday @ 1:30PM Location: BOS Hearing Room Day / Time: Quarter; y 1st Thursday @ 1:30PM Location: BOS Hearing Room Day / Time: Quarter; y 1st Thursday @ 1:30PM Location: BOS Hearing Room Day / Time: Quarter; y 1st Thursday @ 1:30PM Location: BOS Hearing Room Day / Time: Quarter; y 1st Thursday @ 1:30PM Location: BOS Hearing Room Day / Time: Quarter; y 1st Thursday @ 1:30PM Location: BOS Hearing Room Day / Time: Quarter; y 1st Thursday @ 1:30PM Location: BOS Hearing Room Day / Time: Location: BOS Hearing Room Day / Time: Quarter; y 1st Thursday @ 1:30PM Location: BOS Hearing Room Day / Time: Location: BOS Hearing Room Day / Time: Quarter; y 1st Thursday @ 1:30PM Location: BOS Hearing Room Day / Time: Location: BOS H	month @ 1PM Locations: Charles E. Lakin Campus – Red Cross Bldg, CB Governance Board: 4th Wednesday @ 1:00PM Locations: Charles E. Lakin Campus – Red Cross Bldg, CB Day / Time: 3th Wednesday @ 12:00PM Location: Quaker Steak & Lube, CB Day / Time: 4th Thursday @ 1:30 PM (September chosen by board) November & December is picked in October Location: 1501 SW 7th St, Atlantic Day / Time: 2th Tuesday @ 1:00 PM Location: 623 6th Ave, CB Day / Time: Second Friday @ 7:30 AM Location: 80S Hearing Room Day / Time: 2th Tuesday @ 7:15PM Location: 1408 Hwy 44, Harlan Day / Time: 2th Tuesday @ 5:00PM Location: 305 McKenzie Ave Day / Time: Day / Time: Location: 1911 N LaVista Heights Rd, Avoca Day / Time: Location: BOS Hearing Room Day / Time: Location: 80S Hearing Room Day / Time: Location: BOS Hearing Room Day / Time: Location: BOS Hearing Room Day / Time: 2th Cuesday @ 1:30PM Location: BOS Hearing Room Day / Time: 2th Cuesday @ 1:30PM Location: BOS Hearing Room Day / Time: 2th Cuesday @ 1:30PM Location: BOS Hearing Room Day / Time: Quarter;y 1st Thursday @ 1:30PM Location: BOS Hearing Room Day / Time: Quarter;y 1st Thursday @ 1:30PM Location: BOS Hearing Room Day / Time:

Capital Plan Committee	Day / Time: 3 rd Wednesday of the Month		Schultz	Belt
	Location:			
ROI Committee	Day / Time:		Wichman	Schultz
	Location: BOS Hearing Room			
"What Should Be" Committee	Day / Time: Monthly 9:00AM		Shea	Wichman
	Location: Wild Rose Conference Room			

Received/Filed

Public Comments

Closed Session