Consent Agenda

April 9, 2024

MET IN REGULAR SESSION

The Board of Supervisors met in regular session at 10:00 A.M. All members present, except Brian Shea. Chairperson Miller presiding.

PLEDGE OF ALLEGIANCE

1. CONSENT AGENDA

After discussion was held by the Board, a Motion was made by Belt, and second by Wichman, to approve:

- A. April 2, 2024, Minutes as read.
- B. Renewal of Special Class C Liquor License , granting privileges of Class C Liquor License (LC for Lyle Ditmars d/b/a Ditmars Orchard and Vineyard, Council Bluffs.
- C. March 2024 Vendor Publication Report.
- D. Secondary Roads Employment of Walker Wilson as an Equipment Operator.

UNANIMOUS VOTE. Motion Carried.

2. SCHEDULED SESSIONS

Motion by Belt, second by Jorgensen, to open Public Hearing on proposed reallocation of certain unspent proceeds of the General Obligation Capital Loan Notes, Series 2020A.

Roll Call Vote: AYES: Miller, Belt, Wichman, Jorgensen. Motion Carried.

Motion by Belt, second by Jorgensen, to close Public Hearing.

Roll Call Vote: AYES: Miller, Belt, Wichman, Jorgensen. Motion Carried.

Motion by Jorgensen, second by Belt, to approve and authorize Board to sign **Resolution No. 25-2024**, entitled Resolution instituting proceedings to take additional action and approving the reallocation of certain unspent proceeds of the general obligation capitol loan notes, series 2020A, of Pottawattamie County.

RESOLUTION NO. 25-2024

RESOLUTION INSTITUTING PROCEEDINGS TO TAKE ADDITIONAL ACTION AND APPROVING THE REALLOCATION OF CERTAIN UNSPENT PROCEEDS OF THE GENERAL OBLIGATION CAPITAL LOAN NOTES, SERIES 2020A, OF POTTAWATTAMIE COUNTY, IOWA

WHEREAS, pursuant to notice published as required by law, this Board has held a public meeting and hearing upon the proposal to institute proceedings for the reallocation of certain unspent proceeds, in the amount of not to exceed \$232,515.90 (the "Unspent Proceeds") of the General Obligation Capital Loan Notes, Series 2020A, of Pottawattamie County, Iowa, to provide funds to pay costs of the erecting, constructing, equipping and furnishing of a public building including the public health building, and has considered the extent of objections received from residents or property owners as to said proposal and, accordingly the following action is now considered to be in the best interests of the County and residents thereof.

NOW, THEREFORE, BE IT RESOLVED BY THE BOARD OF SUPERVISORS OF POTTAWATTAMIE COUNTY, IOWA:

Section 1. That this Board does hereby institute proceedings and takes additional action for the reallocation of the Unspent Proceeds of the General Obligation Capital Loan Notes, Series 2020A to pay costs of the erecting, constructing, equipping and furnishing of a public building including the public health building, is in all respects authorized and approved.

Section 2. The Auditor is authorized and directed to take such action as may be necessary to effect and implement the foregoing reallocation of the Unspent Proceeds as described herein, and to cause the records and accounts of the County to reflect the same.

PASSED AND APPROVED this 9th day of April, 2024

	AYE	0	NAY O	ABSTAIN O	ABSENT O
Susan Miller, Chairman	-				
Scott Belt	-	0	0	0	0
Tim Wichman	-	0	0	0	0
Brian Shea		0	0	0	0
Jeff Jorgensen		0	0	0	0
ATTEST:	11.			_	

Melvyn J. Houser, County Auditor

Roll Call Vote: AYES: Miller, Belt, Wichman, Jorgensen. Motion Carried.

Motion by Wichman, second by Jorgensen, to open Public Hearing on proposed reallocation of certain unspent proceeds of the General Obligation Capital Loan Notes, Series 2021A.

Roll Call Vote: AYES: Miller, Belt, Wichman, Jorgensen. Motion Carried.

Motion by Belt, second by Jorgensen, to close Public Hearing.

Roll Call Vote: AYES: Miller, Belt, Wichman, Jorgensen. Motion Carried.

Motion by Belt, second by Jorgensen, to approve and authorize Board to sign **Resolution No. 26-2024**, entitled Resolution instituting proceedings to take additional action and approving the reallocation of certain unspent proceeds of the general obligation capital loan notes, series 2021A, of Pottawattamie County.

RESOLUTION NO. 26-2024

RESOLUTION INSTITUTING PROCEEDINGS TO TAKE ADDITIONAL ACTION AND APPROVING THE REALLOCATION OF CERTAIN UNSPENT PROCEEDS OF THE GENERAL OBLIGATION CAPITAL LOAN NOTES, SERIES 2021A, OF POTTAWATTAMIE COUNTY, IOWA

WHEREAS, pursuant to notice published as required by law, this Board has held a public meeting and hearing upon the proposal to institute proceedings for the reallocation of certain unspent proceeds, in the amount of not to exceed \$82,591 (the "Unspent Proceeds") of the General Obligation Capital Loan Notes, Series 2021A, of Pottawattamie County, Iowa, to provide funds to pay costs of the erecting, constructing, equipping and furnishing of a public building including the public health building, and has considered the extent of objections received from residents or property owners as to said proposal and, accordingly the following action is now considered to be in the best interests of the County and residents thereof.

NOW, THEREFORE, BE IT RESOLVED BY THE BOARD OF SUPERVISORS OF POTTAWATTAMIE COUNTY, IOWA:

Section 1. That this Board does hereby institute proceedings and takes additional action for the reallocation of the Unspent Proceeds of the General Obligation Capital Loan Notes, Series 202IA to pay costs of the erecting, constructing, equipping, and furnishing of a public building including the public health building, is in all respects authorized and approved.

Section 2. The Auditor is authorized and directed to take such action as may be necessary to effect and implement the foregoing reallocation of the Unspent Proceeds as described herein, and to cause the records and accounts of the County to reflect the same.

PASSED AND APPROVED this 9th day of April, 2024.

ROLL CALL VOTE

	AYE	0	NAY O	ABSTAIN O	ABSENT O
Susan Miller, Chairman			_		_
Scott Belt		0	0	0	0
Tim Wichman		0	0	0	0
Brian Shea		0	0	0	0
Jeff Jorgensen		0	0	0	0
ATTEST: Molyary I. Houser, County A.	uditor			_	

Melvyn J. Houser, County Auditor

Roll Call Vote: AYES: Miller, Belt, Wichman, Jorgensen. Motion Carried.

Motion by Belt, second by Wichman, to open Public Hearing on proposed reallocation of certain unspent proceeds of the General Obligation Capital Loan Notes, Series 2022.

Roll Call Vote: AYES: Miller, Belt, Wichman, Jorgensen. Motion Carried.

Motion by Wichman, second by Belt, to close Public Hearing.

Roll Call Vote: AYES: Miller, Belt, Wichman, Jorgensen. Motion Carried.

Motion made by Jorgensen, second by Belt, to approve and authorize Board to sign **Resolution No. 27-2024**, entitled Resolution instituting proceedings to take additional action and approving the reallocation of certain unspent proceeds of the general obligation capital loan notes, series 2022, of Pottawattamie County.

RESOLUTION NO. 27-2024

RESOLUTION INSTITUTING PROCEEDINGS TO TAKE ADDITIONAL ACTION AND APPROVING THE REALLOCATION OF CERTAIN UNSPENT PROCEEDS OF THE GENERAL OBLIGATION CAPITAL LOAN NOTES, SERIES 2022, OF POTTAWATTAMIE COUNTY, IOWA

WHEREAS, pursuant to notice published as required by law, this Board has held a public meeting and hearing upon the proposal to institute proceedings for the reallocation of certain unspent proceeds, in the amount of not to exceed \$350,094 (the "Unspent Proceeds") of the General Obligation Capital Loan Notes, Series 2022, of Pottawattamie County, Iowa, to provide funds to pay costs of the peace officer communication equipment and other emergency services communication equipment and systems, including 91I consoles (in the amount of\$300,000); and erecting, constructing, equipping and furnishing of a public building including the public health building (in the amount of \$50,094), and has considered the extent of objections received from residents or property owners as to said proposal and, accordingly the following action is now considered to be in the best interests of the County and residents thereof.

NOW, THEREFORE, BE IT RESOLVED BY THE BOARD OF SUPERVISORS OF POTTAWATTAMIE COUNTY, IOWA:

Section 1. That this Board does hereby institute proceedings and takes additional action for the reallocation of the Unspent Proceeds of the General Obligation Capital Loan Notes, Series 2022 to pay costs of the peace officer communication equipment and other emergency services communication equipment and systems, including 911 consoles (in the amount of \$300,000); and erecting, constructing, equipping and furnishing of a public building including the public health building (in the amount of \$50,094), is in all respects authorized and approved.

Section 2. The Auditor is authorized and directed to take such action as may be necessary to effect and implement the foregoing reallocation of the Unspent Proceeds as described herein, and to cause the records and accounts of the County to reflect the same.

PASSED AND APPROVED this 9th day of April, 2024.

ROLL CALL VOTE

	AYE		NAY	ABSTAIN	ABSENT
o Mill of t		0	0	0	0
Susan Miller, Chairman				_	_
Scott Belt		0	0	0	0
		0	0	0	0
Tim Wichman					
		0	0	0	0
Brian Shea					
Jeff Jorgensen		0	0	0	0
Jen Jorgensen					
ATTEST:	1*.			_	

Melvyn J. Houser, County Auditor

Roll Call Vote: AYES: Miller, Belt, Wichman, Jorgensen. Motion Carried.

Motion by Belt, second by Wichman, to open public hearing on Pottawattamie County's amendment to current county budget for fiscal year 2023/24.

Roll Call Vote: AYES: Miller, Belt, Wichman, Jorgensen. Motion Carried.

Motion by Wichman, second by Belt, to close public hearing.

Roll Call Vote: AYES: Miller, Belt, Wichman, Jorgensen. Motion Carried.

Motion by Belt, second by Jorgensen, to approve and authorize Board to sign **Resolution No. 24-2024**, a Resolution to Approve Pottawattamie County's amendment to current county budget for fiscal year 2023/24. Said Resolution is set out as follows:

RESOLUTION NO. 24-2024

WHEREAS, there were necessary expenses incurred in several county departments, causing the budget of that department to exceed 100% of costs; and

WHEREAS, the Board of Supervisors, Treasurer, Medical Examiner, Conservation, Public Health, Jail, Environmental Health, Human Resources, Planning, and Thriving Families will exceed their Budget due to said necessary expenditures; and

WHEREAS, the Amendment to the Fiscal Year 2023/24 Budget for the Board of Supervisors, Treasurer, Medical Examiner, Conservation, Public Health, Jail, Environmental Health, Human Resources, Planning, and Thriving Families shall be substantially as follows:

DEPT#	Revenue Amount	Expense Amount
Board of Supervisors - 01	\$ -	\$ 400,000
Total		\$ 400,000
Treasurer- 03	\$ 2,300,000	
Total	\$ 2,300,000	
Medical Examiner – 12		\$ 77,568
Total		\$ 77,568
Conservation – 22	\$ 50,000	\$ 110,000
Total		\$ 110,000
Public Health - 23	\$	\$ 15,000

Total		\$ 15,000
Jail - 29	\$ 500,000	\$ 333,000
Total	\$ 500,000	\$ 333,000
Environmental Health – 38		\$ 40,600
Total		\$ 40,600
Human Resources – 50		\$ 28,147
Total		\$ 28,147
Planning – 53	\$ 79,952	\$ 93,750
Total	\$ 79,952	\$ 93,750
Thriving Families – 57	\$ 95,517	\$ 95,517
Total	\$ 95,517	\$ 95,517
	\$ 3,025,469	\$ 1,193,582

WHEREAS, the Board of Supervisors desires to allow those expenditures, and no tax increase will occur due to these expenditures; and

WHEREAS, the public had due notice of the Budget Amendment Hearing held on April 9, 2024, and at the hearing, due time was allowed for objections to any and all portions of the amended budget.

NOW, THEREFORE BE IT RESOLVED, that the Board of Supervisors of Pottawattamie County, hereby amends the Fiscal Year 2023/24 budget.

Dated this 9th day of April, 2024.

ROLL CALL VOTE

	AYE O	NAY O	ABSTAIN O	ABSENT O
Susan Miller, Chairman				
C 44 D. 14	0	0	0	0
Scott Belt				
Tim Wichman	0	0	0	0
Tim Wiemian	0			
Brian Shea	O	0	0	O
	0	0	0	0
Jeff Jorgensen				
ATTEST:				
Melvyn J. Houser, County Audit	or			

Roll Call Vote: AYES: Miller, Belt, Wichman, Jorgensen. Motion Carried.

Motion by Wichman, second by Belt, to approve and authorize Board to sign **Resolution No. 29-2024**, a Resolution to appropriate funds from Amendment to Budget for FY 2023/24. Said Resolution is set out as follows:

RESOLUTION NO. 29-2024

RESOLUTION FOR APPROPRIATION

WHEREAS, it is desired to appropriate funds from budget amendment as follow; 01 Board of Supervisors; 12 Medical Examiner; 22 Conservation; 23 Physical Health & Education; 29 Corrections-Jail; 38 Environmental Health; 50 Human Resources; 53 Planning and Development; 57 Thriving Families as shown in the FY 2023/24 Pottawattamie County Budget Appropriations, which is attached hereto, marked as "Attachment A"; and

WHEREAS, said appropriation is in accordance with Section 331.434(6), Code of Iowa.

NOW THEREFORE BE IT RESOLVED, by the Board of Supervisors of Pottawattamie County, Iowa, that the Auditor is directed to correct his/her books accordingly, and to notify the Treasurer of the appropriations as set out in "Attachment A", attached hereto.

Dated this 9th Day of April, 2024.

ROLL CALL VOTE

	AYE		NAY	ABSTAIN	ABSENT
Susan Miller, Chair	_	0	0	0	0
Scott A. Belt	_	0	0	0	0
Tim Wichman	_	0	0	0	0
Brian Shea	_	0	0	0	0
Jeff Jorgensen	_	0	0	0	0
ATTEST:					

Melvyn Houser, County Auditor

Roll Call Vote: AYES: Miller, Belt, Wichman, Jorgensen. Motion Carried.

Att	achment A				T	T	I
		=>/.000					
		FY 202	3/2024 Budge	t Appropriatio	ns	1	
DEPT	DEPARTMENT	CERTIFIED	ORIGINAL	AMENDMENT	AMENDMENT	Original	DEPT
#	NAME	BUDGET 04/18/23		10/24/2023	4/9/2024	Budget	#
						With Amendments	
01	Board of Supervisors	28,514,132	28,514,132	(1,925,000)	400,000	26,989,132	01
02	Auditor	1,679,783	1,679,783			1,679,783	02
03	Treasurer	1,879,927	1,879,927			1,879,927	03
04	Attorney	3,768,268	3,768,268	100,000		3,868,268	04
05	Sheriff	9,863,059	9,863,059	50,000		9,913,059	05
06	Debt Service/Supervisors	3,542,825	3,542,825			3,542,825	
	Recorder	912,225	912,225			912,225	
12	Medical Examiner	455,515	455,515		77,568	533,083	12
20	Secondary Roads	20,352,047	20,352,047			20,352,047	20
	Veterans Service Office	506,424	506,424	5,000		511,424	
	Conservation	3,780,130	3,780,130	92,634	110,000	3,982,764	
	Physical Health & Education	1,748,097	1,748,097		15,000	1,763,097	
24	General Assistance	230,744	230,744			230,744	
25	DHS	332,300	332,300			332,300	
27	Animal Control	187,813	187,813			187,813	27
29	Corrections-Jail	15,793,126	15,793,126	25,000	333,000	16,151,126	
	Communications- 911	3,955,289	3,955,289			3,955,289	
	Environmental Health	715,194	715,194		40,600	755,794	
	UnemploymentHR	40,000	40,000			40,000	
	WIC	755,752	755,752			755,752	
50	Human Resources	627,016	627,016		28,147	655,163	50

51	Building and Grounds	1,483,210	1,483,210			1,483,210	51
52	Information Services	2,435,941	2,435,941	50,000		2,485,941	52
53	Planning & Development	736,477	736,477		93,750	830,227	53
54	GIS	420,349	420,349			420,349	54
57	Thriving Families	476,483	476,483		95,517	572,000	57
58	CD Treatment Services	4,000	4,000			4,000	58
60	Mental Health	2,129,342	2,129,342			2,129,342	60
99	Non Departmental	24,224,811	24,224,811	610,453		24,835,264	99
	TOTAL	131,550,279	131,550,279	-991,913	1,193,582	131,751,948	

Motion made by Belt, second by Jorgensen, to approve and authorize Board to sign Proclamation designating the week of April 7 - 13, 2024 as National Library Week.

National Library Week 2024 Proclamation

WHEREAS, libraries provide the opportunity for everyone to pursue their passions and engage in lifelong learning, allowing them to live their best life;

WHEREAS, libraries have long served as trusted institutions for all members of the community regardless of race, ethnicity, creed, ability, sexual orientation, gender identity, or socio-economic status;

WHEREAS, libraries strive to develop and maintain programs and collections that are as diverse as the populations they serve and ensure equity of access for all;

WHEREAS, libraries adapt to the ever-changing needs of their communities, continually expanding their collections, services, and partnerships;

WHEREAS, libraries play a critical role in the economic vitality of communities by providing internet and technology access, literacy skills, and support for job seekers, small businesses, and entrepreneurs;

WHEREAS, libraries are accessible and inclusive places that promote a sense of local connection, advancing understanding, civic engagement, and shared community goals;

WHEREAS, libraries are cornerstones of democracy, promoting the free exchange of information and ideas for all;

WHEREAS, libraries, librarians, and library workers are joining library supporters and advocates across the nation to celebrate National Library Week;

NOW, THEREFORE, be it resolved that the Pottawattamie County Board of Supervisors proclaim National Library Week, April 7-13 2024. During this week, we encourage all residents to visit their library to explore the wealth of resources available.

		ROLL CALL VOTE			
	AYE	NAY	ABSTAIN	ABSENT	
Susan Miller, Chairperson	0	0	0	0	
Scott Belt	0	0	0	0	
Tim Wichman	0	0	0	0	
Brian Shea	0	0	0	0	
Jeff Jorgensen	0	0	0	0	

ATTEST:

Melvyn Houser, County Auditor

Roll Call Vote: AYES: Miller, Belt, Wichman, Jorgensen. Motion Carried.

Motion by Belt, second by Jorgensen, to approve funding request from Avoca Main Street for the amount of \$3,000.

UNANIMOUS VOTE. Motion Carried.

Mark Hughes, Jim Hughes, and Sandi Winton, Jim Hughes Real Estate appeared before the Board to give an update on the water, sewer, roads project on 240th, Aspen, Pioneer Trail, and Dumfries regarding their subdivision Pioneer Meadows.

Discussion only. No Action Taken.

Motion by Belt, second by Jorgensen, to approve project funding agreement 4-23-HPB-S-010 for the 210th Street Bridge over Pigeon Creek.

UNANIMOUS VOTE. Motion Carried.

Motion by Wichman, second by Belt, to approve the Iowa Department of Transportation Secondary Roads Budget and County Five Year Program.

UNANIMOUS VOTE. Motion Carried.

3. OTHER BUSINESS

Motion by Belt, second by Jorgensen, to approve the following applications made to the Assessor's Office: Homestead (approximately 344 recommend allowed, 6 recommend disallowed), Military (25 recommend allowed, 1 recommend disallowed), Disabled Veteran Homestead (13 recommend allowed, 0 recommend disallowed), Family Farm (5 recommend allowed, 0 recommend disallowed).

UNANIMOUS VOTE. Motion Carried.

Motion by Wichman, second by Belt, to approve and authorize Board to sign General Drivers and Helpers Local No. 554 Affiliate of the International Brotherhood of Teamsters (Detention Officer) Union Contract, effective July 1, 2024, through June 30, 2025.

UNANIMOUS VOTE. Motion Carried.

Motion by Wichman, second by Belt, to approve rebranding the job description to ensure consistency. UNANIMOUS VOTE. Motion Carried.

4. COMMITTEE APPOINTMENTS

Board discussed Committee meetings from the past week. Discussion only. No action taken.

5. RECEIVED/FILED

- A. Salary Action(s):
 - 1) Conservation Payroll status change for John Huebscher.
 - 2) Attorney Payroll status change for Emily Grothe.
- B. Report(s):
 - 1) Recorder Fee Book for March 2024.

6. PUBLIC COMMENTS

The following individuals appeared before the Board.

Frances Mierzwa Shauna Anderson Doug Irwin

7. ADJOURN

Motion by Wichman, second by Belt, to adjourn meeting. UNANIMOUS VOTE. Motion Carried.

THE BOARD ADJOURNED SUBJECT TO CALL AT 10:50 A.M.

	Susan Miller, Chair	
ATTEST:		
	Melvyn Houser, County Auditor	

APPROVED: April 16, 2024 PUBLISH: X

Scheduled Sessions

Matt Wyant/Director, Planning and Development and Pam Kalstrup/Zoning and Land Use Coordinator

Public Hearing on proposed preliminary plat of Cedar Woods Addition, a subdivision situated in Lewis Township; and to approve and authorize Board to sign Planning and Zoning Resolution No. 2024-01.

TO: Board of Supervisors

FROM: Matt Wyant DATE: April 11, 2024

RE: Case #SUB-2024-01

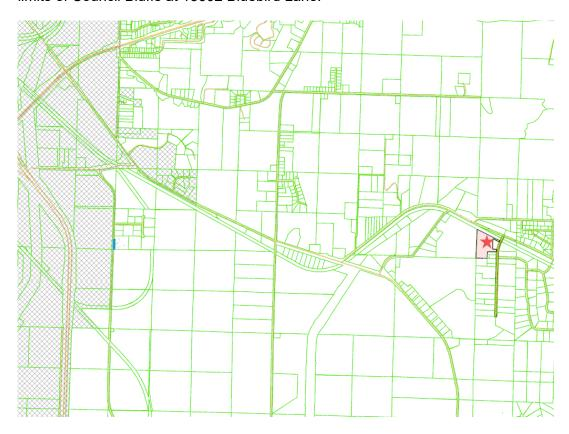
REQUEST: Preliminary plat approval of Cedar Woods Addition

LOCATION: Lewis Township

LEGAL DESCRIPTION: 15-74-43 WLY348.4' S338.6' & WLY518.4' N36.28' LT 4 & WLY518.4' & NLY50'

ELY259.4' LT 2 SW NE & W348.4' LT 2 NW SE & CEDAR HILLS SUB LT 6

The subject property is located approximately 2 1/4 miles to the east of the city limits of Council Bluffs at 13602 Bluebird Lane.



PROPERTY

OWNER: Ronnie G Kopaska

SURVEYOR: Wilke Surveying

GENERAL INFORMATION:

The applicant has made this request in order to allow him to split his property into two lots via a minor subdivision. The property meets the criteria as stated in 9.01.065 Exceptions of the Pottawattamie County, Iowa Subdivision Ordinance (see below).

SITE REVIEW:

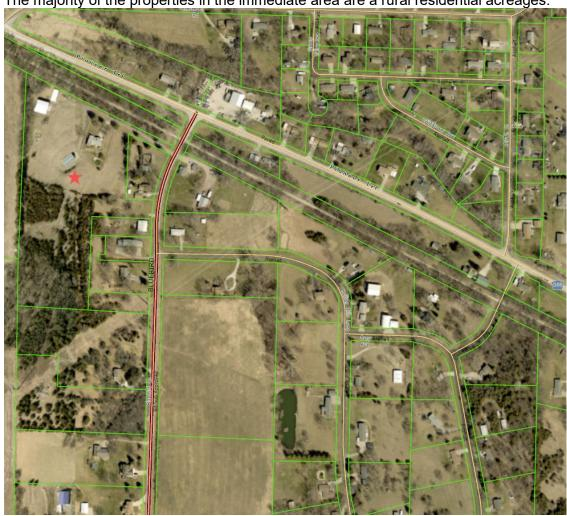
The parcel consists of 9.61 acres. There is a single family dwelling, four outbuildings, septic system and drinking water well and geo thermal wells.



AREA REVIEW:

The subject property is located immediately adjacent to Bluebird Lane, an official bituminous County Road.

The majority of the properties in the immediate area are a rural residential acreages.



ZONING: The subject property is currently located in a Class A-4 (Loess Hills) District.

8.014.010

INTENT: The Class A-4 District is intended to preserve the unique natural and environment characteristics of the Loess Hills' rare soils and topographic region of western Pottawattamie County, lowa and at the same time allow for appropriate types and scales of development. Primary uses of these lands has historically been grasslands with significant regions cultivated for farming, as well as many farm *dwellings* and non-farm households adjacent or having access to hard surfaced street. (Ordinance #2015-05/12-18-2015)

Subsection 8.014.020.04 of the Pottawattamie County, Iowa, Code, lists "Platted minor subdivisions for single-family dwellings, when located on a hard surfaced street or an official bituminous road", as a permitted principal use in the Class A-4 District.

The minimum standards for the A-4 District with individual septic systems and wells are as follows:

	<u>Minimum</u>
Lot Size	2.0 Acres
Lot Width	175'
Lot Depth	300'

It appears that the proposed lot sizes, lot widths and lot depths conform to the minimums.

SUBDIVISION ORDINANCE:

Subsection 9.01.065 states:

9.01.065 EXCEPTIONS: A minor subdivision plat may be prepared for an existing parcel being divided if it meets these allowed exceptions: (Ordinance #2018-03/05-10-18)

- .01 A minor subdivision plat may be prepared for an existing parcel being divided into two lots where the tract of record has previously been divided into more than four (4) parcels if all of the following are met:
 - A. Zoning requirements for minimum size and access can be met.
 - Adjoins buildable platted property (not outlots) on rear and sides or property has double frontage.
 - Existing parcel is more than four times the minimum parcel size in respective zoning district.
 - D. Does not cause conflict with future access or development to subject parcel and/or adjacent parcels.

SEWAGE DISPOSAL:

Where an adequate public or common sanitary sewer system is not reasonably accessible or not required, onsite wastewater treatment and disposal systems may be used for the purpose of providing a private means of sewage disposal for each lot in the subdivision.

- A. The developer shall submit, with the preliminary plat, acceptable evidence of the suitability of the soil for onsite wastewater treatment and disposal systems on the site. The developer may be required to make one (1) or more soil boring tests and/or preliminary percolation tests within the boundaries of the subdivision if the evidence is deemed unacceptable by the County Board. Each test hole shall be numbered and its location and results shown on the final construction plans. All tests shall be performed in accordance with the Pottawattamie County, lowa, Onsite Wastewater Treatment and Disposal System Ordinance.
- B. Lots where onsite wastewater treatment and disposal systems are proposed shall provide adequate space for two (2) such systems. The area dedicated for the second system is provided as a back up when the first system fails.
- C. Onsite wastewater treatment and disposal systems, if approved, may be installed at the expense of the developer, or at the expense of a subsequent lot owner at the time development of the lot takes place.

(SEE ATTACHMENT 1)

WATER SUPPLY: The current home has a well. The new home will also have a well. (SEE ATTACHMENT 2)

COVENANTS: None proposed.

OTHER AGENICES COMMENTS:

OTHER AGENICES A copy of the preliminary plat has been forwarded to the following agencies.

Pottawattamie County Engineer (no comment received)

Lewis Central (no comment received)

Lewis Township Department (no comment received)

Pottawattamie County Sheriff (no comment)

EXTERIOR ROAD: The lots will have direct access onto Bluebird Lane. There are already two existing

entrances. The County Subdivision regulations require that all subdivisions be in areas in which the property lies immediately adjacent to and has access to a hardsurfaced street. This proposed subdivision, as previously noted, meets this requirement. The lowa Department of Transportation Traffic Flow Map indicated an average traffic flow of

160 vehicles per day.

LAND USE PLAN: In 2015 the County Comprehensive Plan 2030 was adopted. That Plan designates the

Future Land Use of the subject property as Loess Hills.

FLOOD HAZARD: The Flood Insurance Study prepared by the Federal Emergency Management Agency

for the County designates in the Flood Insurance Rate Maps that the majority of the

property as being in a Zone X-Areas of minimum flooding.

COMMISSION

RECOMMENDATION: On March 18, 2024 the Planning Commission conducted their public hearing on this

request and made the following recommendation:

Motion: to recommend that the request of Ronnie Kopasa, as filed under Case #SUB-2024-01, be

approved by the Board of Supervisors.

Motion by: Schultz. Second by: Larson.

Vote: Ayes –Larson, Leaders, Silkworth, Chapman, Schultz. Motion Carried.

RECORDER'S COVER SHEET

Prepared by:

Pottawattamie County Office of Planning and Development 223 South 6th Street, Suite 4 Council Bluffs, IA 51501-4245 (712) 328-5792

Return Document to:

Pottawattamie County Office of Planning and Development 223 South 6th Street, Suite 4 Council Bluffs, IA 51501-4245 (712) 328-5792

Document Title:

Pottawattamie County
Planning and Zoning Resolution #2024-01

PLANNING AND ZONING RESOLUTION NO. 2024-01

WHEREAS, the proposed preliminary plat and supporting documents for Cedar Woods Addition, a subdivision situated in Lewis Township, has been filed with the Pottawattamie County Planning and Zoning Commission for its study and recommendation under Case #SUB-2024-01; and

WHEREAS, said Commission conducted a public hearing on March 18, 2024, in accordance with Chapter 9.04 of the Pottawattamie County, Iowa, Code and Chapter 354, Code of Iowa, and has given all parties an opportunity to be heard; and

WHEREAS, after careful study and being thoroughly familiar with the involved real estate and the surrounding area, said Commission has submitted its written recommendation to this Board to approve the preliminary plat; and

WHEREAS, this Board conducted a public hearing on April 16, 2024 in accordance with the above-noted Ordinance and Statute, and has examined the proposed preliminary plat; and

WHEREAS, after careful study, and due consideration this Board has determined that the proposed preliminary plat conforms to the requirements of Chapter 9.01-9.30. Subdivision Ordinance of the Pottawattamie County, Iowa, Code; the Pottawattamie County, Iowa, Land Use Plan and Chapter 354, Code of Iowa, and has deemed it to be in the best interest of Pottawattamie County, Iowa, to concur with the County's Planning and Zoning Commission's recommendation:

NOW, THEREFORE, BE IT RESOLVED BY THE BOARD OF SUPERVISORS OF POTTAWATTAMIE COUNTY, IOWA: That the proposed preliminary plat of Cedar Woods Addition, be, and the same is hereby approved as the preliminary plat of said subdivision.

Provided however, that this Resolution shall not be construed as being a final acceptance or approval of said Plat with the meaning of Chapter 9.01-9.30, Subdivision Ordinance, of the Pottawattamie County, Iowa, Code and Chapter 354, Code of Iowa; that after completion of all improvements and satisfaction of all requirements for final plats required by the State and County Ordinances and this Resolution, the final plat shall be submitted to this Board for its consideration.

PASSED AND APPROVED April 16, 2024.

	ROLL CALL VOTE			
	AYE	NAY O	ABSTAIN	ABSENT
Susan Miller, Chairman		O	O	O
Scott Belt	0	0	0	0
Scott Belt	0	0	0	0
Brian Shea				
		0	0	0
Tim Wichman				
Jeff Jorgensen	0	0	0	0
Attest: Melvyn Houser, County Auditor Pottawattamie County, Iowa				

RECORD: After Passage

Matt Wyant/Director, Planning and Development and Pam Kalstrup/Zoning and Land Use Coordinator

Public Hearing on proposed preliminary plat of Leinen Subdivision, a subdivision situated in Lewis Township; and to approve and authorize Board to sign Planning and Zoning Resolution No. 2024-02.

TO: Board of Supervisors

FROM: Matt Wyant DATE: April 11, 2024

RE: Case #SUB-2024-02

REQUEST: Preliminary plat approval of Leinen Subdivision

LOCATION: Lewis Township

LEGAL DESCRIPTION: 3-74-43 SW NE SW

The subject property is located approximately $\frac{1}{2}$ mile south of the city limits of Council Bluffs at 15380 214th Street.



PROPERTY

OWNER: Jonah – Amanda Leinen

SURVEYOR: Rogers Surveying

GENERAL INFORMATION:

The applicants have made this request in order to allow them to split their 10 acre property into two lots via a minor subdivision. The property meets the criteria as stated in 9.01.065 Exceptions of the Pottawattamie County, Iowa Subdivision Ordinance (see below).

SITE REVIEW:

The parcel consists of 10 acres. There is a single family dwelling, four outbuildings,



AREA REVIEW:

The subject property is located immediately adjacent to 214th Street, an official bituminous County Road.

The majority of the properties in the immediate area are a rural residential acreages and

ag ground.



ZONING:

The subject property is currently located in a Class R-2 (Urban Transitional) District.

8.020.010

INTENT: The Class R-2 District is intended to provide for single-family residential areas at suburban densities. It is intended that this district shall provide residential areas which combines certain of the advantages of both urban and rural locations by limiting the concentration of development and by permitting limited number of animals to be kept on the premises. (Ordinance #2007-01/03-09-07)

Subsection 8.020.020.04 of the Pottawattamie County, Iowa, Code, lists "Platted minor subdivisions for single-family dwellings, when located on a hard surfaced street or an official bituminous road", as a permitted principal use in the Class R-2 District.

The minimum standards for the R-2 District with individual septic systems and wells are as follows:

	<u>Minimum</u>
Lot Size	2.0 Acres
Lot Width	175'
Lot Depth	300'

It appears that the proposed lot sizes, lot widths and lot depths conform to the minimums.

SUBDIVISION ORDINANCE:

Subsection 9.01.065 states:

9.01.065 EXCEPTIONS: A minor subdivision plat may be prepared for an existing parcel being divided if it meets these allowed exceptions: (Ordinance #2018-03/05-10-18)

- .01 A minor subdivision plat may be prepared for an existing parcel being divided into two lots where the tract of record has previously been divided into more than four (4) parcels if all of the following are met:
 - A. Zoning requirements for minimum size and access can be met.
 - B. Adjoins buildable platted property (not outlots) on rear and sides or property has double frontage.
 - C. Existing parcel is more than four times the minimum parcel size in respective zoning district.
 - D. Does not cause conflict with future access or development to subject parcel and/or adjacent parcels.

SEWAGE DISPOSAL:

Where an adequate public or common sanitary sewer system is not reasonably accessible or not required, onsite wastewater treatment and disposal systems may be used for the purpose of providing a private means of sewage disposal for each lot in the subdivision.

- A. The developer shall submit, with the preliminary plat, acceptable evidence of the suitability of the soil for onsite wastewater treatment and disposal systems on the site. The developer may be required to make one (1) or more soil boring tests and/or preliminary percolation tests within the boundaries of the subdivision if the evidence is deemed unacceptable by the County Board. Each test hole shall be numbered and its location and results shown on the final construction plans. All tests shall be performed in accordance with the Pottawattamie County, Iowa, Onsite Wastewater Treatment and Disposal System Ordinance.
- B. Lots where onsite wastewater treatment and disposal systems are proposed shall provide adequate space for two (2) such systems. The area dedicated for the second system is provided as a back up when the first system fails.
- C. Onsite wastewater treatment and disposal systems, if approved, may be installed at the expense of the developer, or at the expense of a subsequent lot owner at the time development of the lot takes place.

(SEE ATTACHMENT 1)

WATER SUPPLY: The current home has a well. The new home will also have a well. (SEE ATTACHMENT 2)

COVENANTS: None proposed.

OTHER AGENICES COMMENTS:

OTHER AGENICES A copy of the preliminary plat has been forwarded to the following agencies.

Pottawattamie County Engineer (no comment received)

Lewis Central (no comment received)

Lewis Township Department (no comment received)

Pottawattamie County Sheriff (no comment)

EXTERIOR ROAD: The lots will have direct access onto 214th Street. There are already two existing

entrances. The County Subdivision regulations require that all subdivisions be in areas in which the property lies immediately adjacent to and has access to a hardsurfaced street. This proposed subdivision, as previously noted, meets this requirement. The lowa Department of Transportation Traffic Flow Map indicated an average traffic flow of

330 vehicles per day.

LAND USE PLAN: In 2015 the County Comprehensive Plan 2030 was adopted. That Plan designates the

Future Land Use of the subject property as Urban Transitional.

FLOOD HAZARD: The Flood Insurance Study prepared by the Federal Emergency Management Agency

for the County designates in the Flood Insurance Rate Maps that the majority of the

property as being in a Zone X-Areas of minimum flooding.

COMMISSION

RECOMMENDATION: On March 18, 2024 the Planning Commission conducted their public hearing on this

request and made the following recommendation:

Motion: to recommend that the request of Jonah and Amanda Leinen as filed under Case #SUB-2024-02,

be approved by the Board of Supervisors.

Motion by: Leaders. Second by: Larson.

Vote: Ayes –Larson, Leaders, Silkworth, Chapman, Schultz. Motion Carried.

RECORDER'S COVER SHEET

Prepared by:

Pottawattamie County Office of Planning and Development 223 South 6th Street, Suite 4 Council Bluffs, IA 51501-4245 (712) 328-5792

Return Document to:

Pottawattamie County Office of Planning and Development 223 South 6th Street, Suite 4 Council Bluffs, IA 51501-4245 (712) 328-5792

Document Title:

Pottawattamie County Planning and Zoning Resolution #2024-02

PLANNING AND ZONING RESOLUTION NO. 2024-02

WHEREAS, the proposed preliminary plat and supporting documents for Leinen Subdivision, a subdivision situated in Lewis Township, has been filed with the Pottawattamie County Planning and Zoning Commission for its study and recommendation under Case #SUB-2024-02; and

WHEREAS, said Commission conducted a public hearing on March 18, 2024, in accordance with Chapter 9.04 of the Pottawattamie County, Iowa, Code and Chapter 354, Code of Iowa, and has given all parties an opportunity to be heard; and

WHEREAS, after careful study and being thoroughly familiar with the involved real estate and the surrounding area, said Commission has submitted its written recommendation to this Board to approve the preliminary plat; and

WHEREAS, this Board conducted a public hearing on April 16, 2024 in accordance with the above-noted Ordinance and Statute, and has examined the proposed preliminary plat; and

WHEREAS, after careful study, and due consideration this Board has determined that the proposed preliminary plat conforms to the requirements of Chapter 9.01-9.30. Subdivision Ordinance of the Pottawattamie County, Iowa, Code; the Pottawattamie County, Iowa, Land Use Plan and Chapter 354, Code of Iowa, and has deemed it to be in the best interest of Pottawattamie County, Iowa, to concur with the County's Planning and Zoning Commission's recommendation:

NOW, THEREFORE, BE IT RESOLVED BY THE BOARD OF SUPERVISORS OF POTTAWATTAMIE COUNTY, IOWA: That the proposed preliminary plat of Leinen Subdivision, be, and the same is hereby approved as the preliminary plat of said subdivision.

Provided however, that this Resolution shall not be construed as being a final acceptance or approval of said Plat with the meaning of Chapter 9.01-9.30, Subdivision Ordinance, of the Pottawattamie County, Iowa, Code and Chapter 354, Code of Iowa; that after completion of all improvements and satisfaction of all requirements for final plats required by the State and County Ordinances and this Resolution, the final plat shall be submitted to this Board for its consideration.

PASSED AND APPROVED April 16, 2024.

•		ROLL CALL VOTE			
	AYE	NAY	ABSTAIN	ABSENT	
Susan Miller, Chairman		0	0	0	
	0	0	0	0	
Scott Belt					
		0	0	0	
Brian Shea					
	O	0	0	0	
Tim Wichman					
		0	0	0	
Jeff Jorgensen					
Attest:	_				
Melvyn Houser, County Auditor Pottawattamie County, Iowa					
1 onawanamie County, 10wa					

RECORD: After Passage

Matt Wyant/Director, Planning and Development

Discussion and/or decision to approve and authorize the Board to sign Resolution No. 34-2024, Resolution Setting Date for a Public Hearing on Designation of the 2024 RMP Housing Urban Renewal Area and on Urban Renewal Plan and Project.

RESOLUTION NO. 34-2024

Resolution Setting Date for a Public Hearing on Designation of the 2024 RMP Housing Urban Renewal Area and on Urban Renewal Plan and Project

WHEREAS, a proposal has been made to the Board of Supervisors (the "Board") of Pottawattamie County, Iowa (the "County") which shows the desirability of designating a portion of the County as the 2024 RMP Housing Urban Renewal Area (the "Urban Renewal Area"), pursuant to the provisions of Chapter 403, Code of Iowa; and

WHEREAS, under such proposal the real property (the "Property") lying within the boundaries set out in Exhibit A would be designated as the Urban Renewal Area; and

WHEREAS, this Board is desirous of obtaining as much information as possible from the residents of the County before making this designation; and

WHEREAS, portions of the Property lie within two miles of the incorporated limits of the City of Council Bluffs, Iowa (the "City"), and pursuant to Section 403.17, the City has executed a certain joint agreement (the "Joint Agreement") in order to enable the County exercise urban renewal authority over such portions of the Property; and

WHEREAS, the Property meets the definition of "agricultural land" under Section 403.17 of the Code of Iowa, and, pursuant to said law, a consent agreement (the "Ag Land Consent") has been prepared for execution by the owner (the "Ag Land Owner") of the Property; and

WHEREAS, a proposed urban renewal plan (the "Plan") has been prepared for the governance of projects and initiatives to be undertaken on the Property and which authorizes a certain initial urban renewal project to be undertaken in the Urban Renewal Area consisting of providing tax increment financing support to RMP 87 Development, LLC in connection with the construction of public infrastructure necessary to support the development of a residential subdivision; and

WHEREAS, it is now necessary that a date be set for a public hearing on the designation of the Urban Renewal Area and on the Plan;

NOW, THEREFORE, Be It Resolved by the Board of Supervisors of Pottawattamie County, Iowa, as follows:

- Section 1. This Board will meet at the Board Room, County Courthouse, 227 S 6th Street, Council Bluffs, Iowa, on May 14, 2024, at 10:00 a.m., at which time and place it will hold a public hearing on the designation of the proposed Urban Renewal Area described in the preamble hereof and on the proposed urban renewal plan and project for said Urban Renewal Area.
- Section 2. The County Auditor shall publish notice of said hearing, the same being in the form attached to this resolution, which publication shall be made in a legal newspaper of general circulation in the County, which publication shall be not less than four (4) and not more than twenty (20) days before the date set for the hearing.
- Section 3. Pursuant to Section 403.5 of the Code of Iowa, Pam Kalstrup and Matt Wyant are hereby designated as the County's representatives in connection with the consultation process with the Treynor Community School District which is required under that section of the urban renewal law.
- Section 4. The proposed Plan is hereby submitted to the County's Planning and Zoning Commission for review and recommendations, as required by Section 403.5, Code of Iowa.
- Section 5. The Chairperson and the County Auditor are hereby authorized to execute the Joint Agreement on behalf of the County, and any prior action taken in this regard is all hereby ratified and affirmed.
- Section 5. Pam Kalstrup and Matt Wyant are hereby authorized and directed to present the Ag Land Consent to the Ag Land Owner.

Passed and	l approved	April 16	5, 2024
------------	------------	----------	---------

ROLL CALL VOTE

	AYE	NAY	ABSTAIN	ABSENT
Susan Miller, Chairperson	0	0	0	0
	0	0	0	0

Scott Belt				
Tim Wichman	0	0	0	0
Brian Shea	0	0	0	0
Jeff Jorgensen	0	0	0	0
ATTEST: Melvyn Houser, County Aud	litor		_	

EXHIBIT A Legal Description 2024 RMP Housing Urban Renewal Area

Parcel 22047, a parcel of land located in part of the Northwest Quarter of the Northeast Quarter and in part of the Northeast Quarter and in part of the Southeast Quarter of the Northeast Quarter and in part of the Southwest Quarter of the Northeast Quarter, all in Section 30, Township 75 North, Range 42 West of the 5th P.M., Pottawattamie County, Iowa, more particularly described in Plat of Survey filed May 05, 2022 in Book 2022 at Page 06473;

AND

Parcel "F", a parcel of land located in part of the Northwest Quarter of the Northeast Quarter in Section 30, Township 75 North, Range 42 West of the 5th P.M., Pottawattamie County, Iowa, and in part of Lot 36, Cloverleaf Acres, Phase II, Pottawattamie County, Iowa, more particularly described in Plat of Survey filed November 12, 2015 in Book 2015 at Page 14876.

Discussion and/or decision to approve and sign Proclamation designating the week of April 14 – 20, 2024, National Public Safety Telecommunicators week.

Proclamation

National Public Safety Telecommunicators Week

April 14-20, 2024

Whereas emergencies that require police, fire or emergency medical services can occur at any time; and,

Whereas when an emergency occurs the prompt response of police officers, firefighters and paramedics is critical to the protection of life and preservation of property; and,

Whereas the safety of our police officers, firefighters and paramedics is dependent upon the quality and accuracy of information obtained from citizens who contact the Pottawattamie County, Iowa emergency communications center; and,

Whereas Public Safety Telecommunicators are the first and most critical contact our citizens have with emergency services; and,

Whereas Public Safety Telecommunicators are the single vital link for our police officers, firefighters and paramedics by monitoring their activities by radio, providing them information and ensuring their safety; and,

Whereas Public Safety Telecommunicators of the Pottawattamie County have contributed substantially to the apprehension of criminals, suppression of fires and treatment of patients; and,

Whereas each dispatcher has exhibited compassion, understanding and professionalism during the performance of their job in the past year;

Therefore Be It Resolved that the Pottawattamie Board of Supervisors declares the week of April 14 through 20, 2024, to be National Public Safety Telecommunicators Week in Pottawattamie, Iowa, in honor of the men and women whose diligence and professionalism keep our city and citizens safe.

Signed this 16th day of April, 2024

ROLL CALL VOTE

	AYE	NAY	ABSTAIN	ABSENT
Susan Miller, Chairperson	0	0	0	0
Scott Belt	0	0	0	0
Tim Wichman	0	0	0	0
Brian Shea	0	0	0	0
Jeff Jorgensen	0	0	0	0
ATTEST: Melvyn Houser, County Auditor			_	

Sam Arkfeld/Captain, Communications Center

Update on the 911 Center.

Debi Redmon/Supervisor, General Assistance

Discussion and/or decision to approve and authorize the Board Chairperson to sign Contract Number 24-09 for 2024 Pottawattamie County Housing Trust Fund Grant Agreement.

Contract Number: 24-09

2024 POTTAWATTAMIE COUNTY HOUSING TRUST FUND GRANT AGREEMENT

This Grant Agreement (Agreement) is made by and between **Pottawattamie County General Assistance** as Grantee and the **Pottawattamie County Housing Trust Fund, Inc.** (PottCoHTF) as Grantor.

WITNESSETH

WHEREAS, Grantee is qualified to receive a grant from the PottCoHTF to for the GAP Assistance Program (the Project) and has the necessary ability to manage and apply such funds to eligible costs for the affordable housing improvements to be implemented by the Grantee or its agents.

WHEREAS, PottCoHTF received 2024 funds distributed from the Local Housing Trust Fund Program (LHTF) administered by the Iowa Finance Authority (IFA) and desires to make an award to the Grantee in accordance with the purpose stated in the Grant Application submitted to the PottCoHTF which is hereby incorporated by reference and made a part hereof.

WHEREAS, Grantee agrees to accept the award and to comply with the policies, procedures and rules of the PottCoHTF included in this Agreement and all Exhibits and Attachments.

NOW, THEREFORE, in mutual consideration of the respective promises and benefits contained herein, the parties agree as follows:

Section 1. Grant Award and Project Description

This Project will involve tenant rental housing assistance for deposit, rent, and/or application fees. Detailed descriptions of the specific Project along with allowable costs appear in the Grantee's Grant Application. The Project budget includes PottCoHTF funding up to the grant award amount identified below to be disbursed in accordance with the program allowances outlined in the PottCoHTF Housing Assistance Plan (HAP). Grantee is responsible to cover any Project costs above the grant award.

Grant Award Date: February 13, 2024 Grant Award Amount: \$25,000.00

Agreement Effective Date: Upon Signature of Both Parties

Project Completion Date: November 30, 2025

The Grantee agrees to apply all grant proceeds to the approved tasks, work, services and other obligations as described in the Grantee's Grant Application resulting in the following services:

Approximate Number of Beneficiaries/Units Serving 0-30% Median Family Income (MFI) or Below: 10

Approximate Number of Beneficiaries/Units Serving 31-80% MFI or Below: 6

Approximate Number of All Beneficiaries/Units Served: 16

The most current MFI household income limits are attached herein as Exhibit B and are updated annually by the U.S. Department of Housing & Urban Development (HUD). The PottCoHTF administrator may provide updated income limits when they become effective; however, it is incumbent upon the Grantee to ensure that the most up-to-date HUD income limits are being utilized in their income certification process.

Section 2. Conditions of the Agreement

Funding awarded to the Grantee is subject to the following conditions in addition to those expressed in this Agreement:

- a. Assistance is limited to \$1,500 per household unless approved by PottCoHTF.
- b. All rental units occupied by tenants assisted under this agreement shall be registered and in compliance with applicable rental codes, if any.

- c. Prior to any payments to landlords, the Grantee shall verify that the rental unit is registered and compliant with applicable rental codes, if any.
- d. All payments qualifying for reimbursement hereunder shall be paid directly by the Grantee to the landlords on behalf of the qualified households.
- e. Affordability period shall be the date of reimbursement.

Section 3. Allowable Costs

The Grantee agrees that total allowable costs are those specified and approved in Section 2 hereof. Project costs other than those shown herein shall be allowed only by prior written approval of the PottCoHTF Board. No expenditures may be made prior to the date of the award as stated in Section 1 for the Project unless otherwise approved by the PottCoHTF Board. All Project expenditures shall be completed and a final Request for Disbursement shall be made by the project completion date as stated in Section 1 for the Project unless otherwise approved by the PottCoHTF Board.

Section 4. <u>Grantee Requests for Payment</u>

Disbursement of grant proceeds for the Project shall be subject to prior receipt by PottCoHTF of a Request for Disbursement form attached as Exhibit A. Invoices, bids, before and after photographs, payment documentation, as applicable, and beneficiary income certification corresponding to, supporting, and documenting the request must be included with the Request for Disbursement Form. Payments will be made within thirty (30) days of PottCoHTF approval of the Request for Disbursement Form and confirmation of compliance with this Agreement.

Section 5. Grantee Responsibilities

The Grantee agrees to satisfactorily perform the following affirmative requirements until the terms of the Agreement are fulfilled and this Agreement expires:

<u>LHTF Requirements</u> – The Grantee shall comply with the requirements of the LHTF Program and the PottCoHTF Housing Assistance Plan (HAP).

<u>Fair Housing</u> - The Grantee agrees to comply with the provisions of Section 16.9 of the Code of Iowa and Sections 216.8 and 216.8A of the Iowa Code and with the provisions of the Fair Housing Act, as amended.

Income Certification - The Grantee agrees to obtain demographic and financial information on assisted households to fulfill the intent of this Agreement and the PottCoHTF mission to develop and preserve affordable housing in Pottawattamie County. Grantee agrees to require and maintain income and asset documentation on all assisted households during the affordability period in accordance with the guidance below. In addition to the income certification, household information must include at least two sources for household income documentation from the following, as well as household asset documentation:

Household Information - Size, Composition, Students, or Program Application AND			
Household Income Documentation:	Household Asset Documentation:		
Employer documentation form;	1. 90 days bank statements		
2. Copy of recent tax forms;	2. < \$5,000 asset form		
3. Social Security award letter(s);			
4. At least 1 month of paystubs;			
5. Zero Income Form			

An income and asset verification form is attached as Exhibit C. Grantee is encouraged to utilize this form. PottCoHTF recognizes that Grantee may have other income reporting requirements and PottCoHTF reserves the right to approve alternative income and asset certification forms and procedures. Grantee agrees to examine income and asset documentation to ensure compliance with limitations of respective units and submit such documentation with pay requests. Income and asset certification must be completed no more than 180 days prior to the associated pay request.

<u>Procurement</u> - PottCoHTF requires that all grant recipients performing construction activities obtain at least two bids from qualified contractors prior to any work being commenced under the terms of this grant agreement. Grantee may choose to have the work done by either contractor; however, PottCoHTF reserves the right, in its sole discretion, to reimburse only the lesser amount of the two bids. PottCoHTF may waive this provision upon written request detailing the circumstances prior to commencement of the project.

<u>Reporting</u> - The Grantee agrees to submit reports and documents at such times and in such form as required by the PottCoHTF in accordance with the following schedule:

- a. <u>Request for Reimbursement Form</u>: Due for payment of Project expenses. See Section 3 herein for further details.
- b. <u>Final Performance and Budget Report</u>: PottCoHTF may request a final report outlining the activities completed and final budget expenditures. This may include photographs of the completed project(s).

The PottCoHTF reserves the right to require more frequent submission of reports or to require additional, special reports if PottCoHTF deems necessary. All reports should be submitted to:

Pottawattamie County Housing Trust Fund C/O: Metropolitan Area Planning Agency 2222 Cuming Street
Omaha, NE 68102

For additional information on the program or any of the forms, please contact the PottCoHTF administrator via telephone at: (402) 444-6866 ext. 3234 or via email at: bgrefe@mapacog.org.

Section 6. Grantee Security and Performance Standards

The Grantee certifies that it will satisfy all conditions of this Agreement. If applicable, the Grantee shall execute in favor of the PottCoHTF all security agreements, financing statements, mortgages, promissory notes, personal and/or corporate guarantees (hereafter, "Security Instruments") as applicable and required by the PottCoHTF. In the event that the Grantee does not satisfactorily comply as required in this Agreement and in accordance with the terms in the Grantee Grant Application, then the funds that are awarded through this Agreement may be disallowed and subject to return to PottCoHTF.

Section 7. <u>Grantee Accounts and Records</u>

The Grantee shall maintain books, records, documents and other evidence pertaining to all costs and expenses incurred and revenues received under and in connection with this Project and this Agreement to the extent and in such detail as will properly reflect all costs, direct and indirect, of personnel, materials, equipment, supplies, services and other costs and expenses of whatever nature for which payment is claimed under this Agreement.

All such accounts and records in the possession of the Grantee pertaining to this Agreement shall be retained by the Grantee for a period of three (3) years beginning with the date upon which the final report under this Agreement is approved. All records shall be retained beyond this three (3) year period if audit findings have not been resolved within that period.

Section 8. <u>Inspection and Audit of Grantee Records</u>

At any time during normal business hours and as frequently as is deemed necessary, the Grantee shall make available to the PottCoHTF for its examination, any and all of its records pertaining to all matters covered by this Agreement and permit these agencies to audit, examine, make excerpts or transcripts from such records, contracts, invoices, payrolls, personnel records and all other matters covered by this Agreement.

The PottCoHTF may require an independent audit of the Grantee's records be performed, at the Grantee's expense, in order to resolve any questions, claims or discrepancies.

Section 9. Withholding of Grant Funds

The PottCoHTF reserves the right to withhold disbursement of grant funds, or disburse less than the total award, until the conditions of the award letter have been fulfilled and the PottCoHTF has received any or all of the following:

- a. Grantee's satisfactory progress and performance of the Project;
- b. Required permits, licenses or approval actions by governmental agencies;
- c. Invoices, statements or equivalent documents; and
- d. Grantee's satisfactory submission of requisite reports.

Section 10. Reimbursement of Recovered Payments

In the event Grantee recovers payment of costs made on any project for which it receives grant proceeds from PottCoHTF, Grantee will remit a portion of the recovered funds to PottCoHTF. The recovered funds shall be split by PottCoHTF and Grantee in the same proportion as each party's funds were used in the Project. The provisions of this section (a) shall apply to funds recovered from payments made at any time after the effective date of the Agreement and (b) shall survive the expiration or earlier termination of the Agreement.

Section 11. Amendment of this Agreement

PottCoHTF or the Grantee may, during the duration of this Agreement, deem it necessary to make alterations to the provisions and conditions of this Agreement. Any changes to this Agreement which are approved in writing by the PottCoHTF and the Grantee shall be incorporated herein. The provisions of such amendment shall be in effect as of the date of such amendment unless otherwise specified within such amendment.

Section 12. <u>Agreement Coverage</u>

This Agreement and any referenced documents contain the entire Agreement between the parties. Any statement inducements or promises not contained herein shall not be binding upon the parties. The Grantee shall not assign this Agreement without prior written authorization from the PottCoHTF. If any of the provisions herein shall be in conflict with the laws of the State of Iowa or shall be declared to be invalid by any court of record in the State of Iowa, such invalidity shall be construed to effect only such portions of the Agreement and the remainder of the Agreement shall remain in effect and shall be construed as if such invalid or conflicting portion of the Agreement were not contained herein.

The Grantee agrees to not materially change the ownership, structure, or control of the Grantee affecting the Project, including but not limited to, entering into any merger or consolidation with any person, firm or corporation or permitting substantial distribution, liquidation or other disposal of Grantee assets directly associated with the Project. Changes in the Grantee ownership, structure or control which do not materially affect the Project shall require forty-five (45) days prior written notice to the PottCoHTF, but not written consent of the PottCoHTF. The materiality of the change and whether or not the change affects the Project shall be determined by the PottCoHTF.

Section 13. Representations

- a. This Agreement is considered legal, valid and binding obligations of the Grantee enforceable against the Grantee in accordance with their respective terms.
- b. The estimated Project cost is set forth in the Grantee's original application to the Grantor and no part of the proceeds will be used to finance ineligible costs, within the meaning of the rules.
- c. There is no litigation or proceeding pending, or to the knowledge of the Grantee, threatened against the Grantee affecting in any manner whatsoever the right of the Grantee to execute this Agreement or the other Agreements required to be executed by the Grantee under this Agreement, or the ability of the Grantee to comply with the Grantee's obligations contained herein or therein.

- d. The Grantee agrees that the Grantor shall have no responsibility nor incur any expense for maintenance or preservation of the Project or for the payments of any taxes, assessments, or other governmental charges assessed or levied with respect to the Project.
- e. The certifications and representations of the Grantee and other information contained in the Application were true and correct as of the date made and are true and correct on the date hereof, except as information in the Application may have been amended with the written approval of the Grantor.
- f. There has been no adverse change since the date of the Grantee's Grant Application in the financial condition, organization, operation, business prospects, fixed assets, or key personnel of the Grantee.
- g. No payment of any bonus or commission has been made by the Grantee for the purpose of obtaining approval of the Grantee's Grant Application, or has or will be made for the purpose of obtaining approval of applications for additional assistance, or other approval or concurrence of the Grantor required under this Agreement.
- h. No officer, member, consultant, or employee of the Grantor and no members of its board, and no other public official of the governing body of the locality in which the Project is located who exercises any functions or responsibilities in the review of approval of the Project has participated in any decisions relating to this Agreement which affect his/her personal interest or the interest of any corporation, partnership, or association in which he or she is directly or indirectly interested or has any personal or financial interest, direct or indirect, in the Agreement or the proceeds of the grant.

Section 14. Events of Default

The following events each constitute an Event of Default:

- a. Any representation or warranty made by the Grantee under or in connection with this agreement that shall prove to have been incorrect in any material respect when made and shall not be made good within thirty (30) days after notice thereof to the Grantee by the Grantor; or
- b. The Grantee shall fail to perform or observe any other term, covenant, or stipulation contained in this Agreement and any such failure shall remain unremedied for thirty (30) days after written notice thereof shall have been given to the Grantee by the Grantor.

Section 15. Remedies of Default

Under any occurrence of an Event of Default, the Grantor or its agent may:

- a. Make no further disbursements under the Grant, and/or
- b. Take whatever action at law or in equity may appear necessary or desirable to enforce performance and observance of any obligation, agreement or covenant of the Grantee under this Agreement.
- c. By written notice of the Grantee, demand repayment from the Grantee of all or a portion of amounts previously disbursed under the Grant, whereupon such amounts shall become due and payable.
- d. Take whatever action at law or in equity may appear necessary or desirable to enforce Grantee's obligation to repay all or a portion of the Grant proceeds and to recover Grant proceeds.

Section 16. Indemnity, Fees and Expenses

- a. Grantee will indemnify and hold harmless the Grantor and its officers and employees from and against any and all losses, by it or them while it or they are acting in good faith to carry out the transactions contemplated by the Agreement or to safeguard its or their interest or ascertain, determine or carry out its or their obligations under this Agreement, or any law or contract applicable to said transactions.
- b. Grantee will, upon demand, pay to the Grantor the amount of any and all reasonable expenses, including the reasonable fees and expenses of its attorneys, including the value of its connections with (i) the exercise or enforcement of any of the rights of the Grantor hereunder, (ii) the failure by the Grantee to perform or observe any the provisions hereof, and (iii) the recovery of any proceeds misappropriated by the Grantee.

The Grantee will also pay, upon demand by the Grantor, and other reasonable expenses of the Grantor related to the project or this financing (including reasonable attorney's fees) which are not otherwise expressly required to be paid by the Grantee under the terms of this Agreement.

- c. Grantee agrees to pay, as and if applicable, all appraisal fees, survey fees, recording fees, license and permit fees, insurance premiums, taxes, and assessments in connection with the Project.
- d. The Grantor and Grantee further agree that they are neither partners nor joint ventures with regard to the matters that are subject to this Agreement.

Section 17. Severability

If any provision of this Agreement shall be held or deemed to be or shall, in fact, be illegal, inoperative or unenforceable, the same shall not affect any other provisions herein contained or render the same invalid, inoperative, or unenforceable to any extent whatever.

Section 18. <u>Entire Agreement Statement</u>

This Contract contains the entire Agreement between the Grantor and Grantee for providing assistance. There are no other written or oral agreements, understandings, or contracts that shall take precedence over the items contained herein, unless they have been made part of this Agreement per Section 11.

Section 19. Grantor Recognition

The Grantee shall insure recognition of the role of the PottCoHTF in providing funding through this agreement. All activities, facilities and items utilized pursuant to this contract shall be prominently labeled as to funding source. In addition, the Grantee will include a reference to the support provided herein in customary press releases, signage, publications, and open house events associated with the Project.

Section 20. <u>Designation of Representatives</u>

Pottawattamie County Housing Trust Fund

The President of the Board of Directors of the PottCoHTF is the representative authorized to execute any changes in or to this Agreement. The Grantee's representative authorized to execute or negotiate any changes in or to this Agreement is noted below.

By:			
Dy.	Courtney Harter, Board President	Date	
Potta	wattamie County General Assistance		
Ву:	Susan Miller, Board of Supervisors Chairperson	Date	

Exhibit A – Sample Request for Reimbursement Form

*	#24-LHTF-14)				
Request for Disbursement					
Reimbursement Request #:					
Requesting Entity:					
Name of Organization:	Agency Contact #:				
Street Address:					
City/State/Zip:					
Project Name:					
Street Address:					
City/State/Zip:					
Financial Information:					
Total Grant Amount (Contract): \$ -					
Amount Previously Requested: \$ -					
Current Balance of Grant: \$ -					
Amount of Current Request: \$ -					
Beneficiary Information:	0-30% 31-80%				
# Units to be Assisted (Contract): 0	0 0				
# Units Previously Assisted: 0	0 0				
# Units Remaining to be Assisted: 0	0 0				
# Units Assisted by this Request: 0	0 0				
Dominal Association					
Required Attachments: (1) Proof of expense/appropriate invoice(s)					
(2) Cancelled agency/organization check(s)					
(3) Income verification documentation					
Signature	Date				
Print Name and Title					
PottCoHTF Office Use Only:	^				
IFA Grant Funds:	П				
PottCoHTF Funds:					
Total Funds Disbursed:	PottCoHTF				
Approved/Date:	Pottawattamie County Housing Trust Fund, Inc.				
Approved/Date:					

Exhibit B – Household Income Limits

2024 Adjusted HOME Income Limits Omaha-Council Bluffs, NE-IA MSA Effective date: April 1, 2024

INCOME	HOUSEHOLD SIZE							
CATEGORY	1	2	3	4	5	6	7	8
0-30%	\$23,000	\$26,300	\$29,600	\$32,850	\$36,580	\$41,960	\$47,340	\$52,720
31-80%	\$61,350	\$70,100	\$78,850	\$87,600	\$94,650	\$101,650	\$108,650	\$115,650

Available at: https://www.huduser.gov/portal/datasets/il.html

Exhibit C - Sample Household Income & Asset Verification Form

Grantee: [GRANTEE NAME] PottCoHTF Contract Number: [24-X				NCO	ME/AS	SET VERIF	FICATIO	N
	X] Name	of Gra	А					
PottCoHTF Contract Number: [24-X	X] Name	of Gra		ddress:	[STREE	T ADDRESS],	CITY NAM	IE], Iowa [ZIP]
		ol Gla	ntee Re	eviewer:	[REVIE	WER NAME]		
	PAR ²	Γ I – F	Recip	ient l	Data			
Address of Household Assisted	: [STREET AD	DRESS], [CITY	/ NAME], Iowa [Z	IP]		
Household Type		Rent			As	ssessed Valu	e/Purcha	se Price
Homeowner/Homebuyer								
Tenant								
	PART II –	Ноце	ehole	d Cor	nnasit	ion		
Name of Household Member	Relationship	Age	Sex			Marital Status	Disabled	F/T Student
1.	НОН							
2.								
3.								
<u>4.</u> 5.				-				
6.	1							
5				<u> </u>				
7.								
7. 8.								
Number of Persons in Household		Other fan	nily memb	per: C -Chi	ld: F -Foster	child: L-Live-in ca	retaker	
Number of Persons in Household Relationship: HOH-Head of Household; A-A Race: A-Asian; B-Black/African American; 0	dult co-occupant; O- -Caucasian; N-Nati	ve Americ	an; O-Oth	her <u>[</u>	Disabled & F	/T Student: Y-Yes	; N -No	
Number of Persons in Household Relationship: HOH-Head of Household; A-A	dult co-occupant; O- -Caucasian; N-Nati	ve Americ	an; O-Oth	her <u>[</u>	Disabled & F	/T Student: Y-Yes	; N -No	
Number of Persons in Household Relationship: HOH-Head of Household; A-A Race: A-Asian; B-Black/African American; G Ethnicity: H-Hispanic or Latino; N-Not Hispa	dult co-occupant; O- -Caucasian; N-Nati	ve Americ I <u>Status</u> :	an; O -Oth S -Single;	her <u>[</u> M-Marrie	Disabled & F ed; D -Divorc	F/T Student: Y-Yes ed; W-Widowed; O	; N -No	
Number of Persons in Household Relationship: HOH-Head of Household; A-A Race: A-Asian; B-Black/African American; G Ethnicity: H-Hispanic or Latino; N-Not Hispa	dult co-occupant; O- -Caucasian; N-Nati nic or Latino <u>Marita</u>	ve Americ <u>Il Status</u> : I ntici	an; 0 -Oti s -Single;	her <u>[</u> M-Marrie	Disabled & F ed; D-Divorc ual Inc	F/T Student: Y-Yes ed; W-Widowed; O	; N -No -Other	Other Income
Number of Persons in Household Relationship: HOH-Head of Household; A-A Race: A-Asian; B-Black/African American; G Ethnicity: H-Hispanic or Latino; N-Not Hispa	dult co-occupant; O- Caucasian; N-Natinic or Latino Marita	ve Americ <u>Il Status</u> : I ntici	an; 0 -Oti s -Single;	her <u>[</u> M-Marrie	Disabled & F ed; D-Divorc ual Inc	F/T Student: Y-Yes ed; W-Widowed; O	; N -No -Other	Other Income
Number of Persons in Household Relationship: HOH-Head of Household; A-A Race: A-Asian; B-Black/African American; G Ethnicity: H-Hispanic or Latino; N-Not Hispa	dult co-occupant; O- Caucasian; N-Natinic or Latino Marita	ve Americ <u>Il Status</u> : I ntici	an; 0 -Oti s -Single;	her <u>[</u> M-Marrie	Disabled & F ed; D-Divorc ual Inc	F/T Student: Y-Yes ed; W-Widowed; O	; N -No -Other	Other Income
Number of Persons in Household Relationship: HOH-Head of Household; A-A Race: A-Asian; B-Black/African American; G Ethnicity: H-Hispanic or Latino; N-Not Hispa	dult co-occupant; O- Caucasian; N-Natinic or Latino Marita	ve Americ <u>Il Status</u> : I ntici	an; 0 -Oti s -Single;	her <u>[</u> M-Marrie	Disabled & F ed; D-Divorc ual Inc	F/T Student: Y-Yes ed; W-Widowed; O	; N -No -Other	Other Income
Number of Persons in Household Relationship: HOH-Head of Household; A-A Race: A-Asian; B-Black/African American; G Ethnicity: H-Hispanic or Latino; N-Not Hispa	dult co-occupant; O-Caucasian; N-Natinic or Latino Marita PART III — A Employment	ve Americ <u>Il Status</u> : I ntici	an; 0 -Oti s -Single;	her <u>[</u> M-Marrie	Disabled & Fed; D-Divorce Ual Inconsions	COME Public Ass	; N-No -Other	Other Income
Number of Persons in Household Relationship: HOH-Head of Household; A-A Race: A-Asian; B-Black/African American; C Ethnicity: H-Hispanic or Latino; N-Not Hispa Name(s) of Household Member(s)	dult co-occupant; O-Caucasian; N-Natinic or Latino Marita PART III — A Employment	ve Americ <u>Il Status</u> : I ntici	san; 0-Ott S-Single; Dated Ben	her <u>[</u> M-Marrie	Disabled & Fed; D-Divorce Ual Inconsions	COME Public Ass	; N -No -Other	
Number of Persons in Household Relationship: HOH-Head of Household; A-A Race: A-Asian; B-Black/African American; C Ethnicity: H-Hispanic or Latino; N-Not Hispa Name(s) of Household Member(s)	dult co-occupant; O-Caucasian; N-Natinic or Latino Marita PART III — A Employment	ve Americi Il Status: Intici Wages	ean; o-Oti s-Single; Oated Ben	her <u>[</u> M-Marrie	Disabled & F Universely to the state of the	COME Public Ass \$ otal Income:	; N-No -Other	\$ -
Number of Persons in Household Relationship: HOH-Head of Household; A-A Race: A-Asian; B-Black/African American; G Ethnicity: H-Hispanic or Latino; N-Not Hispa Rame(s) of Household Member(s) Subtota	dult co-occupant; O-Caucasian; N-Natinic or Latino Marita ART III — A Employment S \$	we Americal Status: Inticial Wages	pated Ben \$	her [M-Marrie	Ual Inconsions - To	CT Student: Y-Yes ed; W-Widowed; O COME Public Ass \$ otal Income:	istance	\$ -
Number of Persons in Household Relationship: HOH-Head of Household; A-A Race: A-Asian; B-Black/African American; C Ethnicity: H-Hispanic or Latino; N-Not Hispa Rame(s) of Household Member(s)	dult co-occupant; O-Caucasian; N-Natinic or Latino Marita PART III — A Employment	we Americal Status: Inticial Wages	pated Ben \$	her [M-Marrie	Disabled & F Universely to the state of the	CT Student: Y-Yes ed; W-Widowed; O COME Public Ass \$ otal Income:	; N-No -Other	\$ -
Number of Persons in Household Relationship: HOH-Head of Household; A-A Race: A-Asian; B-Black/African American; G Ethnicity: H-Hispanic or Latino; N-Not Hispa Rame(s) of Household Member(s) Subtota	dult co-occupant; O-Caucasian; N-Natinic or Latino Marita ART III — A Employment S \$	we Americal Status: Inticial Wages	pated Ben \$	her [M-Marrie	Ual Inconsions - To	CT Student: Y-Yes ed; W-Widowed; O COME Public Ass \$ otal Income:	istance	\$ -
Number of Persons in Household Relationship: HOH-Head of Household; A-A Race: A-Asian; B-Black/African American; G Ethnicity: H-Hispanic or Latino; N-Not Hispa Name(s) of Household Member(s) Subtota	dult co-occupant; O-Caucasian; N-Natinic or Latino Marita ART III — A Employment S \$	we Americal Status: Inticial Wages	pated Ben \$	her [M-Marrie	Ual Inconsions - To	CT Student: Y-Yes ed; W-Widowed; O COME Public Ass \$ otal Income:	istance	\$ -
Number of Persons in Household Relationship: HOH-Head of Household; A-A Race: A-Asian; B-Black/African American; G Ethnicity: H-Hispanic or Latino; N-Not Hispa Name(s) of Household Member(s) Subtota	dult co-occupant; O-Caucasian; N-Natinic or Latino Marita ART III — A Employment S \$	we Americal Status: Inticial Wages	pated Ben \$	her [M-Marrie	Ual Inconsions - To	CT Student: Y-Yes ed; W-Widowed; O COME Public Ass \$ otal Income:	istance	\$ -

- FAILT V	 Required Attach 	ommento
At least two (2) checking/savings acc	count statements <u>no c</u>	older than six (6) months
At least two (2) payroll stubs Pension/Retirement Plan Document	ation	
Social Security Income Statement	20011	
Social Security Disability Income Sta	itement	
Other information as relevant		
PART VI – House	hold Certificatio	on and Signatures
The information on this form will be used to de set forth in Parts II and III acceptable verificati perjury, I/we certify that the information preser knowledge and belief.	ion of household size a	and anticipated income. Under penalties of
Signature	Date	-
Signature	Date	-
PART VII. Dot	ermination of Inc	como Eligibility
	npleted by Grantee / P	
Number of Persons in Household for Part II:		=
Total Annual Income from All Sources:		
	8	-
Does Income Verification Support the Stated I	Household Income?	YesNo
Household meets income limit at (check one)	< 30%	
	31-50%	
	51-80%	
Other Notes/Comments:	> 80%	
Other Notes/Comments.		
Grantee Signature	 Date	-
Grantee Signature	Date	-

2023 General Assistance Review

Assistance that has been approved

Information in this report was compiled through the CSN program utilized by General Assistance (GA). Between January 1, 2023, and Dec. 31, 2023, there were 256 assistance payments for clients. These funds assisted 157 individuals through the various General Assistance programs. There were 82 One Time Assistance approvals for rent and/or utilities; 42 GAP Assistance (for deposits/1st month's rent); 3 Back to Work program for rent; 24 Interim Disability cases; and 6 Funeral Assistance. The Interim Disability cases are ongoing monthly assistance for rent/utilities while the person is pending for Social Security. Prior year assistance had a total of 320 assistance payments for a total of 109 clients involving 41 approvals for the One Time Assistance, 28 for the GAP, 3 for the Back to Work, 34 for the Interim Disability program, and 3 Funeral Assistance.

The unique client number is different due to various reasons. The primary reason is due to a client of the Interim Disability program receiving ongoing assistance. In addition, a client may qualify for two different programs or may qualify for two different types of assistance such example rent & utilities. The Interim Disability and from the GAP program are the only two programs in which a client can utilize another program. For the 1x assistance and Back to Work program a client can only utilize once program, once per year with the contingency of repayment or good faith effort of repayment.

General Assistance Funds	2023	2022
Interim Disability	24	34
1x Assistance	82	41
GAP	42	28
Back to Work	3	3
<u>Funeral</u>	6	3
Total Clients payments	157	109

General Assistance Utilized	2023	2022	2021	2020	2019
Total Client Unit Assistance	256	320	243	307	347
Unique Clients	153	100	66	73	79
Total Client Services Paid	\$108.946	\$97.679	\$76,373	\$79.662	\$89.280

Reimbursements

Reimbursements are obtained through three sources: Social Security, Pottawattamie County Housing Trust (PCHTF) by the GAP (deposit/1st month's rent) Assistance grant or though client repayment. The funds repaid by Social Security occurred through the Interim Disability program, which as noted previously is ongoing assistance provided while a person is pending for Social Security benefits. The amount and timeframe of the repayment various based on how long the client was on the program and the amount of assistance that was provided. GA has obtained a grant from the Pottawattamie County Housing Trust Fund each year since April 2020. This grant provides a much needed avenue for persons needing housing stability. The reimbursement through the PCHTF occurs approximately quarterly and

the amount is based on various funds provided. Repayment by clients is not a frequent occurrence. The repayment schedule is established with the client at time of approval of funds with the understanding that it is not meant to be a financial strain for them. Many individuals do not repay but if additional assistance is requested by a client who has not repaid/good faith effort payment then they are informed of the previous amount provided and of the reimbursement policy and hence do not qualify for additional assistance. There was a much higher repayment by clients in 2023 compared to prior years (except 2019).

Reimbursement	2023	2022	2021	2020	2019
Social Security	\$10,401(6)	\$5,425 (2)	\$19,238 (10)	\$7,838 (6)	\$76,610 (16)
PCHTF	\$24,917	\$12,887	\$19,227	\$7,749	NA
Client repayment	\$2,045	\$728	\$1,037	\$1,177	\$2,505
Total Reimbursements	s \$37,364	\$19,040	\$39,502	\$16,765	\$79,115

Inquiries for Assistance

Information in this report was obtained from the Prescreen forms accumulated from January 1, 2023 to December 31, 2023. These forms do not get entered into CSN system. Applicants that had been approved for assistance are not counted in these stats and would be in the CSN system. Prescreen forms are obtained through phone calls, walk-in applicants or via the GA website. Prescreens are completed to acquire information to determine eligibility. The number of phone calls is significantly higher than the prescreen number because many calls are fielded without the need of the prescreen form due to the person only needing resource information or needing non-GA items such as hotel, storage units, etc. The tally of calls also accounts for returned phone calls from current GA clients, calls from landlords, essentially any calls pertaining GA. Walk-in applicants account for people literally walking into the office to complete or else being referred by their service coordinator/case manager.

General Assistance Inquiries	2023	2022	2021	2020	2019
Phone calls	1429	1438	976	1,259	1,835
Prescreens	559	425	311	420	408
Walk-in inquires	73	50	25	27	40
Online prescreen applications	264	231	182	119	NA
Total Prescreens completed	896	706	518	541	408

Prescreens numbers have increased dramatically from 2021 and again from 2022. The utilization of the online application has increased steadily since this application option began. The number of walk-in inquiries or referrals from outside entities is the highest since beginning the tracking.

Pottawattamie County Website

In August 2020, the Pottawattamie County website was revamped to include the ability to complete a GA prescreen request for assistance. A report is obtained that provides the number of views on the website. The page views of the GA site from Aug. – Dec. 2020 was 3,570. In 2021, the total page views to the site were 6,902. The average number of views on this site was 575 per month in 2021. In 2022,

the total page views to the General Assistance site were 7,661, with an average of 638 per month. In 2023, the tracking site had modifications and unfortunately the complete list of reports was not received, missing May & June 2023. For reports received in 2023, there were 4,719 total page views with an average of 471 per month. Please note that these results are slightly skewed due to missing 2 months.

Demographic Breakdown of Inquiries

Various demographics, include household size, residence location, income source and age of head of household are obtained. A side-by-side comparison of various data from 2019 to 2023 is provided.

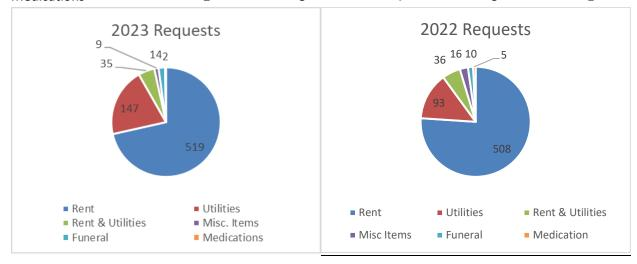
Total Pre-Screens	896	700	518	541	408
Applicant's Reported Address	2023	2022	2021	2020	2019
Council Bluffs	632	556	323	381	355
Out of Pottawattamie County	32	33	21	15	13
Carter Lake	21	20	26	18	19
Crescent	5	2	1	0	1
Oakland	4	5	6	1	1
Avoca	2	5	3	0	3
Neola	2	1	0	1	1
Walnut	1	5	0	1	3
Treynor	1	1	1	0	2
Macedonia	1	1	0	0	0
Hancock	1	1	0	0	0
Underwood	1	0	2	2	2
Honey Creek	1	0	0	0	0
Carson	0	5	1	0	2
Minden	0	1	0	0	2
McClelland	0	1	0	0	0
Lewis	0	0	0	1	2
Elliott	0	0	0	1	2

Total Pre-Screens	896	700	518	541	408
Household Size:	2023	2022	2021	2020	2019
One person	249	228	214	225	202
Two People	157	134	116	82	70
Three People	122	96	70	63	72
Four People	63	69	44	35	32
Five or more	58	44	27	17	32

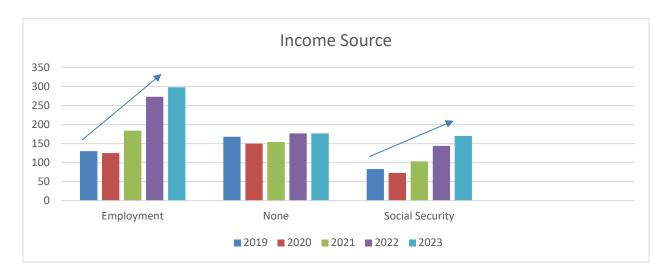
Total Pre-Screens	896	700	518	541	408
Age Range:	2023	2022	2021	2020	2019
18-24	50	71	45	31	32
25-34	189	173	124	105	92
35-44	151	137	93	99	95
45-54	115	106	84	75	91
55-64	101	86	61	36	38
65+	31	20	17	7	14

The totals in the following section may not equal the number of prescreens reviews as they are counted in two areas if more than one need is identified. An example is that a person may request assistance with rent and with paying for a storage unit. This would fit in the category of Rental and Miscellaneous. Another example for income would be that the household has income from employment as well as Social Security so both of those areas are identified.

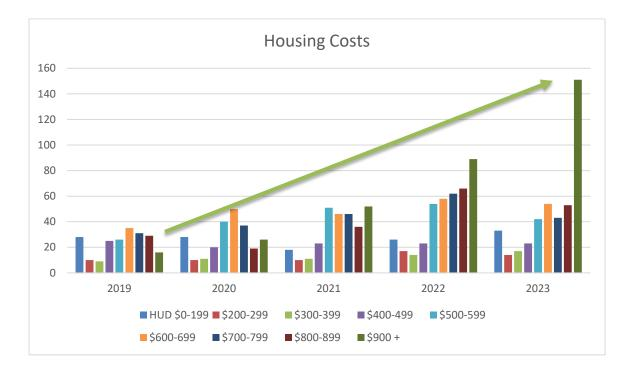
Assistance Requested:	2023	2022	2021	2020	2019
Rental	519	508	363	302	252
Utilities	147	93	91	79	123
Rent and Utilities	35	36	19	34	48
Funeral assistance	14	10	11	6	1
Miscellaneous items	9	16	2	2	4
Medications	2	5	4	3	1



Reported Income Source:	2023	2022	2021	2020	2019
Employment	298	273	184	125	130
None	177	177	154	150	168
Social Security	170	144	103	73	83
Child Support/Alimony	35	32	17	12	18
Unemployment	12	4	14	27	7
FIP	9	13	9	16	17
Veteran's Benefits	2	3	0	1	4
Workman's comp	1	1	1	0	0
Adoption Subsidy	0	2	0	0	0
Plasma	0	1	0	0	1



Monthly Rental Amount:	2023	2022	2021	2020	2019
HUD and/or \$0 - 199	33	26	18	28	28
\$200 - 299	14	17	10	11	10
\$300 - 399	17	14	11	11	9
\$400 - 499	23	23	23	20	25
\$500 - 599	42	54	51	42	26
\$600 - 699	54	58	46	50	35
\$700 - 799	43	62	46	37	31
\$800 - 899	53	66	36	19	29
\$900 +	151	89	52	26	16
Homeless	43	52	31	51	29
Mortgage	11	12	9	2	10
Friends/Family	11	16	-	-	-
Correctional Facility	0	1	-	-	-



Points of Interest Regarding Demographics:

The number of prescreens received increased significantly while the total number of callers remained relatively the same. This could signify that more people were calling for financial assistance versus just information, but these calls could have been from current clients or landlords as well. The number of people requesting utility assistance increased significantly since last year. Rental requests remained about the same. The majority of households were single family residing in Council Bluffs although the households reporting with 3 people had the biggest gain. All age ranges had respective increase of requests, except for those 18-24, which had 21 less requests.

A positive note is for the second year, employment is the leading their source of income over no income. It has been a steady increase in the number of households with employment as an income source. The number of households receiving Social Security also had a steady increase the past several years.

The number of households utilizing HUD/Subsidized Housing and seeking assistance increased slightly. The highest reported amount of rent paid by households was in the \$900+ price range. This is the second year being the most reported rent amount. Next year's tracking will include additional breakdown amounts since the amounts over \$900 tend to vary, many though were around \$1200. Compared with 5 years ago, the reported income for the majority of households was in the \$600-\$699 range. Unfortunately, the increase in rent prices has been found to be fueled by the lack of affordable housing. The number of persons requesting mortgage assistance remained the same but unfortunately no mortgage assistance is provided by General Assistance.

<u>Denial Explanation and Summary (see chart next page)</u>

During the prescreen application review process, the applicant is questioned on whether they have attempted to contact the other assistance agencies. The reason for this inquiry is that GA is meant to be the agency of last resort due to County tax monies being used to support the program. If the applicant has not tried to contact or follow through with a call to the other agencies their information is obtained and told that they can call back if the other agencies are not able to assist (if they otherwise meet qualification requirements). There are 8 other agencies in Pottawattamie County that provide rental/utility assistance. It is hopeful that those that did not call back for follow up appointments with GA were able to handle their bill either on their own or through other agencies. There were 408 cases that no return call from the client occurred this past year compared to 391 the year prior. 29 cases were referred to other agencies that have programs that the person should be able to utilize. The bulk of these cases would qualify for the programs such as FIP, LIHEAP or VA.

To be eligible for the One Time Assistance program, the monthly net household has to be below the 100% Federal Poverty Guideline. The only costs that are excluded from the income total are for any medication, medical copay and medical costs that the applicant paid during the past month. There were 104 requests for assistance that were over the income guideline amount. This is significantly increased since 2020. It should be noted that this past year more household reported employment as an income source.

There were 18 requests for items that GA does not provide assistance, which includes: mortgages, car registration/plates, home repairs, hotel, car repair, a travel trailer, and medical treatment or supplies. This number is reduced from the prior year of 24 requests.

There were 30 no shows for appointment this year, which is a slight increase from the prior year of 23. There was an increase for the denial reason of being fired or quitting a job from 16 cases to 26 cases. This denial reason is due to the person voluntarily placing themselves in a situation in which they need assistance or have caused the income loss. The only exception is if there is medical certification that they had to leave the job or if worker's comp deems the firing inappropriate.

There were 39 cases this past year that requested assistance even though they did not live in Pottawattamie County. This is an increase from all prior years. GA is only able to provide help if a person is a citizen of the United States or have established permanent legal residence (not green card status) or authorized refugee/asylee. There were 5 cases this year, which is a decline from past 2 years. The number of denials based on the person being a student was higher than the past 2 years, with 10 requests. The reason a person is denied due to being a student is that they could access loans for the cost-of-living expense and that they are voluntarily taking themselves out of the job market in which if they were employed then they could pay their bills. There were 10 cases of denial that were due to budgeting issues. This is primarily for the 1x assistance program in which it has to be fairly certain that the person will be able to pay their rent on their own the next month. The program is meant for situations that the person did not foresee or control so in cases in which a person used their money to buy Christmas presents or used their money for fees/fines then the do not qualify. It would be a matter of a person budgeting their basic needs, i.e. rent/utilities first then make their budgeting determinations afterwards.

The denials for cremation/funeral assistance remained steady at 10. Policy indicates that the person has to be homeless indigent prior to passing away. Often the calls for the deceased revealed that the person was living in their own home, with family members or in a nursing home, all of which would not place them in the indigent category. The family member is given contact information for local funeral homes that work with family's budget and also suggested to start a memorial fund.

Denial Reason	2023	2022	2021	2020	2019
Client Inaction	408	391	330	201	178
Over Income	104	77	41	36	43
Eligible for other programs (FIP, LIHEAP, VA)	29	58	17	33	33
Resides outside Pottawattamie County	39	32	24	17	13
COVID related	0	27	9	47	NA
Requested item not paid by GA	18	24	11	2	16
No Show for appointment with GA	30	23	8	19	23
Quit/Fired from job	26	16	10	9	20
Receives FIP Benefits	NA	12	11	15	17
Not indigent (cremation)	10	10	11	1	1
Not US Citizen	5	10	9	1	3
Applicant otherwise paid bill – no need	12	10	3	12	9
Prior assistance by GA not repaid	15	6	5	5	18
Student	10	5	3	9	12
Budgeting issues	10	4	7	11	5
Didn't follow through with requested info	8	4	3	12	8
Past Due Bill/Disconnected	4	1	0	2	4
Pays rent to family member	3	0	0	0	2
Deposit/1st month's rent requested	NA	NA	NA	12	50

Final Summary and Recommendations for Future Policy Development

A review of the reasons for denial of General Assistance complies with the Pottawattamie County Policy Manual, which provides detailed parameters for assistance. The Pottawattamie County General Assistance Manual was updated in June 2023. No changes are being recommended at this time. Thank you for reviewing this report.

Respectfully Submitted,

Debi Redman

Debi Redmon, MPA

Pottawattamie County General Assistance Supervisor

John Rasmussen/Engineer

Discussion and/or decision to approve Iowa DOT Funding Agreement 4-24-Raise-005 in the amount of \$4,900,000 for project HDP-7830(601)—68-78.

IOWA DEPARTMENT OF TRANSPORTATION Federal-aid Agreement for a RAISE Discretionary Project

RECIPIENT: Pottawattamie County

Project No.: HDP-7830(601)--6B-78

Iowa DOT Agreement No.: 4-24-RAISE-005

CFDA No. and Title:

20.933 National Infrastructure Investments (RAISE)

This is an agreement between Pottawattamie County, lowa (hereinafter referred to as the RECIPIENT) and the lowa Department of Transportation (hereinafter referred to as the DEPARTMENT). Iowa Code Sections 306A.7 and 307.44 provide for the RECIPIENT and the DEPARTMENT to enter into agreements with each other for the purpose of financing transportation improvement projects on streets and highways in Iowa with Federal funds.

The RECIPIENT has received Federal funding from the United States Department of Transportation (US DOT) through the Infrastructure Investment and Jobs Act (Pub. L. 117-58, November 15, 2021) (FY 2023 Rebuilding American Infrastructure with Sustainability and Equity, hereinafter referred to as RAISE), regarding National Infrastructure Investments. RAISE funds are available to provide financial assistance for surface transportation infrastructure projects that will have a significant local or regional impact.

Additionally, this is an agreement between the City of Underwood, Iowa (hereinafter referred to as the CITY) and Pottawattamie County, Iowa (hereinafter referred to as the COUNTY) and the Iowa Department of Transportation (hereinafter referred to as the DEPARTMENT), for funding through the City Bridge Construction Program under Iowa Code Section 312.2 (12)(b) and 761 Iowa Administrative Code (IAC) Chapter 160. The COUNTY shall be referred to as the RECIPIENT and the CITY shall be the SUB-RECIPIENT).

The RECIPIENT, the CITY, and the DEPARTMENT previously entered into the following agreement for the above referenced project, project number BRS-7830(601)--60-78: Agreement No. 4-22-HBP-026 for development and construction of the below described project was executed by the CITY, the RECIPIENT, and the DEPARTMENT on November 15, 2022, November 22, 2022 and November 28, 2022, respectively. This agreement RESCINDS the original fully executed agreement 4-22-HBP-026 dated November 28, 2022. The original Project Number BRS-7830(601)--60-78 has been RESCINDED and replaced with HDP-7830(601)--6B-78.

Pursuant to the terms of this agreement, applicable statutes, and administrative rules, the DEPARTMENT agrees to provide RAISE funding to the RECIPIENT for the authorized and approved costs for eligible items associated with the project.

Under this agreement, the parties further agree as follows:

- 1. The RECIPIENT shall be the lead local governmental agency for carrying out the provisions of this agreement.
- 2. All notices required under this agreement shall be made in writing to the appropriate contact person. The DEPARTMENT's contact person will be the Local Systems Project Development Engineer, Jenifer Bates, and the Western Region Local Systems Field Engineer, Zachary A. Gunsolley. The RECIPIENT's contact person shall be the County Engineer, John Rasmussen.
- 3. The RECIPIENT shall be responsible for the development and completion of the following described RAISE project:

A. FHWA Structure Number: 288730

B. Location: Magnolia Road over Mosquito Creek

C. Preliminary Estimated Total Cost: \$5,500,000

4. Eligible project activities will be limited to construction costs.

- 5. Costs associated with work outside the eligible project construction limits, routine maintenance activities, operations, and monitoring expenses are not eligible. In addition, administrative costs, engineering, inspection, legal, right of way, utility relocations, activities necessary to comply with Federal and State environmental or permit requirements, and fees or interest associated with bonds or loans are not eligible.
- 6. The RECIPIENT shall receive reimbursement for costs of authorized and approved eligible project activities from RAISE funds. The portion of the project costs reimbursed by RAISE funds shall be limited to a maximum of either 80 percent of eligible costs or the amount of \$4,400,000, for construction work.
- 7. 100% of the eligible project construction costs incurred after the effective date of this agreement shall be paid from the City Bridge Construction Fund up to a maximum of \$500,000, unless the RECIPIENT receives written notice from the DEPARTMENT that this amount may be exceeded. If at any time during the development or construction of the project, the estimated eligible costs exceed the preliminary estimate contained herein, the increased costs must be approved by the DEPARTMENT prior to incurring such costs and are dependent on available funding. In no case will the reimbursed amount exceed \$500,000. The RECIPIENT shall pay 100% of the non-eligible project costs. Costs are considered incurred when the RECIPIENT has an obligation to pay. Reimbursed costs will be limited to state funds that are made available to cities through the County and City Bridge Construction Funds outlined in 761 lowa Administrative Code, Chapter 160.
- 8. The RECIPIENT shall pay for all project costs not reimbursed with RAISE or City State Bridge funds.
- 9. If the project described in herein drops out of the MAPA Rural Transportation Planning Affiliation current TIP or the approved current STIP prior to obligation of Federal funds, and the RECIPIENT fails to reprogram the project in the appropriate TIP and STIP, this agreement shall become null and void. All funds shall be obligated by August 1, 2027. Claims for reimbursement shall be submitted by August 1, 2032, or the amount not paid will be de-obligated by September 30, 2032.
- 10. The RECIPIENT shall let the project for bids through the DEPARTMENT.
- 11. If any part of this agreement is found to be void and unenforceable, the remaining provisions of this agreement shall remain in effect.
- 12. It is the intent of all parties that no third-party beneficiaries be created by this agreement.
- 13. This agreement and the attached Exhibit 1 constitute the entire agreement between the DEPARTMENT and the RECIPIENT concerning this project. Representations made before the signing of this agreement are not binding, and neither party has relied upon conflicting representations in entering into this agreement. Any change or alteration to the terms of this agreement shall be made in the form of an addendum to this agreement. The addendum shall become effective only upon written approval of the DEPARTMENT and the RECIPIENT.

IN WITNESS WHEREOF, each of the parties hereto has executed this Agreement as of the date shown opposite its signature below.

	City Signature	e Block	
City: Underwood			
By:(name)	Date	,	
Title			
l,	, ce	ertify that I am the Clerk of the	
city, and that		, who signed said	
Agreement for and on behalf of the city	was authorized to ex	ecute the same by virtue of a	
formal Resolution passed and adopted	by the city, on the	day of	
Signed			
City Clerk of Underwood, Iowa			
Date,			
	County Signatu	ure Block	
This agreement was approved by officia	al action of the Pottaw	wattamie County Board of Supervisors in officia	al
session on theday of		, 20	
County Auditor	Chair, (County Board of Supervisors	
IOWA DEPARTMENT OF TRANSPOR' Transportation Development Division	TATION		
ByZachary A. Gunsolley, P.E. Local Systems Field Engineer Western Region	Date	, 20	

EXHIBIT 1

General Agreement Provisions for use of Federal Highway Funds on Non-primary Projects

Unless otherwise specified in this agreement, the RECIPIENT shall be responsible for the following:

1. General Requirements.

- a. The RECIPIENT shall take the necessary actions to comply with applicable State and Federal laws and regulations. To assist the RECIPIENT, the DEPARTMENT has provided guidance in the Federal-aid Project Development Guide (Guide) and the Instructional Memorandums to Local Public Agencies (I.M.s) that are referenced by the Guide. Both are available on-line at: https://www.iowadot.gov/local_systems/publications/im/lpa_ims.htm. The RECIPIENT shall follow the applicable procedures and guidelines contained in the Guide and I.M.s in effect at the time project activities are conducted.
- b. In accordance with Title VI of the Civil Rights Act of 1964 and associated subsequent nondiscrimination laws, regulations, and executive orders, the RECIPIENT shall not discriminate against any person on the basis of race, color, national origin, sex, age, or disability. In accordance with Iowa Code Chapter 216, the RECIPIENT shall not discriminate against any person on the basis of race, color, creed, age, sex, sexual orientation, gender identity, national origin, religion, pregnancy, or disability. The RECIPIENT agrees to comply with the requirements outlined in I.M. 1.070, Title VI and Nondiscrimination Requirements, which includes the requirement to provide a copy of the Subrecipient's Title VI Plan or Agreement and Standard DOT Title VI Assurances to the Department.
- c. The RECIPIENT shall comply with the requirements of Title II of the Americans with Disabilities Act of 1990 (ADA), Section 504 of the Rehabilitation Act of 1973 (Section 504), the associated Code of Federal Regulations (CFR) that implement these laws, and the guidance provided in L.M. 1.080, ADA Requirements. When bicycle and/or pedestrian facilities are constructed, reconstructed, or altered, the RECIPIENT shall make such facilities compliant with the ADA and Section 504, which includes following the requirements set forth in Chapter 12A for sidewalks and Chapter 12B for Bicycle Facilities of the Iowa DOT Design Manual.
- d. To the extent allowable by law, the RECIPIENT agrees to indemnify, defend, and hold the DEPARTMENT harmless from any claim, action or liability arising out of the design, construction, maintenance, placement of traffic control devices, inspection, or use of this project. This agreement to indemnify, defend, and hold harmless applies to all aspects of the DEPARTMENT's application review and approval process, plan and construction reviews, and funding participation.
- e. As required by the 2 CFR 200.501 "Audit Requirements," a non-Federal entity expending \$750,000 or more in Federal awards in a year shall have a single or program-specific audit conducted for that year in accordance with the provision of that part. Auditee responsibilities are addressed in Subpart F of 2 CFR 200. The Federal funds provided by this agreement shall be reported on the appropriate Schedule of Expenditures of Federal Awards (SEFA) using the Catalog of Federal Domestic Assistance (CFDA) number and title as shown on the first page of this agreement. If the RECIPIENT will pay initial project costs and request reimbursement from the DEPARTMENT, the RECIPIENT shall report this project on its SEFA. If the DEPARTMENT will pay initial project costs and then credit those accounts from which initial costs were paid, the DEPARTMENT will report this project on its SEFA. In this case, the RECIPIENT shall not report this project on its SEFA.
- f. The RECIPIENT shall supply the DEPARTMENT with all information required by the Federal Funding Accountability and Transparency Act of 2006 and 2 CFR Part 170.
- g. The RECIPIENT shall comply with the following Disadvantaged Business Enterprise (DBE) requirements:
 - i. The RECIPIENT shall not discriminate on the basis of race, color, national origin, or sex in the award and performance of any DOT-assisted contract or in the administration of its DBE program or the requirements of 49 CFR Part 26. The RECIPIENT shall take all necessary and reasonable steps under 49 CFR Part 26 to ensure nondiscrimination in the award and administration of DOT-assisted contracts.
 - ii. The RECIPIENT shall comply with the requirements of I.M. 5.010, DBE Guidelines.

- iii. The DEPARTMENT's DBE program, as required by 49 CFR Part 26 and as approved by the Federal Highway Administration (FHWA), is incorporated by reference in this agreement. Implementation of this program is a legal obligation and failure to carry out its terms shall be treated as a violation of this agreement. Upon notification to the RECIPIENT of its failure to carry out its approved program, the DEPARTMENT may impose sanctions as provided for under Part 26 and may, in appropriate cases, refer the matter for enforcement under 18 U.S.C. 1001 and the Program Fraud Civil Remedies Act of 1986 (31 U.S.C. 3801 et seq.).
- h. Termination of funds. Notwithstanding anything in this agreement to the contrary, and subject to the limitations set forth below, the DEPARTMENT shall have the right to terminate this agreement without penalty and without any advance notice as a result of any of the following: 1) The Federal government, legislature or governor fail in the sole opinion of the DEPARTMENT to appropriate funds sufficient to allow the DEPARTMENT to either meet its obligations under this agreement or to operate as required and to fulfill its obligations under this agreement; or 2) If funds are de-appropriated, reduced, not allocated, or receipt of funds is delayed, or if any funds or revenues needed by the DEPARTMENT to make any payment hereunder are insufficient or unavailable for any other reason as determined by the DEPARTMENT in its sole discretion; or 3) If the DEPARTMENT's authorization to conduct its business or engage in activities or operations related to the subject matter of this agreement is withdrawn or materially altered or modified. The DEPARTMENT shall provide the RECIPIENT with written notice of termination pursuant to this section.

2. Programming.

- a. The RECIPIENT shall be responsible for including the project in the appropriate Regional Planning Affiliation (RPA) or Metropolitan Planning Organization (MPO) Transportation Improvement Program (TIP). The RECIPIENT shall also ensure that the appropriate RPA or MPO, through their TIP submittal to the DEPARTMENT, includes the project in the Statewide Transportation Improvement Program (STIP). If the project is not included in the appropriate fiscal year of the STIP, Federal funds cannot be authorized.
- b. Upon receipt of Federal Highway Administration (FHWA) authorization a Federal Award Identification Number (FAIN) will be assigned to this project by the FHWA based on a methodology that incorporates identifying information about the federal award such as the federal funding program code and the federal project number. This FAIN will be used to identify this project and award on the federal government's listing of financial assistance awards consistent with the Federal Funding Accountability and Transparency Act of 2006 (FFATA) at usaspending.gov.
- c. A period of performance for this federal funding award will be established at the time of FHWA authorization. The start date of the period of performance will be the FHWA authorization date. The project end date (PED) will be determined according to the methodology in L.M. 1.200, Federal Funds Management. Costs incurred before the start date or after the PED of the period of performance will not be eligible for reimbursement.

3. Design and Consultant Services

a. The RECIPIENT shall be responsible for the design of the project, including all necessary plans, specifications, and estimates (PS&E). The project shall be designed in accordance with the design guidelines provided or referenced by the DEPARTMENT in the Guide and applicable I.M.s.

4. Environmental Requirements and other Agreements or Permits.

- a. The RECIPIENT shall take the appropriate actions and prepare the necessary documents to fulfill the FHWA requirements for project environmental studies including historical/cultural reviews and location approval. The RECIPIENT shall complete any mitigation agreed upon in the FHWA approval document. These procedures are set forth in L.M. 3.020, Concept Statement Instructions; 4.020, NEPA Process; 4.110 Threatened and Endangered Species; and 4.120, Cultural Resource Regulations.
- b. If farmland is to be acquired, whether for use as project right-of-way or permanent easement, the RECIPIENT shall follow the procedures in I.M. <u>4.170</u>, Farmland Protection Policy Act.

- c. The RECIPIENT shall obtain project permits and approvals, when necessary, from the Iowa DEPARTMENT of Cultural Affairs (State Historical Society of Iowa; State Historic Preservation Officer), Iowa Department of Natural Resources, U.S. Coast Guard, U.S. Army Corps of Engineers, the DEPARTMENT, or other agencies as required. The RECIPIENT shall follow the procedures in I.M. <u>4.130</u>, 404 Permit Process; <u>4.140</u>, Storm Water Permits; <u>4.150</u> Iowa DNR Floodplain Permits and Regulations; <u>4.190</u>, Highway Improvements in the Vicinity of Airports or Heliports; and <u>4.160</u>, Asbestos Inspection, Removal, and Notification Requirements.
- d. In all contracts entered into by the RECIPIENT, and all subcontracts, in connection with this project that exceed \$100,000, the RECIPIENT shall comply with the requirements of Section 114 of the Clean Air Act and Section 308 of the Federal Water Pollution Control Act, and all their regulations and guidelines. In such contracts, the RECIPIENT shall stipulate that any facility to be utilized in performance of or to benefit from this agreement is not listed on the Environmental Protection Agency (EPA) List of Violating Facilities or is under consideration to be listed.

5. Right-of-Way, Railroads and Utilities.

- a. The RECIPIENT shall acquire the project right-of-way, whether by lease, easement, or fee title, and shall provide relocation assistance benefits and payments in accordance with the procedures set forth in Li.M.3.600, Right-of-Way Acquisition, and the DEPARTMENT's Right of Way Bureau Local Public Agency Manual. The RECIPIENT shall contact the DEPARTMENT for assistance, as necessary, to ensure compliance with the required procedures, even though no Federal funds are used for right-of-way activities. If Federal-aid will not be used in the cost of acquiring right-of-way, acquisition activities may begin prior to FHWA Environmental Concurrence. However, such acquisitions cannot affect the National Environmental Policy Act (NEPA) decision making process.
- b. If a railroad crossing or railroad tracks are within or adjacent to the project limits, the RECIPIENT shall obtain agreements, easements, or permits as needed from the railroad. The RECIPIENT shall follow the procedures in L.M. 3.670, Work on Railroad Right-of-Way and L.M. 3.680, Federal-aid Projects Involving Railroads.
- c. The RECIPIENT shall comply with the Policy for Accommodating Utilities on City and County Federal-aid Highway Right of Way for projects on non-primary Federal-aid highways. For projects connecting to or involving some work inside the right-of-way for a primary highway, the RECIPIENT shall follow the DEPARTMENT's Policy for Accommodating Utilities on Primary Road System. The RECIPIENT should also use the procedures outlined in <u>I.M. 3.640</u>, Utility Accommodation and Coordination, as a guide to coordinating with utilities.

6. Contract Procurement.

The following provisions apply only to projects involving physical construction or improvements to transportation facilities:

- a. The project plans, specifications, and cost estimate (PS&E) shall be prepared and certified by a professional engineer, architect, or landscape architect, as applicable, licensed in the State of Iowa.
- b. For projects let through the DEPARTMENT, the RECIPIENT shall be responsible for the following:
 - i. Prepare and submit the PS&E and other contract documents to the DEPARTMENT for review and approval in accordance with <u>I.M. 3.700</u>, Check and Final Plans and <u>I.M. 3.500</u>, Bridge or Culvert Plans, as applicable.
 - ii. The contract documents shall use the DEPARTMENT's Standard Specifications for Highway and Bridge Construction. Prior to their use in the PS&E, specifications developed by the RECIPIENT for individual construction items shall be approved by the DEPARTMENT.
 - iii. Follow the procedures in L.M. 5.030, lowa DOT Letting Process, to analyze the bids received, make a decision to either award a contract to the lowest responsive bidder or reject all bids, and if a contract is awarded, and execute the contract documents in Doc Express.

- c. For projects that are let locally by the RECIPIENT, the RECIPIENT shall follow the procedures in <u>I.M.</u> <u>5.120</u>, Local Letting Process Federal-aid.
- d. The RECIPIENT shall forward a completed Project Development Certification (<u>Form 730002</u>) to the DEPARTMENT in accordance with <u>I.M. 3.710</u>, Project Development Certification Instructions. The project shall not receive FHWA Authorization for construction or be advertised for bids until after the DEPARTMENT has reviewed and approved the Project Development Certification.
- e. If the RECIPIENT is a city, the RECIPIENT shall comply with the public hearing requirements of the Iowa Code section 26.12.
- f. The RECIPIENT shall not provide the contractor with notice to proceed until after receiving notice in Doc Express that the Iowa DOT has concurred in the contract award.

7. Construction.

- a. A full-time employee of the RECIPIENT shall serve as the person in responsible charge of the construction project. For cities that do not have any full-time employees, the mayor or city clerk will serve as the person in responsible charge, with assistance from the DEPARTMENT.
- b. Traffic control devices, signing, or pavement markings installed within the limits of this project shall conform to the "Manual on Uniform Traffic Control Devices for Streets and Highways" per 761 IAC Chapter 130. The safety of the general public shall be assured through the use of proper protective measures and devices such as fences, barricades, signs, flood lighting, and warning lights as necessary.
- c. For projects let through the DEPARTMENT, the project shall be constructed under the DEPARTMENT's Standard Specifications for Highway and Bridge Construction and the RECIPIENT shall comply with the procedures and responsibilities for materials testing according to the DEPARTMENT's Materials I.M.s. Available on-line at: http://www.iowadot.gov/erl/current/IM/navigation/nav.htm.
- d. For projects let locally, the RECIPIENT shall provide materials testing and certifications as required by the approved specifications.
- e. If the DEPARTMENT provides any materials testing services to the RECIPIENT, the DEPARTMENT will bill the RECIPIENT for such testing services according to its normal policy as per <u>Materials I.M. 103</u>, Inspection Services Provided to Counties, Cities, and Other State Agencies.
- f. The RECIPIENT shall follow the procedures in <u>I.M. 6.000</u>, Construction Inspection, and the DEPARTMENT's Construction Manual, as applicable, for conducting construction inspection activities.

8. Reimbursements.

- a. After costs have been incurred, the RECIPIENT shall submit to the DEPARTMENT periodic itemized claims for reimbursement for eligible project costs. Requests for reimbursement shall be made at least once every six months, but not more than bi-weekly.
- b. To ensure proper accounting of costs, reimbursement requests for costs incurred prior to June 30 shall be submitted to the DEPARTMENT by August 1.
- c. Reimbursement claims shall include a certification that all eligible project costs, for which reimbursement is requested, have been reviewed by an official or governing board of the RECIPIENT, are reasonable and proper, have been paid in full, and were completed in substantial compliance with the terms of this agreement.
- d. Reimbursement claims shall be submitted on forms identified by the Department along with all required supporting documentation. The DEPARTMENT will reimburse the RECIPIENT for properly documented and certified claims for eligible project costs. The DEPARTMENT may withhold up to 5% of the Federal share of construction costs or 5% of the total Federal funds available for the project, whichever is less. Reimbursement will be made either by State warrant or by crediting other accounts from which payment was initially made. If, upon final audit or review, the DEPARTMENT determines the RECIPIENT has been overpaid, the RECIPIENT shall reimburse the overpaid amount to the DEPARTMENT. After the final audit

or review is complete and after the RECIPIENT has provided all required paperwork, the DEPARTMENT will release the Federal funds withheld.

- e. The total funds collected by the RECIPIENT for this project shall not exceed the total project costs. The total funds collected shall include any Federal or State funds received, any special assessments made by the RECIPIENT (exclusive of any associated interest or penalties) pursuant to lowa Code Chapter 384 (cities) or Chapter 311 (counties), proceeds from the sale of excess right-of-way, and any other revenues generated by the project. The total project costs shall include all costs that can be directly attributed to the project. In the event that the total funds collected by the RECIPIENT do exceed the total project costs, the RECIPIENT shall either:
 - i. In the case of special assessments, refund to the assessed property owners the excess special assessments collected (including interest and penalties associated with the amount of the excess), or
 - ii. Refund to the DEPARTMENT all funds collected in excess of the total project costs (including interest and penalties associated with the amount of the excess) within 60 days of the receipt of any excess funds. In return, the DEPARTMENT will either credit reimbursement billings to the FHWA or credit the appropriate State fund account in the amount of refunds received from the RECIPIENT.

9. Project Close-out.

- a. Within 30 days of completion of construction or other activities authorized by this agreement, the RECIPIENT shall provide written notification to the DEPARTMENT. The RECIPIENT shall follow and request a final audit, in accordance with the procedures in L.M. 6.110, Final Review, Audit, and Close-out Procedures for Federal-aid, Federal-aid Swap, and Farm-to-Market Projects. Failure to comply with the procedures will result in loss of federal funds remaining to be reimbursed and the repayment of funds already reimbursed. The RECIPIENT may be suspended from receiving federal funds on future projects.
- b. For construction projects, the RECIPIENT shall provide a certification by a professional engineer, architect, or landscape architect as applicable, licensed in the State of Iowa, indicating the construction was completed in substantial compliance with the project plans and specifications.
- c. Final reimbursement of Federal funds shall be made only after the DEPARTMENT accepts the project as complete.
- d. The RECIPIENT shall maintain all books, documents, papers, accounting records, reports, and other evidence pertaining to costs incurred for the project. The RECIPIENT shall also make these materials available at all reasonable times for inspection by the DEPARTMENT, FHWA, or any authorized representatives of the Federal Government. Copies of these materials shall be furnished by the RECIPIENT if requested. Such documents shall be retained for at least 3 years from the date of FHWA approval of the final closure document. Upon receipt of FHWA approval of the final closure document, the DEPARTMENT will notify the RECIPIENT of the record retention date.
- e. The RECIPIENT shall maintain, or cause to be maintained, the completed improvement in a manner acceptable to the DEPARTMENT and the FHWA.

John Rasmussen/Engineer

Discussion and/or decision to approve Right of Way (ROW) contract to Meredith Farms Inc for project L-2024(LY12)—73-78.

CONTRACT

THIS AGREEMENT Made and ent	ered into this	of		_, A.D. 2024
By and betweenMeredith Farms	s Inc., C/O Stephe	n O. Meredith		
Address 881 Fort Getty, Jam	nestown, RI 02835	- F - D - H - H - H		
party of the first part, and Board of second part. WITNESSETH:	Supervisors, acting	g for Pottawattamie (Jounty Iowa, p	arty of the
In consideration of \$916.23 receipt agrees to furnish to the second party real estate situated in the County of	a warranty deed.	or an easement for u	party of the first se as a public l	st part hereby highway, to the
In Section 22 Township 77N R	ange 38W			
As shown on plans for Project No.	L-2024(LY12)—7	73-78 Additional I	Rights of Way	as follows:
	See attached lega	al description.		
It is hereby agreed that possession of second part may take immediate pospurposes above set forth, and first panamed, on or before the	session of the pren	nises upon the signi	ng of this contr	ract for the
Party of the second part agrees to puroad purposes and to pay therefore utitle.	rchase the above of pon delivery of wa	lescribed real estate of arranty deed, or ease	or take easeme ment, showing	nt thereto for merchantable
Approximately 0.025 acres Permane	nt Easement at \$1	3,092.00 per acre		\$327.30
Approximately 0.031 acres Tempora Allowance for abstract fee	ny Easement at 30	,546.00 per acre		\$202.93
Approximately 90 feet of fence mate	rial and labor allo	wance at \$2.62 per F	T.	\$150.00 \$236.00
	TOTAL	•		\$916.23
Should the acreage taken for highway agreed unit price. Any and all verbal as finally located require none of the	l agreements are m	nerged in this written	contract. Sho	ould the highway
Party of the first part consents to the damages. (Signed) By	H FARM	15, INC.	l relinquishes a	all claims for
Presidut	Party of the First	Part		
	(Signed)	POTTAWATTAM	IE COUNTY	
	Ву	rty of the Second Par		, Chairman
	Pa	rty of the Second Par	.t	

PARCEL	NO	1A
LAICEL	NO.	

SHEET 1 of 2

DOCUMENT PREPARED BY POTTAWATTAMIE COUNTY ENGINEER'S OFFICE

RIGHT OF WAY ACQUISITION PLAT

MEREDITH FARMS INC. ACQUIRED FROM N1/4 CORNER 22-77-38 AND STA. 52+71.28 SEC. 18MAR. 2024 I hereby certify that this surveying document was prepared and the related survey work was performed by me or under my direct personal supervision and that I am a duly licensed Land Surveyor under the laws of the State of lowa. EXISTING R-0-W LINE CONSIDERATION license renewal date is December Pages or sheets covered by this seal 2 and Sheet 2 ACRES 11702 License number Sheet 1 of DATED 3+00 ACRES S89°40'49"E 12.00 CONTRACT +77.52 33' +77.52 45' SEC. 22-77N-38W BORROW SE1/4 SW1/4 0.025 SOQ 19'11"W N00°19'11"E 90.00 90.00 ESMT R.O.W. N89140'49"W 33.do 12+00 SEC. 22-77-38 PERM. 38W +87.52 45' +87.52 33' 12+77.52 N89°40'49"W NOO'19'11"E 5271.28' RANGE 12.00 BEGINNING SEZ SWZ $\stackrel{\prec}{\mathbb{R}}$ FOUND BRASS MARKER IN HMA PAVEMENT ACQUIRED NO0'19'11"E 1187.52' -515TH STREET and EAST LINE of POINT OF 77N لى 11+00 EXISTING R-0-W LINE 9 FOUND REBAR 9" DEEP TWP 50, PERMANENT EASEMENT ... 11+87.52 LAYTON 1 SCALE: 22 FROM & STA. S1/4 CORNER SEC. 22-77-38 AND CIVIL TWP П 11 STA. 0+00 11 SECTION \triangleleft 4 POTTAWATTAMIE COUNTY PROJECT NUMBER L-2024(LY12)--73-78

Legal Description:

A parcel of land located in part of the SE1/4 SW1/4 of Section 22, Township 77 North, Range 38 West of the 5th Principal Meridian, Pottawattamie County, Iowa, said parcel being more fully described as follows:

Commencing at the South ¼ Corner of said Section 22; thence N00°19′11″E along the East line of said SE1/4 SW1/4 a distance of 1187.52 feet to a point being Station 11+87.52 on the East line of said SE1/4 SW1/4; thence N89°40′49″W a distance of 33.00 feet to a point on the West right-of-way line of 515th Street being Station 11+87.52, 33.00 feet left of the East line of said SE1/4 SW1/4 and the Point of Beginning; thence continuing N89°40′49″W a distance of 12.00 feet to a point being Station 11+87.52, 45.00 feet left of the East line of said SE1/4 SW1/4; thence N00°19′11″E a distance of 90.00 feet to a point being Station 12+77.52, 45.00 feet left of the East line of said SE1/4 SW1/4; thence S89°40′49″E a distance of 12.00 feet to said West right-of-way line and a point being Station 12+77.52, 33.00 feet left of the East line of said SE1/4 SW1/4; thence S00°19′11″W along said West right-of-way line a distance of 90.00 feet to the Point of Beginning. Said parcel contains 0.025 acres, more or less.

Note: The East Line of the SE1/4 SW1/4 of said Section 22 is assumed to bear N00°19′11″E for this description.

PARCEL NO.	1B
------------	----

SHEET 1 of 2

DOCUMENT PREPARED BY POTTAWATTAMIE COUNTY ENGINEER'S OFFICE

RIGHT OF WAY ACQUISITION PLAT

MEREDITH FARMS INC ACQUIRED FROM N1/4 CORNER 22-77-38 AND SEC. STA. 52+71.28 I hereby certify that this surveying document was prepared and the related survey work was performed by me or under my direct personal supervision and that I am a duy licensed Lang Surveyor under the laws of the State of lowa. BRAK EXISTING R-O-W LINE CONSIDERATION My license renewal date is December ACRES ages or sheets covered by this 2 and Sheet 1 of DATED 3+00 ACRES Sheet S89°40'49"E SEC. 22-77N-38W SE1/4 SW1/4 15.00 +77.52 45', CONTRACT +77.52 60' BORROW 0.031 S00'119'11"W 90.do N89°40'49"W 45.000 + 21 - 21 R.O.W. ESMT N00°19'11"E 90.00 22-77-38 TEMP. 38W +87.52 60' N89°40'49"W__/ +87.52 45 SE4 SW4 SEC. 12+77.52 NOO'19'11"E 5271.28' RANGE 15.00 \mathbf{B} BEGINNING FOUND BRASS MARKER IN HMA PAVEMENT ACQUIRED STA. of N00'19'11"E 1187.52' POINT OF 77N -515TH STREET and EAST LINE لى 11 + 00EXISTING R-0-W LINE 0 FOUND REBAR 9" DEEP TWP PERMANENT EASEMENT 50, TEMPORARY EASEMENT || 11+87.52 LAYTON SCALE: 22 EGEND FROM @ STA. \$1/4 CORNER SEC. 22-77-38 AND STA. 0+00 TWP 11 11 11 11 SECTION **2** \triangleleft CIVIL L-2024(LY12)--73-78 POTTAWATTAMIE COUNTY PROJECT NUMBER

John Rasmussen/Engineer

Discussion and/or decision to approve Right of Way (ROW) contract to 6 Down 73-2 Go LLC project L-2024(LY12)—73-78.

CONTRACT

THIS AGREEMENT Made and entered into this of March	, A.D. 2024
By and between 6 Down, 73-2 Go L.L.C. C/O Marvin Katzer	
Address 851 Woodcrest Ave., Brea. CA 92821 party of the first part, and Board of Supervisors, acting for Pottawattamie County Iowa, passecond part. WITNESSETH: In consideration of \$668.57 receipt of which is hereby acknowledged, the party of the first agrees to furnish to the second party a warranty deed, or an easement for use as a public hireal estate situated in the County of Pottawattamie, State of Iowa, to-wit: In Section 22 Township 77N Range 38W As shown on plans for Project No. L-2024(LY12)—73-78 Additional Rights of Way a	part hereby ghway, to the
See attached legal description.	
It is hereby agreed that possession of the premises is the essence of this contract and that p second part may take immediate possession of the premises upon the signing of this contract purposes above set forth, and first party agrees to convey to second party for the consideranamed, on or before the4 thday of 2024.	act for the
Party of the second part agrees to purchase the above described real estate or take easement road purposes and to pay therefore upon delivery of warranty deed, or easement, showing title.	
Approximately 0.017 acres Temporary Easement at \$6,546.00 per acre Allowance for abstract fee Approximately 50 feet of fence material and labor	\$183.29 \$111.28 \$150.00 \$224.00
Should the acreage taken for highway be more or less than shown above, same is to be pai agreed unit price. Any and all verbal agreements are merged in this written contract. Shown as finally located require none of the real estate described, this contract becomes null and verbal of the first part consents to the establishment of the proposed road and relinquishes a damages.	uld the highway void.
Party of the First Part	
(Signed) POTTAWATTAMIE COUNTY	
ByParty of the Second Part	Chairman

PARCEI	NIO	2A	
FAILLE	111()	4/7	

SHEET 1 of 2

DOCUMENT PREPARED BY POTTAWATTAMIE COUNTY ENGINEER'S OFFICE

RIGHT OF WAY ACQUISITION PLAT

6 DOWN 73-2 GO L.L.C. ACQUIRED FROM N1/4 CORNER SEC. 22—77—38 AND STA. 52+71.28 I hereby certify that this surveying document was prepared and the related survey work was performed by me or under miry direct personal supervision and that I am a duly licensed Land Surveyor under the lows of the State of lowa. 2025 CONSIDERATION My license renewal date is December 31, and Sheet 2 of pages or sheets covered by this 11702 Sheet 1 of 2 DATED 3+00 ACRES N00'19'11"E 5271.28' CONTRACT 0.014 N89°40'49"W 12.00 +43.86 33' +43.86 SE4 SEC. 22-77-38 500°19'11|"W 50₁00 ESMT R.O.W. N00°19'11"E 50.00 PERM. 38W +93.86 45' +93.86 33' S89°40'49"E 515TH STREET and WEST LINE of SW 12+43.86 POINT OF BEGINNING 12.00 RANGE NOO'19'11"E 1193.86' B = FOUND BRASS MARKER IN HMA PAVEMENT S89°40'49"E ACQUIRED 33.00 SEC. 22-77N-38W SW1/4 SE1/4 C STA. 77N 11+00 2 EXISTING R-0-W LINE DEEP TWP PERMANENT EASEMENT . 0 11+93.86 LAYTON FOUND REBAR SCALE: EGEND FROM & STA. S1/4 CORNER SEC. 22-77-38 AND STA. 0+00 CIVIL TWP 11 11 SECTION \triangleleft POTTAWATTAMIE COUNTY PROJECT NUMBER L-2024(LY12)--73-78

Legal Description:

A parcel of land located in part of the SW1/4 SE1/4 of Section 22, Township 77 North, Range 38 West of the 5th Principal Meridian, Pottawattamie County, lowa, said parcel being more fully described as follows:

Commencing at the South ¼ Corner of said Section 22; thence N00°19′11″E along the West line of said SW1/4 SE1/4 a distance of 1193.86 feet to a point being Station 11+93.86 on the West line of said SW1/4 SE1/4; thence S89°40′49″E a distance of 33.00 feet to a point on the East right-of-way line of 515th Street being Station 11+93.86, 33.00 feet right of the West line of said SW1/4 SE1/4 and the Point of Beginning; thence continuing S89°40′49″E a distance of 12.00 feet to a point being Station 11+93.86, 45.00 feet right of the West line of said SW1/4 SE1/4; thence N00°19′11″E a distance of 50.00 feet to a point being Station 12+43.86, 45.00 feet right of the West line of said SW1/4 SE1/4; thence N89°40′49″W a distance of 12.00 feet to said right-of-way line and a point being Station 12+43.86, 33.00 feet right of the West line of said SW1/4 SE1/4; thence S00°19′11″W along said East right-of-way line a distance of 50.00 feet to the Point of Beginning. Said parcel contains 0.014 acres, more or less.

Note: The West line of the SW1/4 SE1/4 of said Section 22 is assumed to bear N00°19′11″E for this description.

PARCEL NO. 20	PARCEL	NO.	2B
---------------	--------	-----	----

SHEET 1 of 2

DOCUMENT PREPARED BY POTTAWATTAMIE COUNTY ENGINEER'S OFFICE

RIGHT OF WAY ACQUISITION PLAT

6 DOWN 73-2 GO L.L.C. ACQUIRED FROM №1/4 CORNER SEC. 22-77-38 AND STA. 52+71.28 I hereby certify that this surveying document was prepared and the raided survey work was performed by me or under my direct personal supervision and that I am a duly licensed Land Surveyor under the laws of the State of lowa. ₩ 2025 EXISTING R-0-W LINE CONSIDERATION Sheet 1 of 2 and Sheet 2 of 2. My license renewal date is December 31, Pages or sheets covered by this 11702 DATED 3+00 ACRES NO0'19'11"E 5271.28' CONTRACT BORROW N89°40'49"W 15.00 0.017 +43.86 +43.86 SEC. 22-77-38 S00°19l'11"W |50.00 R.O.W. ESMT N00°19'11"E 50.00 2+00 TEMP. 38W SE¹ S89°40'49"E 15.00 T515TH STREET and WEST LINE of SW1 12+43.86 POINT OF BEGINNING RANGE S89°40'49"E N00'19'11"E 1193.86' \mathbb{R}^{4} 45.00 FOUND BRASS MARKER IN HMA PAVEMENT ACQUIRED € STA. SW1/4 SE1/4 77N 11+000 TWP FOUND REBAR 9" DEEP PERMANENT EASEMENT TEMPORARY EASMENT 11+93.86 LAYTON SCALE: 22 LEGEND FROM & STA. S1/4 CORNER SEC. 22-77-38 AND STA. 0+00 CIVIL TWP 11 11 11 11 SECTION \triangleleft

POTTAWATTAMIE COUNTY PROJECT NUMBER

L-2024(LY12)--73-78

Legal Description:

A parcel of land located in part of the SW1/4 SE1/4 of Section 22, Township 77 North, Range 38 West of the 5th Principal Meridian, Pottawattamie County, Iowa, said parcel being more fully described as follows:

Commencing at the South ¼ Corner of said Section 22; thence N00°19′11″E along the West line of said SW1/4 SE1/4 a distance of 1193.86 feet to a point being Station 11+93.86 on the West line of said SW1/4 SE1/4; thence S89°40′49″E a distance of 45.00 feet to a point on the East right-of-way line of 515th Street being Station 11+93.86, 45.00 feet right of the West line of said SW1/4 SE1/4 and the Point of Beginning; thence continuing S89°40′49″E a distance of 15.00 feet to a point being Station 11+93.86, 60.00 feet right of the West line of said SW1/4 SE1/4; thence N00°19′11″E a distance of 50.00 feet to a point being Station 12+43.86, 60.00 feet right of the West line of said SW1/4 SE1/4; thence N89°40′49″W a distance of 15.00 feet to said right-of-way line and a point being Station 12+43.86, 45.00 feet right of the West line of said SW1/4 SE1/4; thence S00°19′11″W along said East right-of-way line a distance of 50.00 feet to the Point of Beginning. Said parcel contains 0.017 acres, more or less.

Note: The West line of the SW1/4 SE1/4 of said Section 22 is assumed to bear N00°19′11″E for this description.

Legal Description:

A parcel of land located in part of the SE1/4 SW1/4 of Section 22, Township 77 North, Range 38 West of the 5th Principal Meridian, Pottawattamie County, lowa, said parcel being more fully described as follows:

Commencing at the South ¼ Corner of said Section 22; thence N00°19′11″E along the East line of said SE1/4 SW1/4 a distance of 1187.52 feet to a point being Station 11+87.52 on the East line of said SE1/4 SW1/4; thence N89°40′49″W a distance of 45.00 feet to a point on the West right-of-way line of 515th Street being Station 11+87.52, 45.00 feet left of the East line of said SE1/4 SW1/4 and the Point of Beginning; thence continuing N89°40′49″W a distance of 15.00 feet to a point being Station 11+87.52, 60.00 feet left of the East line of said SE1/4 SW1/4; thence N00°19′11″E a distance of 90.00 feet to a point being Station 12+77.52, 60.00 feet left of the East line of said SE1/4 SW1/4; thence S89°40′49″E a distance of 15.00 feet to said West right-of-way line and a point being Station 12+77.52, 45.00 feet left of the East line of said SE1/4 SW1/4; thence S00°19′11″W along said West right-of-way line a distance of 90.00 feet to the Point of Beginning. Said parcel contains 0.031 acres, more or less.

Note: The East Line of the SE1/4 SW1/4 of said Section 22 is assumed to bear N00°19′11″E for this description.

John Rasmussen/Engineer

Discussion and/or decision to approve Right of Way (ROW) contract to Don Parish Trust for project L-2024(NO22)—73-78.

CONTRACT

THIS AGREEMENT Made and entered into this of April	_, A.D. 2024
By and between Don Parish Trust	
Address 28566 Juniper RD, Underwood IA 51576	
party of the first part, and Board of Supervisors, acting for Pottawattamie County Iowa, p second part. WITNESSETH:	arty of the
In consideration of \$876.48 receipt of which is hereby acknowledged, the party of the firs agrees to furnish to the second party a warranty deed, or an easement for use as a public h real estate situated in the County of Pottawattamie, State of Iowa, to-wit:	t part hereby ighway, to the
In Section 26 Township 76N Range 42W	
As shown on plans for Project No. L-2024(NO22)—73-78 Additional Rights of Way	as follows:
See attached legal description.	
It is hereby agreed that possession of the premises is the essence of this contract and that precise second part may take immediate possession of the premises upon the signing of this contract purposes above set forth, and first party agrees to convey to second party for the consideration of the premises upon the signing of this contract and that previously the premises upon the signing of this contract and that previously the premises upon the signing of this contract and that previously the premises upon the signing of this contract and that previously the premises upon the signing of this contract and that previously the premises upon the signing of this contract and that previously the premises upon the signing of this contract and that previously the premises upon the signing of this contract and that previously the premises upon the signing of this contract and that previously the premises upon the signing of this contract and the premises upon the signing of this contract and the premises upon the signing of this contract and the premises upon the signing of this contract and the premises upon the significant and the premises upon the significant and the premises upon the significant and the premises upon the premise upo	act for the
Party of the second part agrees to purchase the above described real estate or take easement road purposes and to pay therefore upon delivery of warranty deed, or easement, showing title.	nt thereto for merchantable
411 0 1	\$726.48 \$150.00
TOTAL	\$876.48
Should the acreage taken for highway be more or less than shown above, same is to be pai agreed unit price. Any and all verbal agreements are merged in this written contract. Sho as finally located require none of the real estate described, this contract becomes null and	uld the highway
Party of the first part consents to the establishment of the proposed road and relinquishes a damages.	all claims for
(Signed) Party of the First Part, acting Trustee	
(Signed)	
Party of the First Part, acting Trustee	
(Signed) POTTAWATTAMIE COUNTY	
By, Party of the Second Part	Chairman
Tarty of the Second Laft	

PARCEL	NO.	1
--------	-----	---

SHEET 1 of 2

DOCUMENT PREPARED BY POTTAWATTAMIE COUNTY ENGINEER'S OFFICE

RIGHT OF WAY ACQUISITION PLAT

ACQUIRED FROM _____DON PARISH TRUST <u>LEGEND</u> JACKSON AVE. STA. 26+01.42 = FOUND REBAR W/ALUMINUM CAP #7717 = FOUND REBAR W/YELLOW CAP #5414 REFERENCED SURVEY PLAT RECORDED 9/8/2004 BOOK 105 PAGE 04692 ROGERS SURVEYING = FOUND 5/8" REBAR DISTURBED W/ NO CAP = NE COR. SECTION 26-76-42N89.24'28"W 829.96' (R) N89'16'43"W 829.96' (S) = PERMANENT EASEMENT (R) = REFERENCED PLAT OF SURVEY CONSIDERATION (s) = SURVEY FOR EASEMENT 100 200 ACRES SCALE: 1"= 100' DATED CONTRACT POINT OF 15' 54"E JACKSON AVE. CENTERLINE~ ESMT 33.00 +26.37 33.00' S50' 44' 06"W PERM. ¬N10° 19' 38"E 52.45' 124.00 +86.43 \2×00 67.00 IN. +56.43 +02.37 33.00' 13 + 26.37N50° 44' 06"E 30.00' RANGE á N82 54 06" 63.86 ACQUIRED NE1/4 NE1/4 NW1/4 NW1/4 76N SEC. 26-76N-42W SEC. 25-76N-42W 0 TWP I hereby certify that this surveying document was prepared and the related survey work was performed by me or under my direct personal supervision and that I am a duly licensed Land Surveyor under the laws of the State of Iowa. NORWAL 12 + 02.37License number ___11702 26 2025 My license renewal date is December 31, STA. Pages or sheets covered by this seal. Sheet 1 of 2 and Sheet 2 of 2 TWP FROM L-2024(N022)--73-78POTTAWATTAMIE COUNTY PROJECT NUMBER

Legal Description:

A parcel of land located in part of the NE1/4 NE1/4 of Section 26, Township 76 North, Range 42 West of the 5th Principal Meridian, Pottawattamie County Iowa, said parcel being more fully described as follows:

Commencing at a intersecting point of the centerline of Jackson Avenue and of the East line of said NE1/4 NE1/4 of Section 26, said point being Station 15+30.30; thence S50°44′06″W along said centerline of Jackson Avenue a distance of 203.93 feet to a point being Station 13+26.37; thence S39°15′54″E a distance of 33.00 feet to a point on the southeasterly right of way line of Jackson Avenue, said point being Station 13+26.37, 33.00 feet southeasterly of the said centerline of Jackson Avenue and Point of Beginning; thence along said right of way line S50°44′06″W a distance of 124.00 feet to a point being Station 12+02.37, 33.00 feet southeasterly of said centerline of Jackson Avenue; thence N82°54′06″E a distance of 63.86 feet to a point being Station 12+56.43, 67.00 feet southeasterly of said centerline of Jackson Avenue; thence N50°44′06″E a distance of 30.00 feet to a point being Station 12+86.43, 67.00 feet southeasterly of said centerline of Jackson Avenue; thence N50°44′06″E a distance of 30.00 feet to a point being Station 12+86.43, 67.00 feet southeasterly of said centerline of Jackson Avenue; thence N10°19′38″E a distance of 52.45 feet to the Point of Beginning. Said parcel contains 0.060 acres, more or less.

Note: The centerline of Jackson Avenue is assumed to bear S50°44′06″W and the East line of Section 26 is assumed to bear S0°03′00″E for this description.

John Rasmussen/Engineer

Discussion and/or decision to approve Right of Way (ROW) contract to Daniel W. & Emily Huneke for project L-2024(NO22)—73-78.

CONTRACT

THIS AGREEMENT Made and entered into this of of April	_, A.D. 2024
By and between Daniel W. & Emily Huneke	
Address 29055 Magnolia RD, Underwood IA 51576	
party of the first part, and Board of Supervisors, acting for Pottawattamie County Iowa, p second part.	arty of the
WITNESSETH:	
In consideration of \$1094.42 receipt of which is hereby acknowledged, the party of the fit agrees to furnish to the second party a warranty deed, or an easement for use as a public be real estate situated in the County of Pottawattamie, State of Iowa, to-wit:	ighway, to the
In Section 26 Township 76N Range 42W	
As shown on plans for Project No. L-2024(NO22)—73-78 Additional Rights of Way	as follows:
See attached legal description.	
It is hereby agreed that possession of the premises is the essence of this contract and that second part may take immediate possession of the premises upon the signing of this contract purposes above set forth, and first party agrees to convey to second party for the considerance, on or before the day of, 2024.	act for the
Party of the second part agrees to purchase the above described real estate or take easeme road purposes and to pay therefore upon delivery of warranty deed, or easement, showing title.	nt thereto for merchantable
Approximately 0.078 acres Permanent Easement at \$12,108.00 per acre Allowance for abstract fee	\$944.42 \$150.00
TOTAL	\$1,094.42
Should the acreage taken for highway be more or less than shown above, same is to be pa agreed unit price. Any and all verbal agreements are merged in this written contract. Sho as finally located require none of the real estate described, this contract becomes null and	ould the highway
Party of the first part consents to the establishment of the proposed road and relinquishes damages.	all claims for
(Signed) Dan Hunch	
Party of the First Part	
(Signed) Party of the First Part (Signed) Party of the First Part	
(Signed) POTTAWATTAMIE COUNTY	
ByParty of the Second Part	, Chairman
rarty of the Second Part	

DADCEL	NIO	2
PARCEL	NO.	4

SHEET 1 of 2

DOCUMENT PREPARED BY POTTAWATTAMIE COUNTY ENGINEER'S OFFICE

RIGHT OF WAY ACQUISITION PLAT

DANIEL W. & EMILY HUNEKE ACQUIRED FROM __ **LEGEND** FOUND PIN CL JACKSON AVE. STA. 26+01.42 = FOUND REBAR W/ALUMINUM CAP #7717 = FOUND REBAR W/YELLOW CAP #5414 = FOUND 5/8" REBAR DISTURBED W/ NO CAP REFERENCED SURVEY PLAT RECORDED 9/8/2004 BOOK 105 PAGE 04692 ROGERS SURVEYING = NE COR. SECTION 26-76-42N89.24'28"W 829.96' (R) N89'16'43"W 829.96' (S) □ = PERMANENT EASEMENT \oplus = RIGHT-OF-WAY PIN FOUND AS NOTED CONSIDERATION (s) = SURVEY FOR EASEMENT (R) = REFERENCED PLAT OF SURVEY NE1/4 NE1/4 SEC. 26-76N-42W DATED ACRES CONTRACT BORROW .078 N39° 15′ 54"W 33.00/ NW1/4 NW1/4 N 78' 17' 73.49 +92.37 SEC. 25-76N-42W 33.00 N50' 44' 06"E 30.00 ESMT R.O.W. 67.00 N26' 18' 08"E POINT OF PERM. 82.21 LINE ,2*00 S50' 44' 06"W 170.00 33.00 12+92.37 BY JACKSON AVE. CENTERLINE ACQUIRED NE1/4 NE1/4 STA. 100 200 76N SEC. 26-76N-42W لى SCALE: 1"= 100 0 I hereby certify that this surveying document was prepared and the related survey work was performed by me or unde my direct personal supervision and that I am a duly licens! Land Surveyor under the laws of the State of lowa. NORWALK 11 + 22.37License number ___11702 26 2025 My license renewal date is December 31. STA. or sheets covered by this seal. TWP Sheet 1 of 2 and Sheet 2 of 2 SECTION L-2024(N022)--73-78POTTAWATTAMIE COUNTY PROJECT NUMBER

Legal Description:

A parcel of land located in part of the NE1/4 NE1/4 of Section 26, Township 76 North, Range 42 West of the 5th Principal Meridian, Pottawattamie County lowa, said parcel being more fully described as follows:

Commencing at a intersecting point of the centerline of Jackson Avenue and of the East line of the NE1/4 NE1/4 of Section 26, said point being Station 15+30.30; thence S50°44′06″W along said centerline of Jackson Avenue a distance of 237.93 feet to a point being Station 12+92.37; thence N39°15′54″W a distance of 33.00 feet to a point on the northwesterly right of way line of Jackson Avenue, said point being Station 12+92.37, 33.00 feet northwesterly of the said centerline of Jackson Avenue and Point of Beginning; thence along said right of way line S50°44′06″W a distance of 170.00 feet to a point being Station 11+22.37, 33.00 feet northwesterly of said centerline of Jackson Avenue; thence N26°18′08″E a distance of 82.21 feet to a point being Station 11+97.22, 67.00 feet northwesterly of said centerline of Jackson Avenue; thence N50°44′06″E a distance of 30.00 feet to a point being Station 12+27.22, 67.00 feet northwesterly of said centerline of Jackson Avenue; thence N78°17′37″E a distance of 73.49 feet to the Point of Beginning. Said parcel contains 0.078 acres, more or less.

Note: The centerline of Jackson Avenue is assumed to bear S50°44′06″W and the East line of Section 26 is assumed to bear S0°03′00″E for this description.

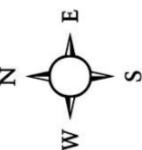
Maria Sieck/Administrator, Public Health

Discussion and/or decision to allow signature authority for DHHS Substance Abuse Grant Application.

Jason Slack/Director, Buildings and Grounds and Garfield Coleman, Risk Manager

Update on recent developments regarding wind damage to the Courthouse roof.











Mitch Kay/Chief Financial Officer

Discussion and/or decision to approve and authorize the Board to sign Resolution No. 35-2024; entitled: Resolution of the Pottawattamie County Board of Supervisors Regarding Wage Increases for Nonunion Employees.

RESOLUTION NO. 35-2024

RESOLUTION OF THE POTTAWATTAMIE COUNTY BOARD OF SUPERVISORS REGARDING WAGE INCREASES FOR NONUNION EMPLOYEES

WHEREAS the Pottawattamie County Board of Supervisors is committed to providing equitable and competitive compensation for all nonunion employees; and

WHEREAS, the Board has reviewed the proposed adjustments in the wage structure as delineated in the new step and grade system found in Appendix A to this resolution; and

WHEREAS the general intent is to adjust compensation structures to maintain the County's competitive edge and fairness by raising the first step of specified grades by \$1.50 and ensuring a 2.5% increment between successive steps, while recognizing that specific adjustments may be necessary for various departments to reflect the diverse nature of work performed; and

WHEREAS for grades 201 through 219, a 3% increase will be implemented with a 2.5% increase between steps, allowing employees to move to the next step in July unless they are on the final step, and it is understood that employees in other grades will generally not advance to the next step next fiscal year but will see a greater increase in their current step's wage;

NOW, THEREFORE, BE IT RESOLVED that the Pottawattamie County Board of Supervisors hereby approves the wage increases for all nonunion employees as per the new step and grade system outlined in Appendix A to this resolution, effective July 1, 2024. To provide fair and competitive compensation for the County's nonunion workforce, with the acknowledgment that some department-specific and grade-specific variations may be implemented to accurately compensate for the type of work performed.

BE IT FURTHER RESOLVED that these wage increases, and any department-specific adjustments are to be implemented effective July 1, 2024, and reflected in the payroll system in accordance with the fiscal policies of Pottawattamie County.

Dated this 16th day of April 2024.

ROLL CALL VOTE

	AYE	NAY	ABSTAIN	ABSENT
Susan Miller, Chairperson	0	0	0	0
Scott Belt	0	0	0	0
Tim Wichman	0	0	0	0
Brian Shea	0	0	0	0
Jeff Jorgensen	0	0	0	0
ATTEST: Melvyn Houser, County Audi	tor			

Exhibit A-Non-Union Wage Scales

STEP 1 19.54831 20.33683 21.24666 21.94853 22.98833 23.91549 24.80799 26.10774 27.91873 29.80771 31.19411 33.26363 34.39092 35.73695 36.98236 38.26916 39.33058 45.35278 55.1		201	202	203	204	205	206	207	208	209	210	211	212	213	214	215	216	217	218	219
STEP 3 20.53795 21.36638 22.32227 23.05967 24.15211 25.12621 26.06389 27.42945 29.33212 31.31673 32.77332 34.9476 36.13196 37.54613 38.85459 40.20653 41.32169 47.64876 57.89 STEP 4 21.05139 21.90054 22.88033 23.63616 24.75592 25.75436 26.71549 28.11518 30.05642 32.09964 33.5926 35.82129 37.03526 38.48478 39.82595 41.2117 42.35473 48.83998 59.34 STEP 5 21.57768 22.44806 23.45234 24.22707 25.37481 26.39822 27.338338 28.81806 30.81706 32.90213 34.43247 36.71682 37.96114 39.4469 40.8216 42.24199 43.4136 50.06938 60.83 STEP 6 22.11712 23.00926 24.03864 24.83274 26.00919 27.05818 28.06796 29.53851 31.58748 33.72469 35.29328 37.63474 38.91017 40.43308 41.84214 43.29804 44.9894 51.3125 62.35 STEP 7 22.67005 23.58449 24.63961 25.45356 26.65941 27.73463 28.76966 30.27698 32.37717 34.5678 36.17561 38.57561 39.88293 41.4439 42.8882 43.8049 45.61141 52.5953 65.914 27.3259 28.428 29.4889 31.0339 33.1866 35.432 37.08 39.54 40.88 42.48 43.9604 45.49 46.7517 53.9102 65. STEP 1 45.0017 44.95381 15.42042 15.95183 16.189098 16.97577 17.48162 18.05564 18.66074 19.244 19.91798 20.50124 21.253 21.97883 22.74355 23.48234 24.28594 25.1025 25.91 STEP 3 15.23424 15.71085 16.20108 16.75939 17.0181267 17.89317 18.862519 18.9819 19.60544 20.90558 20.7368 21.44794 22.0756 22.88715 23.6988 24.49231 25.88791 25.1541 26.37331 27.23 23.7794 23.6988 24.4931 25.28791 26.8013 27.23	STEP 1												33.26363							55.1096
STEP 4 21.05139 21.90054 22.88033 23.66616 24.75592 25.75436 26.71549 28.11518 30.06542 32.09964 33.59265 35.82129 37.03526 38.48478 39.82595 41.2117 42.35473 48.83998 59.34 STEP 5 21.57768 22.44806 23.45234 24.22707 25.37481 26.39822 27.38338 28.81806 30.81706 32.90213 34.43247 36.71682 37.96114 39.4669 40.8216 42.24199 43.4136 50.06098 60.83 STEP 6 22.11712 23.00926 24.03864 24.83274 26.00919 27.05818 28.06796 29.53815 31.58748 33.72469 35.29328 37.63474 38.91017 40.43308 41.84214 43.2804 44.49894 51.3125 62.35 STEP 7 22.67005 23.58449 24.63961 25.43556 26.65941 27.73463 28.76966 30.27698 32.37717 34.5678 36.17561 38.57561 39.88293 41.4439 42.882 44.38049 45.49 46.7517 53.9102 65. STEP 1 14.50017 14.95381 15.42042 15.95183 16.198098 16.97577 17.481263 18.02564 18.66074 19.244 19.91798 20.50124 21.253 21.97883 22.74355 23.48234 24.28594 25.1025 25.91 STEP 2 14.86267 15.32766 15.80593 16.35063 16.6030505 17.40017 17.9182946 18.47628 19.12726 19.7251 20.41593 21.01377 21.78432 22.5283 23.31213 24.0694 24.89309 25.73006 26.56 STEP 3 15.23424 15.71085 16.20108 16.75939 17.181267 17.88157 18.3662519 18.9819 19.60544 20.09558 20.72368 21.44949 22.0776 22.88715 23.6688 24.49231 25.89711 25.89711 26.1533 27.03265 27.916 27.70584 17.87386 27.705869 20.779728 21.46782 21.4777 21.98573 22.6954 23.45933 24.66052 25.90013 26.63013 27.70586 27.9056 27.9056 20.779728 21.46682 22.81716 20.99573 22.4777 21.98573 22.6954 23.45933 24.66052 25.90013 26.63013 27.9056 27.9056 27.9056 20.779728 21.46694 22.81716 22.87570 22.87570 22.87570 22.87570 22.87570 22.87570 22.87570 22.87570 22.87570 22.87570 22.87570 22.87570 22.87570 22.87570 22.87570 22.	STEP 2	20.03702	20.84525	21.77782	22.49724	23.56304	24.51338	25.42819	26.76043	28.6167	30.5529	31.97397	34.09522	35.2507	36.63037	37.90692	39.22588	40.31384	46.4866	56.48734
STEP 5 21.57768 22.44806 23.45234 24.22707 25.37481 26.39822 27.38338 28.81806 30.81706 32.90213 34.43247 36.71682 37.96114 39.4469 40.8216 42.24199 43.4136 50.06098 60.83	STEP 3	20.53795	21.36638	22.32227	23.05967	24.15211	25.12621	26.06389	27.42945	29.33212	31.31673	32.77332	34.9476	36.13196	37.54613	38.85459	40.20653	41.32169	47.64876	57.89953
STEP 6 22.11712 23.00926 24.03864 24.83274 26.00919 27.05818 28.06796 29.53851 31.58748 33.72469 35.29328 37.63474 38.91017 40.43308 41.84214 43.29804 44.49894 51.3125 62.355 516 517 518 516 517 518 516 517 518 516 517 518 516 517 518 516 517 518 516 518 516 518 516 518 516 518 516 518 516 518 516 518 516 518 516 518 516 518	STEP 4	21.05139	21.90054	22.88033	23.63616	24.75592	25.75436	26.71549	28.11518	30.06542	32.09964	33.59265	35.82129	37.03526	38.48478	39.82595	41.2117	42.35473	48.83998	59.34701
STEP 7 22.67005 23.58449 24.63961 25.45356 26.65941 27.73463 28.76966 30.27698 32.37717 34.5678 36.17561 38.87561 39.88293 41.4439 42.8882 44.38049 45.61141 52.59532 63.91 STEP 8 23.2368 24.1741 25.2556 26.0899 27.3259 28.428 29.4889 31.0339 33.1866 35.432 37.08 39.54 40.88 42.48 43.9604 45.49 46.7517 53.9102 65. STEP 1 14.50017 14.95381 15.42042 15.95183 16.198098 16.97577 17.481263 18.02564 18.66074 19.244 19.91798 20.50124 21.253 21.97883 22.74355 23.48234 24.28594 25.1025 25.91 STEP 2 14.86267 15.32766 15.80593 16.35063 16.603505 17.40017 17.9182946 18.47628 19.12726 19.7251 20.41593 21.01377 21.78432 22.5283 23.31213 24.0694 24.89309 25.73006 26.56 STEP 3 15.23424 15.71085 16.20108 16.75939 17.0181267 17.83517 18.3662519 18.93819 19.60544 20.09558 20.72368 21.44949 22.0776 22.88715 23.6688 24.49231 25.28791 26.1533 27.03265 27.91 STEP 4 15.6151 16.10362 16.00611 17.17838 17.4435799 18.28105 18.8254082 19.41164 20.09558 20.72368 21.44949 22.0776 22.88715 23.6688 24.49231 25.28791 26.1533 27.03265 27.91 STEP 5 16.00547 16.50621 17.02126 17.60784 17.895694 18.73808 19.296043 19.89699 20.59797 21.24177 21.98573 22.62594 23.45933 24.26052 25.10462 25.92011 26.80713 27.70846 28.0001 20.90421 21.406074 22.31714 23.09875 23.77516 24.64669 25.4887 26.37554 27.32231 28.66835 29.89898 30.80 20.90421 21.406074 22.31714 23.09875 23.75516 24.64669 25.4887 26.37554 27.32231 28.66835 29.83898 30.80 20.90421 21.406074 22.31714 23.09875 23.46549 24.6713 24.67455 24.86703 27.3233 26.66811 27.47731 28.8655 20.90421 21.406074 22.31714 23.09875 23.75516 24.646696 25.4887 26.35541 27.47731 28.8635 29.83898 30.80 20.8043 20.90421 20.40420	STEP 5	21.57768	22.44806	23.45234	24.22707	25.37481	26.39822	27.38338	28.81806	30.81706	32.90213	34.43247	36.71682	37.96114	39.4469	40.8216	42.24199	43.4136	50.06098	60.83069
STEP 8 23.2368 24.1741 25.2556 26.0899 27.3259 28.428 29.4889 31.0339 33.1866 35.432 37.08 39.54 40.88 42.48 43.9604 45.49 46.7517 53.9102 65.	STEP 6	22.11712	23.00926	24.03864	24.83274	26.00919	27.05818	28.06796	29.53851	31.58748	33.72469	35.29328	37.63474	38.91017	40.43308	41.84214	43.29804	44.49894	51.3125	62.35146
STEP 1 14.50017 14.95381 15.42042 15.95183 16.198098 16.97577 17.481263 18.02564 18.66074 19.244 19.91798 20.50124 21.253 21.97883 22.74355 23.48234 24.28594 25.1025 25.9185	STEP 7	22.67005	23.58449	24.63961	25.45356	26.65941	27.73463	28.76966	30.27698	32.37717	34.5678	36.17561	38.57561	39.88293	41.4439	42.8882	44.38049	45.61141	52.59532	63.91024
STEP 1 14.50017 14.95381 15.42042 15.95183 16.198098 16.97577 17.481263 18.02564 18.66074 19.244 19.91798 20.50124 21.253 21.97883 22.74355 23.48234 24.28594 25.1025 25.91 14.86267 15.32766 15.80593 16.35063 16.6030505 17.40017 17.9182946 18.47628 19.12726 19.7251 20.41593 21.01377 21.78432 22.5283 23.31213 24.0694 24.89309 25.73006 26.56 15.80593 16.20108 16.75939 17.0181267 17.83517 18.3662519 18.93819 19.60544 20.21823 20.92633 21.53912 22.32893 23.09151 23.89494 24.67113 25.51541 26.37331 27.23 16.00547 15.6151 16.10362 16.60611 17.17838 17.4435799 18.28105 18.8254082 19.41164 20.09558 20.72368 21.44949 22.0776 22.88715 23.6688 24.49231 25.28791 26.1533 27.03265 27.91 16.00547 16.50621 17.02126 17.60784 17.8796694 18.73808 19.2960434 19.89693 20.59797 21.24177 21.98573 22.62954 23.45933 24.26052 25.10462 25.92011 26.80713 27.70846 28.60 16.40561 16.91887 17.44679 18.04803 18.3266611 19.20653 19.7784445 20.39435 21.11292 21.77282 22.53537 23.19527 24.04582 24.86703 25.73223 26.56811 27.47731 28.40117 29.32 17.23615 17.34184 17.88296 18.49923 18.7848276 19.056669 20.2729056 20.9041 21.64074 22.31714 23.09875 23.77516 24.64696 25.4887 26.37554 27.23231 28.16424 29.1112 30.05 17.23615 17.77539 18.33003 18.96172 19.2544483 20.17886 20.778928 21.42682 22.18176 22.87507 23.67622 24.36954 25.26314 26.12592 27.03493 27.91312 28.86835 29.83898 30.80 18.50 18.10873 18.67526 19.25799 19.92165 20.2292048 21.20041 21.831702 22.57155 23.30471 24.03312 24.87483 25.60324 26.54208 27.44855 28.40357 29.32622 30.32981 31.34958 32.36 18.00 18.00 18.10873 18.65614 19.14215 19.73944 20.41969 20.7349349 21.73042 22.3774946 23.07434 23.88733 24.63394 25.49679 26.24332 27.20563 28.13476 29.11366 30.05938 31.08806 32.3332 33.17 19.20548 19.00	STEP 8	23.2368	24.1741	25.2556	26.0899	27.3259	28.428	29.4889	31.0339	33.1866	35.432	37.08	39.54	40.88	42.48	43.9604	45.49	46.7517	53.9102	65.508
STEP 1 14.50017 14.95381 15.42042 15.95183 16.198098 16.97577 17.481263 18.02564 18.66074 19.244 19.91798 20.50124 21.253 21.97883 22.74355 23.48234 24.28594 25.1025 25.91 14.86267 15.32766 15.80593 16.35063 16.6030505 17.40017 17.9182946 18.47628 19.12726 19.7251 20.41593 21.01377 21.78432 22.5283 23.31213 24.0694 24.89309 25.73006 26.56 STEP 3 15.23424 15.71085 16.20108 16.75939 17.0181267 17.83517 18.3662519 18.93819 19.60544 20.21823 20.92633 21.53912 22.32893 23.09151 23.89494 24.67113 25.51541 26.37331 27.23 STEP 4 15.6151 16.10362 16.60611 17.17838 17.4435799 18.28105 18.8254082 19.41164 20.09558 20.72368 21.44949 22.0776 22.88715 23.6688 24.49231 25.28791 26.1533 27.03265 27.91 STEP 5 16.00547 16.50621 17.02126 17.60784 17.8796694 18.73808 19.2960434 19.89693 20.59797 21.24177 21.98573 22.62954 23.45933 24.26052 25.10462 25.92011 26.80713 27.70846 28.60 STEP 6 16.40561 16.91887 17.44679 18.04803 18.3266611 19.20653 19.7784445 20.39435 21.11292 21.77282 22.53537 23.19527 24.04582 24.86703 25.73223 26.56811 27.47731 28.40117 29.32 STEP 7 16.81575 17.77539 18.33003 18.96172 19.2544483 20.17886 20.7790783 21.42682 22.18176 22.87507 23.67622 24.36954 25.26314 26.12592 27.03493 27.91312 28.86835 29.83898 30.80 STEP 9 17.66705 18.21977 18.78829 19.43576 19.7358095 20.68333 21.2992215 21.96249 22.7363 23.44694 24.26813 24.97877 25.289471 26.77907 27.7108 28.66035 29.32889 30.80 STEP 10 18.10873 18.67526 19.25799 19.92165 20.2292048 21.20041 21.831702 22.57155 23.30471 24.03312 24.87483 25.60324 26.54208 27.44855 28.40357 29.32622 30.32981 31.34958 32.36 STEP 11 18.56144 19.14215 19.73944 20.41969 20.7349349 21.73042 22.3774946 23.07434 23.88733 24.63394 25.49679 26.13412 26.89941 27.88578 28.83813 29.8415 30.81086 31.86526 32.93666 34.00 STEP 12 19.02548 19.6207 20.23293 20.93019 21.2533083 22.27369 22.9369319 23.6512 24.48451 25.24979 26.13412 26.89941 27.88578 28.83813 29.8415 30.81086 31.86526 32.93666 34.00 STEP 12 19.02548 19.6207 20.23293 20.93019 21.2533083 22.27369 22.9369319 23.6512																				
STEP 2 14.8626 15.32766 15.80593 16.35063 16.6030505 17.40017 17.9182946 18.47628 19.12726 19.7251 20.41593 21.01377 21.78432 22.5283 23.31213 24.0694 24.89309 25.73006 26.56 STEP 3 15.23424 15.71085 16.20108 16.75939 17.0181267 17.83517 18.3662519 18.93819 19.60544 20.21823 20.92633 21.53912 22.32893 23.09151 23.8949 24.67113 25.51541 26.37331 27.23 STEP 4 15.6151 16.10362 16.60611 17.17838 17.4435799 18.28105 18.8254082 19.41164 20.09558 20.72368 21.44949 22.0776 22.88715 23.6688 24.49231 25.28791 26.1533 27.03265 27.91 STEP 5 16.00547 16.50621 17.02126 17.60784 17.8796694 18.73808 19.2960434 19.89693 20.59797 21.24177 21.98573 22.62954 23.45933 24.26052 25.10462 25.92011 26.80713 27.70846 28.60 STEP 6 16.40561 16.91887 17.44679 18.04803 18.3266611 19.20653 19.7784445 20.39435 21.11292 21.77282 22.53537 23.19527 24.04582 24.86703 25.73223 26.56811 27.47731 28.40117 29.32 STEP 7 16.81575 17.34184 17.88296 18.49923 18.7848276 19.68669 20.2729056 20.90421 21.64074 22.31714 23.09875 23.77516 24.64696 25.4887 26.37554 27.23231 28.16424 29.1112 30.05 STEP 8 17.23615 17.77539 18.33003 18.96172 19.2544483 20.17886 20.7797283 21.42682 22.18176 22.87507 23.67622 24.36954 25.26314 26.12592 27.03493 27.91312 28.86835 29.83898 30.80 STEP 9 17.66705 18.21977 18.78829 19.43576 19.7358095 20.68333 21.2992215 21.96249 22.7363 23.44694 24.26813 24.97877 25.89471 26.77907 27.7108 28.61095 29.59006 30.58496 31.57 STEP 10 18.10873 18.67526 19.25799 19.92165 20.2292048 21.20041 21.831702 22.51155 23.30471 24.03312 24.87483 25.60324 26.54208 27.44855 28.40357 29.32622 30.32981 31.34958 32.36 STEP 11 18.56144 19.14215 19.73944 20.41969 20.7349349 21.73042 22.3774946 23.07434 23.88733 24.63394 25.4967 26.24332 27.20563 28.13476 29.11366 30.05938 31.08806 32.13332 33.17 STEP 12 19.02548 19.6207 20.23293 20.93019 21.2533083 22.27369 22.9369319 23.6512 24.48451 25.24979 26.13412 26.89941 27.88578 28.88313 29.8415 30.81086 31.86526 32.93666 34.00 STEP 3 18.67526 19.25799 19.92165 20.2292048 21.20041 21.831702 22.377		_																		
STEP 3 15.23424 15.71085 16.20108 16.75939 17.0181267 17.83517 18.3662519 18.93819 19.60544 20.21823 20.92633 21.53912 22.32893 23.09151 23.89494 24.67113 25.51541 26.37331 27.2351 STEP 4 15.6151 16.10362 16.60611 17.17838 17.4435799 18.28105 18.8254082 19.41164 20.09558 20.72368 21.44949 22.0776 22.88715 23.6688 24.49231 25.28791 26.1533 27.03265 27.91 STEP 5 16.00547 16.50621 17.02126 17.60784 17.8796694 18.73808 19.2960434 19.89693 20.59797 21.24177 21.98573 22.62954 23.45933 24.26052 25.10462 25.92011 26.80713 27.70846 28.60 STEP 6 16.40561 16.91887 17.44679 18.04803 18.23826611 19.20653 19.7784445 20.39435 21.11292 21.77282 23.57516 24.64696 25.4887 26.37524 27.2331	_										_									25.91906
STEP 4 15.6151 16.10362 16.60611 17.17838 17.4435799 18.28105 18.8254082 19.41164 20.09558 20.72368 21.44949 22.0776 22.88715 23.6688 24.49231 25.28791 26.1533 27.03265 27.91 STEP 5 16.00547 16.50621 17.02126 17.60784 17.8796694 18.73808 19.2960434 19.89693 20.59797 21.24177 21.98573 22.62954 23.45933 24.26052 25.10462 25.92011 26.80713 27.70846 28.60 STEP 6 16.40561 16.91887 17.44679 18.04803 18.3266611 19.206533 19.7784445 20.39435 21.11292 21.77282 22.53537 23.19527 24.04582 24.86703 25.73223 26.56811 27.47731 28.40117 29.32 STEP 7 16.81575 17.34184 17.88296 18.49923 18.7848276 19.68669 20.2729056 20.90421 21.64074 22.31714 23.09875 23.77516 24.64696 25.4887 26.37554	_																			
STEP 5 16.00547 16.50621 17.02126 17.60784 17.8796694 18.73808 19.2960434 19.89693 20.59797 21.24177 21.98573 22.62954 23.45933 24.26052 25.10462 25.92011 26.80713 27.70846 28.60 STEP 6 16.40561 16.91887 17.44679 18.04803 18.3266611 19.20653 19.7784445 20.39435 21.11292 21.77282 22.53537 23.19527 24.04582 24.86703 25.73223 26.56811 27.47731 28.40117 29.32 STEP 7 16.81575 17.34184 17.88296 18.49923 18.7848276 19.68669 20.2729056 20.90421 21.64074 22.31714 23.09875 23.77516 24.64696 25.4887 26.37554 27.23231 28.16424 29.1112 30.05 STEP 8 17.23615 17.77539 18.33003 18.96172 19.2544483 20.17886 20.7797283 21.42682 22.18176 22.87507 23.67622 24.36954 25.26314 26.12592 27.03493 27.91312 28.86835 29.83898 30.80 STEP 9 17.66705 18.21977 18.78829 19.43576 19.7358095 20.68333 21.2992215 21.96249 22.7363 23.44694 24.26813 24.97877 25.89471 26.77907 27.7108 28.61095 29.59006 30.58496 31.57 STEP 10 18.10873 18.67526 19.25799 19.92165 20.2292048 21.20041 21.831702 22.51155 23.30471 24.03312 24.87483 25.60324 26.54208 27.44855 28.40357 29.32622 30.32981 31.34958 32.36 STEP 11 18.56144 19.14215 19.73944 20.41969 20.7349349 21.73042 22.3774946 23.07434 23.88733 24.63394 25.4967 26.24332 27.20563 28.13476 29.11366 30.05938 31.08806 32.13332 33.17 STEP 12 19.02548 19.6207 20.23293 20.93019 21.2533083 22.27369 22.9369319 23.6512 24.48451 25.24979 26.13412 26.89941 27.88578 28.83813 29.8415 30.81086 31.86526 32.93666 34.00 STEP 12 19.02548 19.6207 20.23293 20.93019 21.2533083 22.27369 22.9369319 23.6512 24.48451 25.24979 26.13412 26.89941 27.88578 28.83813 29.8415 30.81086 31.86526 32.93666 34.00 STEP 12 19.02548 19.6207 20.23293 20.93019 21.2533083 22.27369 22.9369319 23.6512 24.48451 25.24979 26.13412 26.89941 27.88578 28.83813 29.8415 30.81086 31.86526 32.93666 34.00 STEP 12 19.02548 19.6207 20.23293 20.93019 21.2533083 22.27369 22.9369319 23.6512 24.48451 25.24979 26.13412 26.89941 27.88578 28.83813 29.8415 30.81086 31.86526 32.93666 34.00 STEP 12 19.02548 19.6207 20.23293 20.93019 21.2533083 22.27369 22.9																				27.23121
STEP 6 16.40561 16.91887 17.44679 18.04803 18.3266611 19.20653 19.7784445 20.39435 21.11292 21.77282 22.53537 23.19527 24.04582 24.86703 25.73223 26.56811 27.47731 28.40117 29.32																				27.91199
STEP 7 16.81575 17.34184 17.88296 18.49923 18.7848276 19.68669 20.2729056 20.90421 21.64074 22.31714 23.09875 23.77516 24.64696 25.4887 26.37554 27.23231 28.16424 29.1112 30.05																				28.60979
STEP 8 17.23615 17.77539 18.33003 18.96172 19.2544483 20.17886 20.7797283 21.42682 22.18176 22.87507 23.67622 24.36954 25.26314 26.12592 27.03493 27.91312 28.86835 29.83898 30.80 STEP 9 17.66705 18.21977 18.78829 19.43576 19.7358095 20.68333 21.2992215 21.96249 22.7363 23.44694 24.26813 24.97877 25.89471 26.77907 27.7108 28.61095 29.59006 30.58496 31.57 STEP 10 18.10873 18.67526 19.25799 19.92165 20.2292048 21.20041 21.831702 22.51155 23.30471 24.03312 24.87483 25.60324 26.54208 27.44855 28.40357 29.32622 30.32981 31.34958 32.36 STEP 11 18.56144 19.14215 19.73944 20.41969 20.7349349 21.73042 22.3774946 23.07434 23.88733 24.63394 25.4967 26.24332 27.20563 28.13476 29.11366 30.05938 31.08806 32.13332 31.77 STEP 12 19																				29.32504
STEP 9 17.66705 18.21977 18.78829 19.43576 19.7358095 20.68333 21.2992215 21.996249 22.7363 23.44694 24.26813 24.97877 25.89471 26.77907 27.7108 28.61095 29.59006 30.58496 31.57 STEP 10 18.10873 18.67526 19.25799 19.92165 20.2292048 21.20041 21.831702 22.51155 23.30471 24.03312 24.87483 25.60324 26.54208 27.44855 28.40357 29.32622 30.32981 31.34958 32.36 STEP 11 18.56144 19.14215 19.73944 20.41969 20.7349349 21.73042 22.3774946 23.07434 23.88733 24.63394 25.4967 26.24332 27.20563 28.13476 29.11366 30.05938 31.08806 32.13322 33.17 STEP 12 19.02548 19.6207 20.23293 20.93019 21.2533083 22.27369 22.9369319 23.6512 24.48451 25.24979 26.13412 26.89941 27.88578 28.3813 29.8415 30.81086 31.86526 32.93666 34.00																				30.05816
STEP 10 18.10873 18.67526 19.25799 19.92165 20.2292048 21.20041 21.831702 22.51155 23.30471 24.03312 24.87483 25.60324 26.54208 27.44855 28.40357 29.32622 30.32981 31.34958 32.36 STEP 11 18.56144 19.14215 19.73944 20.41969 20.7349349 21.73042 22.3774946 23.07434 23.88733 24.63394 25.4967 26.24332 27.20563 28.13476 29.11366 30.05938 31.08806 32.13332 33.17 STEP 12 19.02548 19.6207 20.23293 20.93019 21.2533083 22.27369 22.9369319 23.6512 24.48451 25.24979 26.13412 26.89941 27.88578 28.83813 29.8415 30.81086 31.86526 32.93666 34.00																				
STEP 11 18.56144 19.14215 19.73944 20.41969 20.7349349 21.73042 22.3774946 23.07434 23.88733 24.63394 25.4967 26.24332 27.20563 28.13476 29.11366 30.05938 31.08806 32.13332 33.17 STEP 12 19.02548 19.6207 20.23293 20.93019 21.2533083 22.27369 22.9369319 23.6512 24.48451 25.24979 26.13412 26.89941 27.88578 28.83813 29.8415 30.81086 31.86526 32.93666 34.00 STEP 13 18.56144 19.14215 19.73944 20.41969 20.7349349 21.73042 22.3774946 23.07434 23.88733 24.63394 25.4967 26.24332 27.20563 28.13476 29.11366 30.05938 31.08806 32.13332 33.17 STEP 14 19.02548 19.6207 20.23293 20.93019 21.2533083 22.27369 22.9369319 23.6512 24.48451 25.24979 26.13412 26.89941 27.88578 28.83813 29.8415 30.81086 31.86526 32.93666 34.00 STEP 15 19.02548 19.6207 20.23293 20.93019 21.2533083 22.27369 22.9369319 23.6512 24.48451 25.24979 26.13412 26.89941 27.88578 28.83813 29.8415 30.81086 31.86526 32.93666 34.00 STEP 15 19.02548 19.6207 20.23293 20.93019 21.2533083 22.27369 22.9369319 23.6512 24.48451 25.24979 26.13412 26.89941 27.88578 28.83813 29.8415 30.81086 31.86526 32.93666 34.00 STEP 15 19.02548 19.6207 20.23293 20.93019 21.2533083 22.27369 22.9369319 23.6512 24.48451 25.24979 26.13412 26.89941 27.88578 28.83813 29.8415 30.81086 31.86526 32.93666 34.00 STEP 15 19.02548 19.6207 20.23293 20.93019 21.2533083 22.27369 22.9369319 23.6512 24.48451 25.24979 26.13412 26.89941 27.88578 28.83813 29.8415 30.81086 31.88526 32.93666 34.00 STEP 15 19.02548 19.6207 20.23293 20.93019 21.2533083 22.27369 22.9369319 23.6512 24.48451 25.24979 26.13412 26.89941 27.88578 28.83813 29.8415 30.81086 31.88526 32.93666 34.00 STEP 15 19.02548 19.6207 20.23293 20.93019 21.2533083 22.27369 22.9369319 23.6512 24.48451 25.24979 26.13412 26.89941 27.88578 28.83813 29.8415 30.81086 31.88526 32.93666 34.00 STEP 15 19.02548 19.6207 20.23293 20.93019 21.2533083 22.27369 20.93019 21.2533083 22.27369 20.93019 20.83281 20.83281 20.83281 20.83281 20.83281 20.83281 20.83281 20.83281 20.83281 20.83281 20.83281 20.83281 20.83281 20.83281 20.83281 20.83281 20.8328																				
STEP 12 19.02548 19.6207 20.23293 20.93019 21.2533083 22.27369 22.9369319 23.6512 24.48451 25.24979 26.13412 26.89941 27.88578 28.83813 29.8415 30.81086 31.86526 32.93666 34.00																				
																				33.17859
520 521 522 523 524 525 526 527 528 529 530 531 532 533 534 535 536 537	STEP 12	19.02548	19.6207	20.23293	20.93019	21.2533083	22.27369	22.9369319	23.6512	24.48451	25.24979	26.13412	26.89941	27.88578	28.83813	29.8415	30.81086	31.86526	32.93666	34.00805
$\begin{vmatrix} 1 & 320 \end{vmatrix} & 321 \end{vmatrix} & 323 \end{vmatrix} & 323 \end{vmatrix} & 323 \end{vmatrix} & 323 \end{vmatrix} & 327 \end{vmatrix} & 326 \end{vmatrix} & 326 \end{vmatrix} & 326 \end{vmatrix} & 337 \end{vmatrix} & 337 \end{vmatrix} & 337 \end{vmatrix}$		E20	E21	E22	E22	E24	E2E	F26	E27	E20	F20	E20	E21	F22	E22	E24	E2E	F26	F27	538
STEP 1 26.81339 27.70772 28.67981 29.65191 30.727698 31.81645 32.918156 34.07171 35.27711 36.49547 37.81752 39.11365 40.44866 41.83552 43.22238 44.71293 46.25532 47.77179 49.39	CTED 1	_																		49.39195
																				50.62675
																				51.89241
																				53.18972
																				54.51947
																				55.88245
																				57.27952
																				58.7115
	STEP 9	_		34.94357						42.98173					50.97252				58.20528	60.17929
																				61.68377
																				63.22587
	_																			64.80651

539	540
51.07692	52.7878
52.35384	54.1075
53.66268	55.46019
55.00425	56.84669
56.37936	58.26786
57.78884	59.72455
59.23356	61.21767
60.7144	62.74811
62.23226	64.31681
63.78807	65.92473
65.38277	67.57285
67.01734	69.26217
	51.07692 52.35384 53.66268 55.00425 56.37936 57.78884 59.23356 60.7144 62.23226 63.78807 65.38277

Exhibit A-Non-Union Wage Scales

	600	601	602
STEP 1	38.20144	47.65994	59.26574
STEP 2	39.15648	48.85144	60.74739
STEP 3	40.13539	50.07272	62.26607
STEP 4	41.13878	51.32454	63.82272
STEP 5	42.16724	52.60766	65.41829
STEP 6	43.22143	53.92285	67.05375
STEP 7	44.30196	55.27092	68.73009
STEP 8	45.40951	56.65269	70.44835
STEP 9	46.54475	58.06901	
STEP 10	47.70837	59.52073	
STEP 11	48.90108	61.00875	
STEP 12	50.1236	62.53397	

	901	902	903	904	905	906	907	908	913	914	915	916
STEP 1	28.57612	29.62599	30.70178	31.81645	32.944079	34.16244	15.951832	18.02564	21.253	21.97883	19.244	16.97577
STEP 2	29.29053	30.36664	31.46932	32.61186	33.767681	35.0165	16.3506278	18.47628	21.78432	22.5283	19.7251	17.40017
STEP 3	30.02279	31.1258	32.25605	33.42715	34.611873	35.89191	16.7593935	18.93819	22.32893	23.09151	20.21823	17.83517
STEP 4	30.77336	31.90395	33.06245	34.26283	35.4771698	36.78921	17.1783783	19.41164	22.88715	23.6688	20.72368	18.28105
STEP 5	31.54269	32.70155	33.88902	35.1194	36.3640991	37.70894	17.6078378	19.89693	23.45933	24.26052	21.24177	18.73808
STEP 6	32.33126	33.51909	34.73624	35.99739	37.2732015	38.65166	18.0480337	20.39435	24.04582	24.86703	21.77282	19.20653
STEP 7	33.13954	34.35706	35.60465	36.89732	38.2050316	39.61795	18.4992346	20.90421	24.64696	25.4887	22.31714	19.68669
STEP 8	33.96803	35.21599	36.49476	37.81975	39.1601574	40.6084	18.9617154	21.42682	25.26314	26.12592	22.87507	20.17886
STEP 9	34.81723	36.09639	37.40713	38.76525	40.1391613	41.62361	19.4357583	21.96249	25.89471	26.77907	23.44694	20.68333
STEP 10	35.68766	36.9988	38.34231	39.73438	41.1426403	42.6642	19.9216523	22.51155	26.54208	27.44855	24.03312	21.20041
STEP 11	36.57985	37.92377	39.30087	40.72774	42.1712064	43.73081	20.4196936	23.07434	27.20563	28.13476	24.63394	21.73042
STEP 12	37.49435	38.87186	40.28339	41.74593	43.2254865	44.82408	20.9301859	23.6512	27.88578	28.83813	25.24979	22.27369

911 Admin
47.73425
48.927606
50.150796
51.404566

	NURSES	PRN	PT NURSES		
STEP 1	32.47804	37.45775	32.47804		
STEP 2	33.28999		33.289991		
STEP 3	34.12224		34.1222408		
STEP 4	34.9753		34.9752968		
STEP 5	35.84968		35.8496792		
STEP 6	36.74592		36.7459212		
STEP 7	37.66457		37.6645692		
STEP 8	38.60618		38.6061835		
STEP 9	39.57134		39.571338		
STEP 10	40.56062		40.5606215		
STEP 11	41.57464		41.574637		
STEP 12	42.614		42.614003		

Sergeant	48.34232
Lieutenant	53.34232
Captain	54.59232
	55.84232
	57.09232
·	58.34232

Other Business

Lea Voss/Treasurer

Discussion and/or decision on re-hire of Treasurer Clerk II and pay.

Maria Sieck/Administrator, Public Health and Jana Lemrick/Director, Human Resources

Discussion and/or decision to update Animal Control Officer job description and reclassification.





600 South 4th Street, #100 Council Bluffs, IA 51501 Ph: 712-242-1155 PottCounty-ia.gov

TO: Board of Supervisors

FROM: Maria Sieck, Administrator

DATE: April 12, 2024

RE: Animal Control Officer

REQUEST: Approve the updated job description and grade for Animal Control Officer (ACO)

Position.

BACKGROUND: The ACO position has been at a grade 14 since 2017 when the department was moved

into the Public Health Department. During this time, we have struggled to find

personnel that have the level of professionalism that this position requires. We believe

that this is due to the low pay range that the position offers. Public Health has consulted with HR to determine a better grade for the position and altered the job description to include supervision of the on-call personnel. This request does fall with in the current budget, we are not asking for any increase in the budget. The change will also affect the on-call personnel's pay range. On-call positions are paid the same

hourly rate as the officer when they are needed.

RECCOMENDATION:

To approve the job description and move the position to a grade 519 current range is 24.41 to 32.03.

Pottawattamie County, Iowa

Class Description

Title: Animal Control Officer FLSA Status: Exempt

Department: Public Health **Job Code:**

Division: Animal Control **Updated:** 4/12/2024

General Definition of Work

Performs manual work investigating and responding to animal complaints and injuries, examining animal health, transporting and impounding animals, euthanizing domestic and wildlife as needed, disposing of deceased animals, preparing and maintaining records and reports, and related work as apparent or assigned. Work is performed under the limited supervision of the Public Health Administrator. Supervises and lead Animal Control Officers Oncall.

Essential Functions

To perform this job successfully, an individual must be able to perform each essential function satisfactorily. The requirements listed below are representative of the knowledge, skill, and/or ability required. Reasonable accommodations may be made to enable an individual with disabilities to perform the essential functions.

Patrols County and enforces local and state animal laws and ordinances; investigates and responds to animal complaints, injuries and bites; examines animal health; transports and impounds animals; euthanizes domestic and wildlife as needed; disposes deceased animals; administers microchips.

Assists the general public with inquires by phone, email, and in person; directs inquires to appropriate resource as needed.

Documents and maintains reports on complaints and licensing; maintains license program; prepares and sends out annual notices; processes licenses and fees.

Follows up on non-enforceable complaints.

Educates the general public on laws, codes, and regulations regarding animals.

Minimum Qualifications

High school diploma or GED and moderate experience working with unlicensed, stray, and uncontrollable animals, or equivalent combination of education and experience.

Special Qualifications

Possession of Animal Control Certification through National Animal Care & Control Association (NACA) upon hire.

Possession of Blood borne Pathogen Certification upon hire.

Obtain Chemical Capture and Humane Euthanasia Certifications within 1 year of hire.

Obtain Incident Command System (ICS) 100, 200, 700, and Respirator Fit Test within 6 months of hire. Valid driver's license in the State of Iowa.

Job Specifications

Pottawattamie County, Iowa

Class Description

General knowledge of the safe handling of unlicensed, stray, and uncontrollable animals; general knowledge of County grounds and surrounding areas; general knowledge of local, state, and federal laws pertaining to the department; general knowledge of the anatomy and diseases of animals; general knowledge and skill in the use of tools and equipment in the line of work; skill in the operation of standard office and computer equipment; skill in excellent customer service; skill in data collection; ability to repair and maintain assigned tools, equipment, and vehicles; ability to patrol County roads, streets, highways, neighborhoods, businesses, and surrounding areas; ability to report and document violations; ability to safely capture stray and wild animals; ability to maintain reports, records, and documents; ability to handle confidential information according to established procedures; ability to follow oral and written instructions; ability to establish and maintain effective working relationships with co-workers, law enforcement, supervisors, and the general public.

Working Conditions

This work requires the regular exertion of up to 25 pounds of force and occasional exertion of up to 50 pounds of force; work regularly requires standing, walking, sitting, speaking or hearing, using hands to finger, handle or feel, stooping, kneeling, crouching or crawling and reaching with hands and arms, frequently requires pushing or pulling, repetitive motions and lifting and occasionally requires climbing or balancing, tasting or smelling,; work has standard vision requirements; vocal communication is required for expressing or exchanging ideas by means of the spoken word and conveying detailed or important instructions to others accurately, loudly or quickly; hearing is required to receive detailed information through oral communications and/or to make fine distinctions in sound; work requires preparing and analyzing written or computer data, visual inspection involving small defects and/or small parts, assembly or fabrication of parts within arm's length, operating motor vehicles or equipment and observing general surroundings and activities; work regularly requires exposure to outdoor weather conditions and exposure to bloodborne pathogens and may be required to wear specialized personal protective equipment and occasionally requires working near moving mechanical parts, working in high, precarious places, exposure to fumes or airborne particles, exposure to toxic or caustic chemicals, exposure to the risk of electrical shock and exposure to vibration; work is generally in a moderately noisy location (e.g. business office, light traffic).

Jana Lemrick/Director, Human Resources

Discussion and/or decision to approve and authorize Board to sign Pottawattamie County Sheriff's Deputies Association Wage Reopener Agreement, effective July 1, 2024 through June 30, 2025.

WAGE REOPENER AGREEMENT

BETWEEN POTTAWATTAMIE COUNTY, IOWA AND POTTAWATTAMIE COUNTY SHERIFF'S DEPUTIES ASSOCIATOIN

July 1, 2024-June 30, 2025

Article 21, Wages, of the negotiated contract effective July 1, 2023-June 30, 2026, states: The parties agree to reopen the contract and negotiate for wages only for 2024-2025 and 2025-2026.

The following document provides the agreement of wages for 2024-2025.

The parties further agree to reopen the contract and negotiate for wages for 2025-2026.

Article 21 WAGES

Employees shall be compensated in accordance with the Wage Schedule attached hereto, marked Appendix A and incorporated herein by the reference.

Effective July 1, 2024, Deputies who are on the step and grade will receive the step increase on July 1, 2024, according to Appendix A. Deputies that have topped out of the step and grade will receive a 5.0% pay increase, Corporals that have topped out of the step and grade will receive a 4.8% pay increase.

Non-uniformed employees who are on the step and grade will receive the step increase on July 1, 2024 according to Appendix A. Those that have topped out of the step and grade will receive a 5.6% pay increase.

The parties agree to reopen the contract and negotiate for wages only for 2025-2026. The Sheriff has the discretion to create a lateral pay program for certified hires.

Any employee whose pay is in dispute, or the employee's representative, shall have the right to examine the time sheets and other records pertaining to the computation of pay of that employee at reasonable times.

Employees promoted to another job classification having a higher pay grade shall be brought to the entry step of the new pay grade, or to a step on the pay grade which would be equivalent to a one (1) step pay increase.

Field Training Officers (FTO) who trains a trainee for a minimum of 4 hours and up to 8 hours

shall be paid 1 hour of overtime as compensatory time or overtime pay. Anything at 8 hours or more would be paid 2 hours of overtime as compensatory time or overtime pay.

Acting Supervisor Pay: Acting Supervisor's shall be compensated at the rate of fifty cents (\$.50) per hour for time spent performing those job duties. Acting Supervisor's shall be assigned on a rotating basis based on seniority and their willingness to act in that capacity.

Specialty Pay: Sworn employees who are assigned to specialty assignments, specifically and limited to; K9, Crisis Negotiation, Bomb Squad, Emergency Response Team, Traffic Investigation and Investigators, shall receive an additional 1.5% of their regular (non-overtime) earnings per pay period. In order to receive this pay, the employee shall maintain the qualifications for the specialty assignments as directed by the Standard Operating Procedures, and attend and successfully complete all required training. The additional pay will cease when the employee is no longer assigned to the specialty assignment.

Employees are only eligible to receive pay for one specialty assignment.

The staff of these specialty assignments has been set by the Sheriff and/or Chief Deputy.

ARTICLE 34 EFFECTIVE PERIOD

This Agreement shall be effective July 1, 2024, and shall remain in full force and effect through June 30, 2025.

This Agreement shall be automatically renewed from year to year thereafter, unless either party shall notify the other in writing not later than September 15 of each year that it wishes to modify this Agreement.

In the event that such a notice or modification is given, negotiations shall begin no later than the first day of October following such notification.

This Agreement s	hall remain	in full	force a	and effect	while	negotiations	are in progress.

IN WITNESS WHEREOF, the part	ies hereto have caused	this Agreement to	be executed by their
duly authorized representative this _	day of	, 2024.	

POTTAWATTAMIE COUNTY
BOARD OF SUPERVISORS
ByChairman
By Member
By
Member
By
Member
Ву
Member

and the state of t	a contract and contracts of considerant contract characters.	and are a comment of the first of the	LE - APPEN	and water to prove against a	te de la companio de la companio de	16 o		· · · · · · · · · · · · · · · · · · ·				
en a filma i serficionali. Il suo imperio proprio proprio della il servizione di servi		FFECTIVE	JULY 1, 2	U24	and the second second					The second second		
STEP	1	2	3	4	5	6	7	8	9	10	11	Bucket 12
GRADE:						- 198 A					nga kan mala	
1 Office Clerk/Civil	<u>Clerk</u>											
Annual	\$43,243	\$44,324	\$45,432	\$46,568	\$47,732	\$48,925	\$50,148	\$51,402	\$52,687	\$54,004	\$55,355	\$59,061
Pay Period	\$1,656.82	\$1,698.24	\$1,740.69	\$1,784.21	\$1,828.82	\$1,874.54	\$1,921.40	\$1,969.43	\$2,018.67	\$2,069.14	a and the first and the	\$2,262.86
Hour	\$20.71	\$21.23	\$21.76	\$22.30	\$22.86	\$23.43	\$24.02	\$24.62	\$25.23	\$25.86	\$26.51	\$28.29
Overtime	\$31.07	\$31.84	\$32.64	\$33.45	\$34.29	\$35.15	\$36.03	\$36.93	\$37.85	\$38.80	\$39.77	\$42.43
2 Crime Scene/Evid	ence Technician			1						10 1 1 1 1 1 1 1 1 1 1 1 1 1 1 1 1 1 1		
Annual	\$57,309	\$58,742	\$60,210	\$61,716	\$63,259	\$64,840	\$66,461	\$68,123	\$69,826	\$71,571	\$73,361	
Pay Period	\$2,195.75	\$2,250.65	\$2,306.91	\$2,364.58		an experience of comments.	\$2,546.40	\$2,610.06	\$2,675.31	Contract to the second of	\$2,810.75	And the second of the second of
Hour	\$27.45	\$28.13	\$28.84	\$29.56	\$30.30	\$31.05	\$31.83	\$32.63	\$33.44	\$34.28	\$35.13	
Overtime	\$41.17	\$42.20	\$43.25	\$44.34	\$45.44	\$46.58	\$47.74	\$48.94	\$50.16	\$51.42	\$52.70	The state of the state of the state of
3 Court Security De	puty, Civil Depu	ty, Road De	puty	2			***************************************					
STEP	. 1	2	3	4	5	6	7	8	Bucket		e an e lleve comme comme	
Annual	\$65,772	\$68,482	\$71,303	\$74,241	\$77,300	\$80,484	\$83,800	\$87,253	\$90,499			
Pay Period	\$2,520.00	\$2,623.82	\$2,731.93	\$2,844.48	\$2,961.67	\$3,083.69	\$3,210.74	\$3,343.03	\$3,467.39			
Hour	\$31.50	\$32.80	\$34.15	\$35.56	\$37.02	\$38.55	\$40.13	\$41.79	\$43.34			
Overtime	\$47.25	\$49.20	\$51.22	\$53.33	\$55.53	\$57.82	\$60.20	\$62.68	\$65.01			
4 Corporal	terre accidente de la companya de l Transportación de la companya de la	N. 1000 J. 1000 Mario P. 100 J. 100			en e							
STEP	1	2	3	4	5	6	7	8	Bucket	· · · · · · · · · · · · · · · · · · ·		
Annual	\$67,860	\$70,570	\$73,391	\$76,329	\$79,388	\$82,572	\$85,888	\$89,341	\$92,587			
Pay Period	\$2,600.00	\$2,703.82	\$2,811.93	\$2,924.48		erre - Francisco e como de la	\$3,290.74	\$3,423.03	\$3,547.39			1
Hour	\$32.50	\$33.80	\$35.15	\$36.56	\$38.02	\$39.55	\$41.13	\$42.79	\$44.34			
Overtime	\$48.75	\$50.70	\$52.72	\$54.83	\$57.03	\$59.32	\$61.70	\$64.18	\$66.51	the facility of the same of the	** * 1 MANUAL ** 1.1 * 1.401.1*	
Calculations:	STATE AND SECURE OF A SECURITION OF THE SECURITION OF	7/1/18 hourly	a transfer of the second of the second of	ryanta wasan a sa sa sa								
	Pay Period =			İ.,								
	Annual = Ho	urly rate x 2088	8 hours									

Committee Appointments

Update from Board members on Committee meetings from the past week.

Received/Filed

POTTAWATTAMIE COUNTY OUT-OF-STATE TRAVEL NOTIFICATION FORM

This form is used to notify the Board of Supervisors of out-of-state travel and to provide an estimate of travel expenses. It must be submitted to the Board of Supervisor's office no later than one (1) week prior to the out-of-state travel.

TRAVEL INFORMATION

Name of Employee Tra	– _{oveling:} KAVA	, Anthor	ny		
Department: Sheriff					
					*
Destination: Clevelar	nd, OH				
Date of Travel: FROM	1: 2024-05-0)7	_{TO:} 2024	-05-09	
Name of Elected Offici	al/Departmer	nt Head A	uthorizing Travel:	Sheriff	Andrew BROWN
PURPOSE OF TRIP					
1. Conference Travel Giving a presentati Serving as panel m Serving as an Office Continuing Educati Other please expla Conference Name (Ple	on ember, chair e or Board Me on in		State Pu subpoe court, U USDC- (US DOJ	rpose: <u>K</u> naed to JS v. EL NDOH	ce Travel AVA has been testify in federal OSHWAY Case # 5:23CR307 ravel and per diem.)
Expense					Cost Estimate
Transportation	Mileage		Airfare	\overline{V}	\$ 0.00
Lodging					\$ 0.00
Meals: Breakfast	Included	✓	Not Included	П	\$ 0.00
Lunch	Included	<u> </u>	Not Included	П	\$ 0.00
Dinner	Included	√	Not Included	П	\$ 0.00
Conf./Seminar Fee					\$ 0.00
Other:					\$ 0.00
Total Estimated Cost		\$ 0.00			

Meals may be included in conference fees or provided by the hotel. Indicate whether meal is included or not. If meal is not included, please refer to the U.S. General Services Administration website for allowable meal per diem at www.gsa.gov Select travel, select a state, select calculate per diem allowances for a trip, select your travel dates, select destination county, select breakdown, the total M&IE rate is listed (middle row), scroll up to the top of the page and select M&IE for breakdown by meal (breakfast, lunch, dinner), find the corresponding number on the far left for your total and the breakdown is provided.

TDAVEL INCODRAATION

Appendix A POTTAWATTAMIE COUNTY OUT-OF-STATE TRAVEL NOTIFICATION FORM

This form is used to notify the Board of Supervisors of out-of-state travel and to provide an estimate of travel expenses. It must be submitted to the Board of Supervisor's office no later than one (1) week prior to the out-of-state travel. Completed form must accompany any claims sent for payment or reimbursement.

TITAVEE (IN ORIVIATION	
Name of Employee Traveling: Torie Brummett & He	ather Townsend
Department: Pottawattamie County Sheriff's Office	- Division of Communications
Destination: Inver Grove Heights, MN	
Date of Travel: FROM: August 18, 2024	TO: August 23, 2024
Name of Elected Official/Department Head Autho	rizing Travel: Captain Sam Arkfeld
PURPOSE OF TRIP	
1. Conference Travel	2 Non-Conference Travel
Giving a presentation	State Purpose: FBI LEEDA SLI Course
Serving as panel member, chair	***************************************
Serving as an Office or Board Member	
Continuing Education	
Other please explain	

Expense **Cost Estimate** Transportation Mileage Airfare χİ \$166.67 Lodging \$1,189.04 (\$107/night/person) Meals: Breakfast Included Not Included x \$0 Not Included Lunch Included \$150 (5 @ \$15/person) Dinner Included Not Included \$312 (6 @ \$26/person) Conf./Seminar Fee \$1590 (\$795/person) Other: \$3407.71 **Total Estimated Cost**

Conference Name (Please give complete name) FBI LEEDA Supervisory Leadership Institute

Meals may be included in conference fees or provided by the hotel. Indicate whether meal is included or not. If meal is not included, please refer to the U.S. General Services Administration website for allowable meal per diemat www.gsa.gov Select travel, select a state, select calculate per diem allowances for a trip, select your travel dates, select destination county, select breakdown, the total M&IE rate is listed (middle row), scroll up to the top of the page and select M&IE for breakdown by meal (breakfast, lunch, dinner), find the corresponding number on the far left for your total and the breakdown is provided.

TRAVEL INCORNATION

Appendix A POTTAWATTAMIE COUNTY OUT-OF-STATE TRAVEL NOTIFICATION FORM

This form is used to notify the Board of Supervisors of out-of-state travel and to provide an estimate of travel expenses. It must be submitted to the Board of Supervisor's office no later than one (1) week prior to the out-of-state travel. Completed form must accompany any claims sent for payment or reimbursement.

TRAVEL INFORMATION	
Name of Employee Traveling: Angle Dobyns, Abby	y Fredrich & Merissa Cox
Department: Pottawattamie County Sheriff's Offic	ce - Division of Communications
Destination: Rochester, MN	
Date of Travel: FROM: July 28, 2024	TO: August 2, 2024
Name of Elected Official/Department Head Auth	norizing Travel: Captain Sam Arkfeld
PURPOSE OF TRIP	
	2 Nov. Conference Travel
1. Conference Travel	2 Non-Conference Travel
Giving a presentation 	State Purpose: FBI LEEDA SLI Course
Serving as panel member, chair	
Serving as an Office or Board Member	
Continuing Education	
Other please explain	

Expense Cost Estimate Airfare Transportation Mileage Х \$155.56 Lodging \$2,296.74 (\$133/night/person) Meals: Breakfast Included Х Not Included Not included Included Lunch \$240 (5 @ \$16/person) Not Included Dinner Included \$522 (6 @ \$29/person) Conf./Seminar Fee \$2385 (\$795/person) Other: \$5599.30 **Total Estimated Cost**

Conference Name (Please give complete name) FBI LEEDA Supervisory Leadership Institute

Meals may be included in conference fees or provided by the hotel. Indicate whether meal is included or not. If meal is not included, please refer to the U.S. General Services Administration website for allowable meal per diemat www.gsa.gov Select travel, select a state, select calculate per diem allowances for a trip, select your travel dates, select destination county, select breakdown, the total M&IE rate is listed (middle row), scroll up to the top of the page and select M&IE for breakdown by meal (breakfast, lunch, dinner), find the corresponding number on the far left for your total and the breakdown is provided.

Public Comments